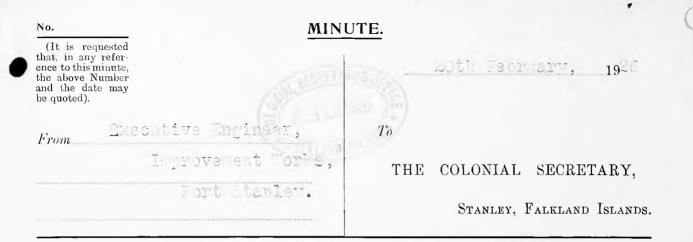
UTI/WAT/1#12 PUBLIC WURKS C.S. (Stanley Improvement 1926. Scheme) 125/26 No. SUBJECT. Executive Engineer. 192.6WATER SUPPLY. Pipe Line Mount William. 20th February. 3 Previous Paper. MINUTES. /-3. Minute from Executive Engineer, of 20th February. 1926. 1. Submitted . 2. I have spoken to the Stor ... Gonne, On the phone. It has no objection whatoeses, to the proposal, and is requesting his agent in Stanley - Mr Stardy - to afford the Covi. all faculties Executive Engineer to the So informed? An 25/1/26 Hes. a letter samed for to me Borna touranj him to furnifrin which he has I good a la prune 2. Zilter can jo after 24: Regenie has lin ifumed : M. hipe Un & already coppending Subsequent Paper. m. 27 3ly 426 Who huadvak

Allutive Engineer S. D.w. So note I helt grobably be advis able for you to communicate with nor standy who is the Ston. G. Gowner's representation in Stanley. B. C.

Alon Cal Sec : hoped and reharmed G. Poleeits F. 1-3-26 Letter to How & Bonner, 2 . March, 1926. 4. Th



The Lipe Line from Yount illian.

Tith reference to the above it will be necessary to toke the 4 diameter line line running from ount Tillion to the Reservoir, Stanley, through the maddock situated to the est of the Reservoir and Forth of the Im rovement Works Repot. as shown on the attached tracing.

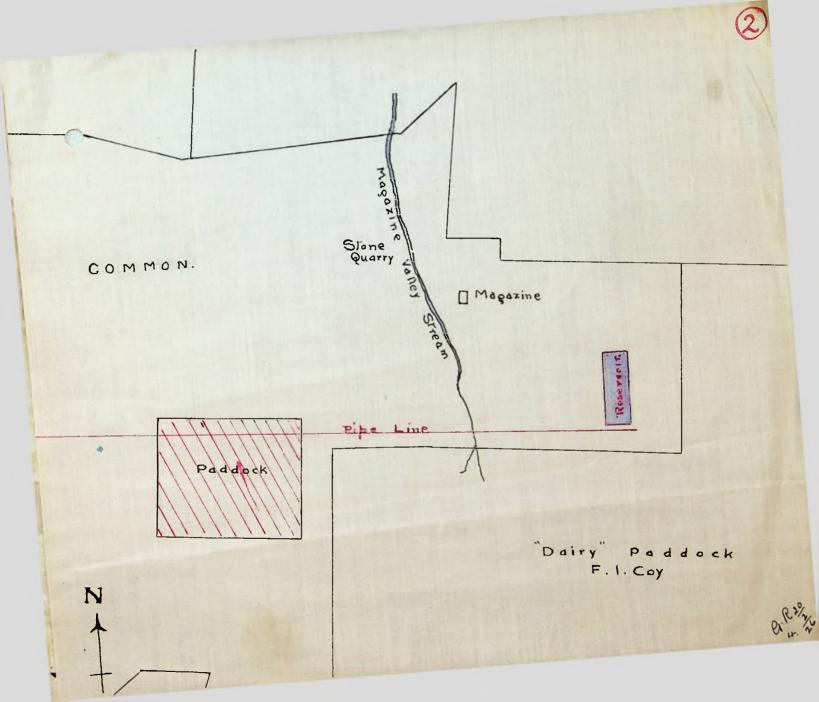
2. It is understood that this land is owned by Fr. Bonner of Jan Carlos, and it is submitted that sanction may be obtained to encroach over this land with the nine line, which will be an rowingtely 2:.co in debth.

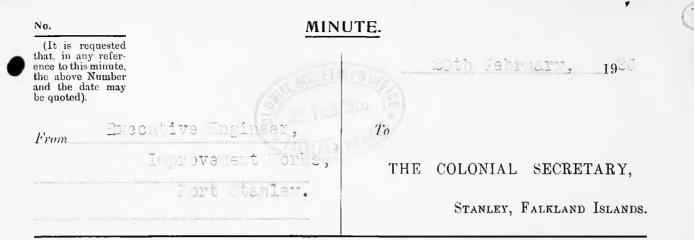
5. The section of the disturbed ground through the saddock will be filled in and the top sod will be realaced after lawing of the pipes.

G. Roberts.

Executive Engineer.

Encl: Tracing (in duplicate).





AT A SURIY - lipe hing from Count Millie .

ith reference to the above it will be necessary to take the 4 diameter fipe line running from ount "ilian to the Leservoir, Stanley, through the addoc situated to the est of the eservoir and orth of the In rovement of a Depot, as shown on the attraced tracin.

2. It is understood that this land is owned by Ir. Honner of Can Callos, and it is submitted that sanction mew be obtained to encroach over this land with the mine line, which will be an rominately 21.60 in depth.

2. The section of the disturbed ground through the paddoct will be filled in and the top sod will be replaced after lawing of the pipes.

G. Roberts.

Discutive Engineer.

Encl: Tracing (in duplicate).

125/26.

2nd March,

26.

Sir,

With reference to my telephonic conversation with you on the 25th of February, on the subject of the water supply pipe line from Mount William passing through your paddock situated to the west of the Reservoir, I am directed by the Governor to thank you for affording the necessary facilities for this work to be undertaken.

2. I would add that every care will be taken to ensure that the ground is disturbed as little as possible, it will be filled in and the top sod replaced as soon as the pipes are laid.

I am,

Sir, Your obedient servent,

Colonial Secretary.

The Honourable George Bonner, San Carlos, South, EAST FALKLAND.