

Department of Agriculture

**Falkland Islands
Farming Statistics**

2010 – 2011

Prepared from information furnished in accordance with the Falkland Island Livestock Ordinance (Section 23).

| EAST FARM NAME | OWNER | EAR MARK | HECTARES | | | FARM POPULATION | DOGS | HORSES | POULTRY |
|--------------------|-------------------------------|-------------------------|----------------|--|---------------|--------------------|------------|------------|--------------|
| | | | TOTAL FARM | PERENNIAL PASTURE sown in last 12 months | ANNUAL FORAGE | | | | |
| Belonga-us Station | N & M Goodwin | Fore Bayonet | 753 | 0 | 0 | 0 | 0 | 0 | 0 |
| Berkley Sound | O Smith | End Clover | 36,000 | 0 | 0 | 4 | 0 | 0 | 6 |
| Blue Beach | H Grierson & S Smith | End Double Swallow | 6,961 | 12 | 36 | 2 | 13 | 0 | 7 |
| Bluff Cove | K Kilmartin | Fore Bayonet & Back Nip | 13,784 | 0 | 0 | 3 | 0 | 9 | 0 |
| Brookfield | T McPhee | End Square | 4,039 | 0 | 0 | 3 | 14 | 10 | 73 |
| Cape Dolphin | Cape Dolphin Ltd | End Square | 4,705 | 30 | 0 | 2 | 0 | 0 | 5 |
| Corriedale | R & M Goodwin | End Square | 3,228 | 0 | 0 | 0 | 0 | 0 | 201 |
| Elephant Beach | B Berntsen | End Fork | 8,400 | 30 | 0 | 2 | 3 | 2 | 0 |
| Estancia | E Heathman | Fore Split | 5,271 | 0 | 0 | 2 | 3 | 0 | 0 |
| Evelyn Station | I Davis | Fore Bayonet | 11,204 | 0 | 0 | 3 | 3 | 0 | 3 |
| Fitzroy | Falkland Islands Landholdings | End Double Swallow | 27,265 | 15 | 32 | 9 | 8 | 0 | 36 |
| Gibraltar Station | RM Pitaluga & Co Ltd | Fore Bayonet | 21,044 | 0 | 0 | 4 | 0 | 8 | 20 |
| Goose Green | Falkland Islands Landholdings | End Double Swallow | 152,807 | 0 | 8 | 43 | 44 | 46 | 199 |
| Greenfield | S & D Henry | Fore Fork | 2,228 | 0 | 0 | 1 | 2 | 4 | 29 |
| Head of the Bay | M & S Jones | End Split | 3,309 | 0 | 0 | 2 | 7 | 2 | 25 |
| Home Farm | T Whitney | Double Forebit | 6,232 | 31 | 20 | 3 | 4 | 9 | 5 |
| Hope Cottage | P & S Phillips | End Split | 21,013 | 20 | 61 | 6 | 6 | 2 | 24 |
| Horseshoe Bay | P & M Goss | End Double Swallow | 5,314 | 0 | 0 | 6 | 6 | 14 | 40 |
| Kingsford Valley | T & S McPhee | Back Bayonet | 7,917 | 80 | 28 | 2 | 2 | 0 | 9 |
| Long Island | N Watson | Fore Square | 8,750 | 0 | 0 | 2 | 5 | 13 | 9 |
| Lorenzo Group | M & J Clarke | End Square | 17,287 | 6 | 0 | 2 | 7 | 0 | 0 |
| Moss Side | M & D Minnell | End Split | 9,542 | 0 | 0 | 2 | 6 | 16 | 20 |
| Mount Kent | D Whitney | Fore Bayonet | 8,530 | 0 | 0 | 2 | 5 | 0 | 146 |
| Murrell | A & L Lowe | End Fork | 10,000 | 0 | 0 | 4 | 5 | 7 | 21 |
| Newans Station | J Newell | Back Bayonet | 2,904 | 0 | 0 | 0 | 0 | 0 | 20 |
| North Arm | Falkland Islands Landholdings | End Double Swallow | 115,338 | 35 | 35 | 24 | 42 | 13 | 206 |
| Port Louis | P & M Gilding | End Fork | 17,578 | 0 | 0 | 10 | 11 | 50 | 38 |
| Port Sussex | R & T Stevens | End Fork | 5,647 | 0 | 0 | 2 | 9 | 8 | 40 |
| Race Point | J & M Jones | End Double Swallow | 21,689 | 48 | 0 | 3 | 5 | 16 | 26 |
| Rincon Grande | Estate H J Pitaluga | End Split | 10,016 | 0 | 0 | 5 | 6 | 50 | 14 |
| Riverside | K Dobbys | Fore Halfpenny | 4,108 | 0 | 0 | 0 | 0 | 0 | 0 |
| Riverview | J Bagley | End Square | 14,164 | 0 | 0 | 4 | 2 | 0 | 23 |
| Rodeo | M & D Triggs | Fore Square | 6,984 | 0 | 0 | 0 | 0 | 5 | 0 |
| Saladero | FIG | Double Forebit | 2,023 | 0 | 18 | 1 | 4 | 2 | 8 |
| Sand Bay | FIMCo | - | 109 | 0 | 0 | 0 | 0 | 0 | 0 |
| Smylies | Cantray Ltd | Fore Bayonet | 11,938 | 0 | 0 | 1 | 10 | 15 | 33 |
| Swan Inlet | Swan Inlet Limited | Fore Split | 273 | 0 | 0 | 1 | 1 | 3 | 7 |
| Wineglass Station | Twigworth Trading Ltd | Double Forebit | 10,500 | 0 | 0 | 0 | 1 | 5 | 0 |
| Wreck Point | G & D Dickson | Back Square | 4,654 | 12 | 0 | 2 | 4 | 11 | 13 |
| TOTALS | | | 623,508 | 320 | 238 | 162 | 238 | 320 | 1,306 |

* Please note that the Lorenzo and Green Pond figures are now combined under Lorenzo Group

| EAST | CATTLE | | | | | | | | Sales & Disposals (excluding culls) | Beef utilised % | PIGS | | | | GOATS | REINDEER |
|--------------------|-----------|-------------|------------|--------------|--------------|------------|-------------|--------------|--|-----------------|------------------------------------|-----------|--------------|------------|-----------|----------|
| | FARM NAME | DAIRY BULLS | DAIRY COWS | DAIRY CALVES | BEEF BULLS | BEEF COWS | BEEF STEERS | BEEF CALVES | | | TOTAL CATTLE ON FARM AT 31.05.2011 | BOARS | SOWS & GILTS | OTHERS | | |
| Belonga-us Station | 0 | 0 | 0 | 0 | 0 | 0 | 0 | 0 | N/A | N/A | 0 | 0 | 0 | 0 | 0 | 0 |
| Berkley Sound | 1 | 22 | 12 | 1 | 19 | 10 | 4 | 69 | 26 | 27.4 | 0 | 0 | 0 | 0 | 0 | 0 |
| Blue Beach | 0 | 0 | 0 | 1 | 79 | 12 | 30 | 122 | 17 | 12.2 | 0 | 0 | 0 | 0 | 0 | 0 |
| Bluff Cove | 0 | 0 | 0 | 2 | 40 | 22 | 18 | 82 | N/A | N/A | 0 | 0 | 0 | 0 | 0 | 0 |
| Brookfield | 2 | 25 | 10 | 0 | 0 | 9 | 0 | 46 | 4 | 8.0 | 3 | 6 | 41 | 50 | 0 | 0 |
| Cape Dolphin | 0 | 0 | 0 | 1 | 30 | 15 | 12 | 58 | 9 | 13.4 | 0 | 0 | 0 | 0 | 0 | 0 |
| Corriedale | 0 | 0 | 0 | 0 | 0 | 0 | 0 | 0 | N/A | N/A | 0 | 0 | 0 | 0 | 0 | 0 |
| Elephant Beach | 0 | 0 | 0 | 0 | 17 | 10 | 0 | 27 | 19 | 41.3 | 0 | 0 | 0 | 0 | 0 | 0 |
| Estancia | 0 | 29 | 5 | 1 | 1 | 33 | 4 | 73 | N/A | N/A | 0 | 0 | 0 | 0 | 0 | 0 |
| Evelyn Station | 0 | 0 | 0 | 0 | 0 | 0 | 0 | 0 | N/A | N/A | 0 | 0 | 0 | 0 | 0 | 0 |
| Fitzroy | 0 | 0 | 0 | 0 | 14 | 5 | 0 | 19 | 14 | 42.4 | 0 | 0 | 0 | 0 | 0 | 0 |
| Gibraltar Station | 0 | 0 | 0 | 0 | 9 | 0 | 0 | 9 | N/A | N/A | 0 | 0 | 0 | 0 | 0 | 0 |
| Goose Green | 0 | 0 | 0 | 8 | 306 | 75 | 40 | 429 | 56 | 11.5 | 0 | 0 | 0 | 0 | 1 | 0 |
| Greenfield | 0 | 0 | 0 | 0 | 8 | 1 | 3 | 12 | 12 | 50.0 | 0 | 0 | 0 | 0 | 0 | 0 |
| Head of the Bay | 0 | 0 | 0 | 0 | 28 | 7 | 6 | 41 | 6 | 12.8 | 0 | 0 | 0 | 0 | 0 | 0 |
| Home Farm | 0 | 0 | 0 | 1 | 23 | 0 | 21 | 45 | 19 | 29.7 | 0 | 0 | 0 | 0 | 0 | 0 |
| Hope Cottage | 0 | 0 | 0 | 0 | 101 | 45 | 22 | 168 | 43 | 20.4 | 0 | 0 | 0 | 0 | 0 | 0 |
| Horseshoe Bay | 2 | 34 | 9 | 0 | 0 | 13 | 0 | 58 | 3 | 4.9 | 0 | 0 | 0 | 0 | 0 | 0 |
| Kingsford Valley | 0 | 0 | 0 | 0 | 0 | 0 | 0 | 0 | N/A | N/A | 0 | 0 | 0 | 0 | 0 | 0 |
| Long Island | 0 | 0 | 0 | 1 | 23 | 6 | 2 | 32 | 4 | 11.1 | 0 | 0 | 0 | 0 | 0 | 0 |
| Lorenzo Group | 0 | 0 | 0 | 3 | 57 | 21 | 24 | 105 | 9 | 7.9 | 1 | 5 | 0 | 6 | 0 | 0 |
| Moss Side | 0 | 0 | 7 | 5 | 82 | 1 | 24 | 119 | 12 | 9.2 | 0 | 0 | 0 | 0 | 0 | 0 |
| Mount Kent | 0 | 0 | 0 | 0 | 0 | 0 | 0 | 0 | N/A | N/A | 0 | 0 | 0 | 0 | 0 | 0 |
| Murrell | 2 | 27 | 5 | 0 | 0 | 12 | 4 | 50 | 2 | 3.8 | 0 | 0 | 0 | 0 | 0 | 0 |
| Newans Station | 0 | 0 | 0 | 0 | 95 | 22 | 0 | 117 | 41 | 25.9 | 0 | 0 | 0 | 0 | 0 | 0 |
| North Arm | 0 | 0 | 0 | 4 | 411 | 93 | 68 | 576 | 67 | 10.4 | 0 | 0 | 0 | 0 | 0 | 0 |
| Port Louis | 0 | 0 | 0 | 1 | 40 | 26 | 15 | 82 | 18 | 18.0 | 0 | 0 | 0 | 0 | 0 | 0 |
| Port Sussex | 0 | 0 | 0 | 1 | 42 | 13 | 12 | 68 | 8 | 10.5 | 0 | 0 | 0 | 0 | 0 | 0 |
| Race Point | 0 | 6 | 1 | 0 | 23 | 4 | 0 | 34 | 3 | 8.1 | 0 | 0 | 0 | 0 | 0 | 0 |
| Rincon Grande | 1 | 5 | 1 | 3 | 60 | 57 | 24 | 151 | 17 | 10.1 | 0 | 0 | 1 | 1 | 0 | 0 |
| Riverside | 0 | 0 | 0 | 0 | 0 | 0 | 0 | 0 | N/A | N/A | 0 | 0 | 0 | 0 | 0 | 0 |
| Riverview | 0 | 0 | 0 | 0 | 2 | 0 | 0 | 2 | N/A | N/A | 1 | 12 | 55 | 68 | 0 | 0 |
| Rodeo | 0 | 0 | 0 | 2 | 25 | 5 | 0 | 32 | N/A | N/A | 0 | 0 | 0 | 0 | 0 | 0 |
| Saladero | 0 | 0 | 0 | 9 | 42 | 1 | 21 | 73 | N/A | N/A | 0 | 0 | 0 | 0 | 0 | 0 |
| Sand Bay | 0 | 0 | 0 | 0 | 0 | 4 | 0 | 4 | N/A | N/A | 0 | 0 | 0 | 0 | 0 | 0 |
| Smylies | 0 | 0 | 0 | 0 | 42 | 10 | 7 | 59 | 10 | 14.5 | 0 | 0 | 0 | 0 | 0 | 0 |
| Swan Inlet | 0 | 4 | 0 | 0 | 4 | 1 | 4 | 13 | 1 | 7.1 | 2 | 7 | 35 | 44 | 0 | 0 |
| Wineglass Station | 0 | 0 | 0 | 0 | 21 | 8 | 8 | 37 | 13 | 26.0 | 0 | 0 | 0 | 0 | 0 | 0 |
| Wreck Point | 0 | 19 | 5 | 1 | 14 | 13 | 3 | 55 | 10 | 15.4 | 0 | 0 | 0 | 0 | 14 | 0 |
| TOTALS | 8 | 171 | 55 | 45 | 1,658 | 554 | 376 | 2,867 | 443 | 13.4 | 7 | 30 | 132 | 169 | 15 | 0 |

| EAST | RAMS | | MATURE EWES | | MATURE WETHERS | SHEARLINGS | | HOGGETS | | CAST SHEEP | TOTAL SHEEP ON FARM AT 31.05.2011 | LAMB MARKING | | | Ewes over 18 months 2010 | Ewes over 18 months 2011 | Reproductive Efficiency % | Estimated Overall Sheep Death Rate % |
|--------------------|--------------|--------------|----------------|--------------|----------------|---------------|---------------|---------------|---------------|------------|-----------------------------------|----------------|--------------------|--------------|--------------------------|--------------------------|---------------------------|--------------------------------------|
| | FARM NAME | MATURE | HOGGETS | BREEDING | | NOT BREEDING | EWES | WETHERS | EWES | | | WETHERS | EWES MATED IN 2010 | LAMBS MARKED | | | | |
| Belonga-us Station | 11 | 14 | 434 | 0 | 10 | 0 | 9 | 6 | 5 | 0 | 489 | 142 | 121 | 85.2 | 155 | 434 | 78.1 | 6.9 |
| Berkley Sound | 108 | 45 | 3448 | 766 | 2754 | 732 | 590 | 805 | 608 | 0 | 9856 | 3097 | 2081 | 67.2 | 4,528 | 4,946 | 46.0 | 10.0 |
| Blue Beach | 62 | 18 | 2332 | 326 | 945 | 300 | 90 | 845 | 692 | 0 | 5610 | 2405 | 1702 | 70.8 | 2,675 | 2,958 | 63.6 | 3.1 |
| Bluff Cove | 22 | 6 | 902 | 300 | 627 | 339 | 270 | 281 | 273 | 0 | 3020 | 839 | 604 | 72.0 | 1,264 | 1,541 | 47.8 | 15.3 |
| Brookfield | 24 | 14 | 669 | 148 | 867 | 159 | 116 | 163 | 199 | 0 | 2359 | 685 | 376 | 54.9 | 1,026 | 976 | 36.6 | 13.6 |
| Cape Dolphin | 35 | 0 | 1663 | 0 | 12 | 463 | 0 | 849 | 68 | 0 | 3090 | 2599 | 1848 | 71.1 | 2,599 | 2,126 | 71.1 | 5.3 |
| Corriedale | 26 | 28 | 627 | 34 | 370 | 170 | 150 | 290 | 230 | 0 | 1925 | 508 | 562 | 110.6 | 706 | 831 | 79.6 | 9.0 |
| Elephant Beach | 45 | 124 | 2086 | 0 | 0 | 474 | 26 | 662 | 143 | 0 | 3560 | 2110 | 1352 | 64.1 | 2,661 | 2,560 | 50.8 | 11.9 |
| Estancia | 20 | 0 | 631 | 0 | 1503 | 85 | 41 | 189 | 166 | 0 | 2635 | 732 | 382 | 52.2 | 900 | 716 | 42.4 | 11.8 |
| Evelyn Station | 86 | 28 | 1606 | 202 | 910 | 174 | 113 | 462 | 380 | 0 | 3961 | 1658 | 923 | 55.7 | 2,120 | 1,982 | 43.5 | 18.0 |
| Fitzroy | 234 | 16 | 8610 | 0 | 82 | 1887 | 15 | 1931 | 94 | 0 | 12869 | 8258 | 6029 | 73.0 | 10,060 | 10,497 | 59.9 | 8.4 |
| Gibraltar Station | 121 | 26 | 1613 | 1892 | 3346 | 676 | 649 | 773 | 740 | 0 | 9836 | 1740 | 1617 | 92.9 | 4,479 | 4,181 | 36.1 | 3.5 |
| Goose Green | 1117 | 330 | 34357 | 0 | 13623 | 8241 | 4050 | 10869 | 7246 | 0 | 79833 | 33262 | 23185 | 69.7 | 41,232 | 42,598 | 56.2 | 10.3 |
| Greenfield | 6 | 0 | 200 | 0 | 0 | 0 | 0 | 0 | 0 | 0 | 206 | 1345 | 616 | 45.8 | 1,494 | 200 | 41.2 | 74.2 |
| Head of the Bay | 40 | 0 | 1342 | 56 | 600 | 420 | 370 | 458 | 366 | 0 | 3652 | 1351 | 865 | 64.0 | 1,851 | 1,818 | 46.7 | 5.8 |
| Home Farm | 20 | 7 | 1401 | 60 | 49 | 0 | 0 | 453 | 123 | 0 | 2113 | 1752 | 919 | 52.5 | 1,752 | 1,461 | 52.5 | 18.3 |
| Hope Cottage | 121 | 62 | 4768 | 508 | 720 | 832 | 63 | 1444 | 1273 | 0 | 9791 | 4926 | 3051 | 61.9 | 6,106 | 6,108 | 50.0 | 9.5 |
| Horseshoe Bay | 73 | 22 | 1550 | 340 | 1483 | 200 | 162 | 434 | 349 | 0 | 4613 | 1389 | 805 | 58.0 | 2,148 | 2,090 | 37.5 | 6.9 |
| Kingsford Valley | 84 | 19 | 2093 | 63 | 9 | 204 | 21 | 672 | 464 | 0 | 3629 | 2093 | 1671 | 79.8 | 2,299 | 2,360 | 72.7 | 7.6 |
| Long Island | 65 | 13 | 625 | 25 | 569 | 187 | 165 | 165 | 119 | 0 | 1933 | 750 | 379 | 50.5 | 915 | 837 | 41.4 | 26.2 |
| Lorenzo Group | 41 | 7 | 2311 | 0 | 1006 | 0 | 215 | 294 | 251 | 0 | 4125 | 1866 | 1048 | 56.2 | 3,327 | 2,311 | 31.5 | 3.4 |
| Moss Side | 63 | 0 | 1670 | 0 | 2065 | 460 | 289 | 609 | 527 | 168 | 5851 | 1647 | 1241 | 75.3 | 2,432 | 2,130 | 51.0 | 7.3 |
| Mount Kent | 5 | 34 | 319 | 72 | 931 | 76 | 66 | 80 | 78 | 0 | 1661 | 331 | 251 | 75.8 | 447 | 467 | 56.2 | N/A |
| Murrell | 26 | 17 | 940 | 0 | 1035 | 251 | 251 | 313 | 251 | 0 | 3084 | 800 | 564 | 70.5 | 1,090 | 1,191 | 51.7 | 14.9 |
| Newans Station | 10 | 0 | 213 | 0 | 4 | 0 | 0 | 28 | 15 | 0 | 270 | 213 | 152 | 71.4 | 230 | 213 | 66.1 | 7.8 |
| North Arm | 707 | 292 | 27121 | 278 | 6135 | 6155 | 2837 | 6609 | 5454 | 0 | 55588 | 25847 | 18155 | 70.2 | 32,644 | 33,554 | 55.6 | 5.5 |
| Port Louis | 113 | 44 | 3118 | 0 | 398 | 277 | 236 | 382 | 279 | 0 | 4847 | 2969 | 2662 | 89.7 | 3,880 | 3,395 | 68.6 | 35.7 |
| Port Sussex | 58 | 25 | 2139 | 0 | 400 | 661 | 510 | 875 | 776 | 0 | 5444 | 2296 | 1681 | 73.2 | 2,965 | 2,800 | 56.7 | 8.9 |
| Race Point | 63 | 0 | 2109 | 0 | 1821 | 595 | 462 | 660 | 578 | 0 | 6288 | 1645 | 1358 | 82.6 | 2,522 | 2,704 | 53.8 | 10.3 |
| Rincon Grande | 88 | 12 | 2869 | 0 | 826 | 877 | 657 | 882 | 959 | 0 | 7170 | 2658 | 2099 | 79.0 | 3,413 | 3,746 | 61.5 | 6.0 |
| Riverside | 14 | 5 | 380 | 110 | 397 | 120 | 86 | 117 | 97 | 0 | 1326 | 380 | 244 | 64.2 | 518 | 610 | 47.1 | 12.0 |
| Riverview | 50 | 20 | 1188 | 0 | 1321 | 110 | 74 | 154 | 287 | 0 | 3204 | 920 | 505 | 54.9 | 1356 | 1,298 | 37.2 | 10.9 |
| Rodeo | 82 | 0 | 658 | 0 | 640 | 292 | 205 | 358 | 135 | 0 | 2370 | 0 | 0 | N/A | N/A | 950 | N/A | 0.0 |
| Saladero | 39 | 201 | 1247 | 0 | 8 | 0 | 0 | 203 | 0 | 0 | 1508 | 569 | 412 | 72.4 | 748 | 1,247 | 55.1 | 11.0 |
| Sand Bay | 0 | 0 | 0 | 0 | 53 | 0 | 0 | 0 | 0 | 0 | 53 | 0 | 0 | N/A | N/A | N/A | N/A | N/A |
| Smylies | 49 | 84 | 2713 | 0 | 2238 | 423 | 276 | 551 | 290 | 0 | 6624 | 2611 | 1946 | 74.5 | 3,079 | 3,136 | 63.2 | 12.0 |
| Swan Inlet | 9 | 0 | 236 | 4 | 0 | 0 | 0 | 41 | 0 | 0 | 290 | 167 | 122 | 73.1 | 167 | 240 | 73.1 | 0.0 |
| Wineglass Station | 25 | 0 | 1238 | 63 | 266 | 166 | 99 | 189 | 185 | 0 | 2231 | 1825 | 441 | 24.2 | 1,994 | 1,467 | 22.1 | 26.2 |
| Wreck Point | 47 | 15 | 1181 | 30 | 748 | 263 | 261 | 421 | 304 | 0 | 3270 | 1184 | 796 | 67.2 | 1,470 | 1,474 | 54.1 | 10.6 |
| TOTALS | 3,809 | 1,528 | 122,607 | 5,277 | 48,771 | 26,269 | 13,424 | 34,517 | 24,004 | 168 | 280,184 | 119,569 | 82,765 | 69.2 | 153,252 | 154,153 | 54.0 | 9.6 |

Note: 1 ~ Reproductive Efficiency % - lambs born as % of all ewes over 18 months of age at time of mating

2 ~ Estimated overall sheep death rate % = unexplained sheep population change 2010 to 2011 = assumed death rate

| EAST | WOOL CLIP (kg's) | SHEEP SHORN | | | Average Fleece Weight (kgs) | Average Greasy wool (kgs) per ha |
|--------------------|---------------------|---------------|----------------|----------------|-----------------------------------|--|
| | | HOGGETS | OTHERS | TOTAL | | |
| Belonga-us Station | N/A | 48 | 195 | 243 | N/A | N/A |
| Berkley Sound | 35,612 | 1417 | 7744 | 9161 | 3.89 | 0.99 |
| Blue Beach | 19,043 | 1137 | 3770 | 4907 | 3.88 | 2.74 |
| Bluff Cove | 10,200 | 613 | 2086 | 2699 | 3.78 | 0.74 |
| Brookfield | 10,671 | 275 | 1705 | 1980 | 5.39 | 2.64 |
| Cape Dolphin | 10,879 | 667 | 2474 | 3141 | 3.46 | 2.31 |
| Corriedale | 6,548 | 26 | 1412 | 1438 | 4.55 | 2.03 |
| Elephant Beach | 11,474 | 934 | 2772 | 3706 | 3.10 | 1.37 |
| Estancia | 8,762 | 132 | 2119 | 2251 | 3.89 | 1.66 |
| Evelyn Station | 10,956 | 333 | 2915 | 3248 | 3.37 | 0.98 |
| Fitzroy | 41,971 | 1985 | 9471 | 11456 | 3.66 | 1.54 |
| Gibraltar Station | 43,417 | 1328 | 8492 | 9820 | 4.42 | 2.06 |
| Goose Green | 264,358 | 14803 | 54783 | 69586 | 3.80 | 1.73 |
| Greenfield | 4,650 | 497 | 1380 | 1877 | 2.48 | 2.09 |
| Head of the Bay | 13,829 | 810 | 2778 | 3588 | 3.85 | 4.18 |
| Home Farm | 6,940 | 257 | 1665 | 1922 | 3.61 | 1.11 |
| Hope Cottage | 30,125 | 1622 | 6940 | 8562 | 3.52 | 1.43 |
| Horseshoe Bay | 15,852 | 390 | 3693 | 4083 | 3.88 | 2.98 |
| Kingsford Valley | 10,090 | 767 | 2506 | 3273 | 3.08 | 1.27 |
| Long Island | 8,643 | 284 | 1887 | 2171 | 3.98 | 0.99 |
| Lorenzo Group | 15,707 | 642 | 3654 | 4296 | 3.66 | 0.65 |
| Moss Side | 21,961 | 950 | 4056 | 5006 | 4.39 | 2.30 |
| Mount Kent | 6,458 | 158 | 941 | 1099 | 5.88 | 0.76 |
| Murrell | 9,702 | 543 | 2185 | 2728 | 3.56 | 0.97 |
| Newans Station | N/A | 0 | 222 | 222 | N/A | N/A |
| North Arm | 180,044 | 10543 | 39627 | 50170 | 3.59 | 1.56 |
| Port Louis | 18,726 | 661 | 3872 | 4533 | 4.13 | 1.07 |
| Port Sussex | 16,773 | 1199 | 3749 | 4948 | 3.39 | 2.97 |
| Race Point | 28,056 | 1225 | 5058 | 6283 | 4.47 | 1.29 |
| Rincon Grande | 24,762 | 1709 | 4711 | 6420 | 3.86 | 2.47 |
| Riverside | 5,533 | 214 | 1086 | 1300 | 4.26 | 1.35 |
| Riverview | 12,059 | 238 | 2504 | 2742 | 4.40 | 0.85 |
| Rodeo | N/A | 0 | 0 | 0 | N/A | N/A |
| Saladero | 4,398 | 503 | 669 | 1172 | 3.75 | 2.17 |
| Sand Bay | N/A | 0 | 0 | 0 | N/A | N/A |
| Smylies | 27,847 | 1044 | 5268 | 6312 | 4.41 | 2.33 |
| Swan Inlet | 1,119 | 23 | 296 | 319 | 3.51 | 4.10 |
| Wineglass Station | 8,148 | 324 | 1857 | 2181 | 3.74 | 0.78 |
| Wreck Point | 11,996 | 585 | 2520 | 3105 | 3.86 | 2.58 |
| TOTALS | 957,309 | 48,886 | 203,062 | 251,948 | 3.80 | 1.54 |

| STOCK MOVEMENTS (DISPOSAL AND ACQUISITION) | | | | | | | | | | | |
|--|---------------|---------------|-------------------|------------------------------|------------|------------|--------------------|----------------------------|-----------|------------|------------------|
| SHEEP TO THE ABATTOIR | OTHERS | TOTAL | SHEEP ACQUIRED | CATTLE TO THE ABATTOIR | OTHERS | TOTAL | CATTLE ACQUIRED | PIGS TO THE ABATTOIR | OTHERS | TOTAL | PIGS ACQUIRED |
| 112 | 11 | 123 | 266 | 0 | 0 | 0 | 0 | 0 | 0 | 0 | 0 |
| 240 | 288 | 528 | 0 | 18 | 8 | 26 | 0 | 0 | 0 | 0 | 0 |
| 791 | 176 | 967 | 0 | 16 | 9 | 25 | 0 | 2 | 0 | 2 | 0 |
| 0 | 0 | 0 | 0 | 0 | 0 | 0 | 0 | 0 | 0 | 0 | 0 |
| 0 | 80 | 80 | 0 | 0 | 4 | 4 | 0 | 0 | 15 | 15 | 0 |
| 1480 | 583 | 2063 | 32 | 5 | 4 | 9 | 1 | 0 | 0 | 0 | 0 |
| 0 | 97 | 97 | 0 | 0 | 0 | 0 | 0 | 0 | 0 | 0 | 0 |
| 942 | 207 | 1149 | 18 | 19 | 1 | 20 | 27 | 0 | 0 | 0 | 0 |
| 0 | 365 | 365 | 405 | 0 | 2 | 2 | 0 | 0 | 0 | 0 | 0 |
| 0 | 165 | 165 | 267 | 0 | 0 | 0 | 0 | 0 | 0 | 0 | 0 |
| 4062 | 553 | 4615 | 22 | 0 | 16 | 16 | 0 | 0 | 0 | 0 | 0 |
| 1165 | 321 | 1486 | 0 | 0 | 0 | 0 | 0 | 0 | 0 | 0 | 0 |
| 9819 | 1334 | 11153 | 102 | 43 | 22 | 65 | 1 | 3 | 0 | 3 | 0 |
| 185 | 2607 | 2792 | 207 | 0 | 16 | 16 | 0 | 0 | 0 | 0 | 0 |
| 586 | 213 | 799 | 14 | 2 | 4 | 6 | 0 | 0 | 0 | 0 | 0 |
| 353 | 113 | 466 | 1 | 19 | 0 | 19 | 16 | 0 | 0 | 0 | 0 |
| 1094 | 436 | 1530 | 2 | 43 | 6 | 49 | 0 | 0 | 0 | 0 | 0 |
| 63 | 230 | 293 | 0 | 3 | 0 | 3 | 0 | 0 | 0 | 0 | 0 |
| 862 | 243 | 1105 | 4 | 0 | 0 | 0 | 0 | 0 | 0 | 0 | 0 |
| 0 | 75 | 75 | 0 | 0 | 5 | 5 | 0 | 0 | 0 | 0 | 0 |
| 595 | 261 | 856 | 10 | 6 | 6 | 12 | 28 | 4 | 4 | 8 | 0 |
| 0 | 595 | 595 | 3 | 11 | 8 | 19 | 0 | 0 | 0 | 0 | 0 |
| 0 | 719 | 719 | 557 | 0 | 0 | 0 | 0 | 0 | 0 | 0 | 0 |
| 0 | 202 | 202 | 13 | 0 | 2 | 2 | 0 | 0 | 0 | 0 | 0 |
| 85 | 24 | 109 | 5 | 38 | 9 | 47 | 0 | 0 | 0 | 0 | 0 |
| 8089 | 4003 | 12092 | 0 | 59 | 32 | 91 | 2 | 0 | 0 | 0 | 0 |
| 485 | 655 | 1140 | 228 | 8 | 14 | 22 | 0 | 0 | 0 | 0 | 0 |
| 128 | 1034 | 1162 | 0 | 0 | 8 | 8 | 0 | 0 | 0 | 0 | 0 |
| 930 | 160 | 1090 | 31 | 0 | 3 | 3 | 0 | 0 | 0 | 0 | 0 |
| 490 | 584 | 1074 | 3 | 4 | 18 | 22 | 0 | 0 | 3 | 3 | 0 |
| 0 | 0 | 0 | 0 | 0 | 0 | 0 | 0 | 0 | 0 | 0 | 0 |
| 197 | 98 | 295 | 283 | 0 | 0 | 0 | 0 | 50 | 2 | 52 | 3 |
| 0 | 0 | 0 | 2370 | 0 | 0 | 0 | 0 | 0 | 0 | 0 | 0 |
| 90 | 598 | 688 | 427 | 0 | 0 | 0 | 0 | 0 | 0 | 0 | 0 |
| 46131 | 0 | 46131 | 0 | 469 | 0 | 469 | 0 | 116 | 0 | 116 | 0 |
| 528 | 512 | 1040 | 0 | 7 | 3 | 10 | 0 | 0 | 0 | 0 | 0 |
| 162 | 193 | 355 | 196 | 1 | 2 | 3 | 0 | 45 | 1 | 46 | 0 |
| 115 | 43 | 158 | 0 | 0 | 16 | 16 | 0 | 0 | 0 | 0 | 0 |
| 166 | 272 | 438 | 0 | 6 | 4 | 10 | 0 | 0 | 0 | 0 | 0 |
| 33,814 | 18,050 | 51,864 | 5,466 | 308 | 222 | 530 | 75 | 104 | 25 | 129 | 3 |

| WEST | OWNER | EAR MARK | HECTARES | | | FARM POPULATION | DOGS | HORSES | POULTRY |
|-------------------|--------------------------------|--------------------|----------------|--|---------------|-----------------|------------|-----------|------------|
| | | | TOTAL FARM | PERENNIAL PASTURE sown in last 12 months | ANNUAL FORAGE | | | | |
| FARM NAME | | | | | | | | | |
| Albemarle Station | P Berntsen | Fore Fork | 16,225 | 0 | 0 | 2 | 3 | 10 | 8 |
| Bold Cove | R Evans & S Sinclair | Fore Square | 5,252 | 75 | 0 | 2 | 2 | 6 | 24 |
| Boundary | B Betts | Back Bayonet | 502 | 0 | 0 | 2 | 6 | 2 | 4 |
| Coast Ridge | N Knight | End Square | 15,850 | 23 | 16 | 3 | 1 | 3 | 0 |
| Crooked Inlet | D Donnelly | Half Penny | 5,714 | 0 | 0 | 2 | 4 | 14 | 9 |
| Doyle | R Evans & S Sinclair | T Fore Bit | 11,204 | 0 | 0 | 0 | 0 | 2 | 0 |
| Dunbar | H Delignieres & M Guillamot | End Fork | 12,856 | 89 | 0 | 4 | 3 | 3 | 2 |
| Dunnose Head | C & R Wilkinson | Back Bayonet | 6,478 | 0 | 0 | 1 | 1 | 3 | 0 |
| Fern Ridge | K Marsh | Fore Halfpenny | 4,516 | 0 | 0 | 3 | 0 | 0 | 0 |
| Green Hill | Chartres Sheep Farming Co. Ltd | End Double Swallow | 36,304 | 0 | 0 | 2 | 0 | 0 | 6 |
| Harps | K & J McKay | End Square | 20,379 | 0 | 0 | 2 | 0 | 0 | 0 |
| Lake Sullivan | R & N Edwards | End Fork | 11,667 | 0 | 0 | 2 | 3 | 1 | 7 |
| Lakelands | R Marsh | Fore Square | 9,068 | 0 | 0 | 3 | 4 | 0 | 14 |
| Leicester Creek | J Knight | End Double Swallow | 13,169 | 10 | 9 | 0 | 4 | 0 | 0 |
| Main Point | I & S Hansen | Fore-Halfpenny | 6,949 | 8 | 8 | 3 | 22 | 4 | 93 |
| Many Branch | W & S Pole-Evans | End Square | 4,455 | 0 | 0 | 2 | 2 | 3 | 7 |
| Peaks | T & S Hirtle | End Fork | 8,687 | 0 | 0 | 2 | 12 | 3 | 56 |
| Philomel | G & D Marsh | Double Forebit | 14,574 | 0 | 0 | 3 | 0 | 0 | 28 |
| Pickthorne | S & S Bonner | End Double Swallow | 4,775 | 0 | 0 | 0 | 0 | 2 | 0 |
| Port Edgar | M & M Alazia | Back Square | 15,948 | 0 | 0 | 4 | 6 | 4 | 15 |
| Port Howard | Lee Bros | End Fork | 80,939 | 38 | 2.5 | 24 | 26 | 0 | 111 |
| Port North | R & J McGhie | T-Forebit | 6,510 | 0 | 0 | 6 | 0 | 2 | 21 |
| Port Stephens | P & A Robertson | End Double Swallow | 22,978 | 6 | 0 | 4 | 6 | 6 | 18 |
| Rincon Ridge | L Marsh & S Marsh | Fore Halfpenny | 13,125 | 0 | 20 | 5 | 10 | 0 | 31 |
| Rum Station | R Harwood | Back Bayonet | 3,135 | 0 | 0 | 0 | 0 | 0 | 0 |
| Shallow Bay | P & D Peck | Fore Bayonet | 5,020 | 0 | 0 | 2 | 7 | 13 | 3 |
| Shallow Harbour | A & M Marsh | End Fork | 8,057 | 15 | 10 | 3 | 2 | 0 | 25 |
| Sheffield | I Berntsen & D Hoy | End Square | 5,374 | 0 | 0 | 4 | 0 | 0 | 18 |
| South Harbour | M & D Evans | Fore Square | 7,541 | 0 | 0 | 0 | 0 | 5 | 0 |
| Spring Point | M & D Evans | Fore Square | 7,649 | 0 | 0 | 6 | 0 | 6 | 35 |
| Stoney Ridge | J McGhie & J Hill | Fore Bayonet | 19,000 | 0 | 0 | 4 | 3 | 4 | 0 |
| Teal River | F McKay | Front Square | 10,312 | 0 | 0 | 2 | 5 | 0 | 9 |
| West Lagoons | P & C Nightingale | End Double Swallow | 6,961 | 0 | 0 | 2 | 6 | 1 | 0 |
| Westley | J Hobman & P McKay | Fore Fork | 6,657 | 0 | 0 | 3 | 9 | 0 | 0 |
| White Rock | R & C Lee | - | 2,000 | 0 | 0 | 0 | 0 | 0 | 0 |
| TOTALS | | | 429,830 | 264 | 66 | 107 | 147 | 97 | 544 |

| WEST | RAMS | | MATURE EWES | | MATURE WETHERS | SHEARLINGS | | HOGGETS | | CAST SHEEP | TOTAL SHEEP ON FARM AT 31.05.2011 | LAMB MARKING | | | Ewes over 18 months 2010 | Ewes over 18 months 2011 | Reproductive Efficiency % | Estimated Overall Sheep Death Rate % |
|-------------------|--------------|------------|---------------|--------------|----------------|---------------|---------------|---------------|---------------|------------|-----------------------------------|---------------|--------------------|--------------|--------------------------|--------------------------|---------------------------|--------------------------------------|
| | FARM NAME | MATURE | HOGGETS | BREEDING | | NOT BREEDING | EWES | WETHERS | EWES | | | WETHERS | EWES MATED IN 2010 | LAMBS MARKED | | | | |
| Albemarle Station | 95 | 0 | 2004 | 0 | 2332 | 282 | 220 | 400 | 250 | 0 | 5583 | 2156 | 1204 | 55.8 | 2,600 | 2,286 | 46.3 | 20.6 |
| Bold Cove | 40 | 39 | 1114 | 35 | 260 | 115 | 1 | 191 | 34 | 0 | 1829 | 1255 | 677 | 53.9 | 1,426 | 1,264 | 47.5 | 16.4 |
| Boundary | 9 | 6 | 261 | 0 | 17 | 0 | 0 | 23 | 41 | 0 | 357 | 0 | 0 | N/A | 1,692 | 261 | 0.0 | N/A |
| Coast Ridge | 88 | 20 | 2018 | 15 | 1927 | 370 | 270 | 512 | 475 | 0 | 5695 | 1849 | 1144 | 61.9 | 2,232 | 2,403 | 51.3 | 9.3 |
| Crooked Inlet | 38 | 11 | 902 | 0 | 864 | 201 | 184 | 418 | 302 | 0 | 2920 | 1020 | 731 | 71.7 | 1,280 | 1,103 | 57.1 | 11.0 |
| Doyle | 0 | 0 | 895 | 296 | 690 | 158 | 138 | 307 | 300 | 0 | 2784 | 991 | 710 | 71.6 | 1,201 | 1,349 | 59.1 | 11.3 |
| Dunbar | 39 | 2 | 1400 | 245 | 1142 | 370 | 244 | 580 | 405 | 0 | 4427 | 1350 | 1139 | 84.4 | 2,001 | 2,015 | 56.9 | 7.2 |
| Dunnose Head | 17 | 38 | 1159 | 80 | 809 | 134 | 164 | 345 | 344 | 0 | 3090 | 1033 | 727 | 70.4 | 1,228 | 1,373 | 59.2 | N/A |
| Fern Ridge | 32 | 0 | 768 | 0 | 606 | 151 | 140 | 234 | 200 | 0 | 2131 | 850 | 457 | 53.8 | 1,086 | 919 | 42.1 | 11.2 |
| Green Hill | 100 | 9 | 3850 | 0 | 3996 | 794 | 623 | 987 | 738 | 0 | 11097 | 3270 | 1805 | 55.2 | 4,541 | 4,644 | 39.7 | 11.8 |
| Harps | 30 | 4 | 2415 | 0 | 883 | 566 | 268 | 610 | 149 | 0 | 4925 | 2000 | 1078 | 53.9 | 3,057 | 2,981 | 35.3 | 10.9 |
| Lake Sullivan | 63 | 0 | 2009 | 270 | 1993 | 384 | 385 | 657 | 515 | 150 | 6426 | 2284 | 1172 | 51.3 | 2,955 | 2,663 | 39.7 | 15.5 |
| Lakelands | 61 | 20 | 1666 | 106 | 1637 | 381 | 216 | 222 | 351 | 0 | 4660 | 1422 | 781 | 54.9 | 1,898 | 2,153 | 41.1 | 15.0 |
| Leicester Creek | 43 | 0 | 1149 | 0 | 1317 | 188 | 188 | 313 | 255 | 0 | 3453 | 1138 | 584 | 51.3 | 1,344 | 1,337 | 43.5 | 9.5 |
| Main Point | 88 | 1 | 1458 | 82 | 998 | 201 | 222 | 610 | 498 | 0 | 4158 | 1441 | 1143 | 79.3 | 2,004 | 1,741 | 57.0 | 14.2 |
| Many Branch | 32 | 4 | 1023 | 0 | 1035 | 237 | 193 | 313 | 313 | 0 | 3150 | 981 | 646 | 65.9 | 1,159 | 1,260 | 55.7 | 1.7 |
| Peaks | 25 | 0 | 1167 | 972 | 1900 | 465 | 429 | 498 | 414 | 0 | 5870 | 1039 | 946 | 91.0 | 2,363 | 2,604 | 40.0 | 5.0 |
| Philomel | 79 | 0 | 2268 | 0 | 2642 | 526 | 520 | 703 | 650 | 0 | 7388 | 2323 | 1353 | 58.2 | 3,359 | 2,794 | 40.3 | 12.8 |
| Pickthorne | 18 | 7 | 494 | 33 | 447 | 41 | 33 | 147 | 123 | 0 | 1343 | 515 | 326 | 63.3 | 635 | 568 | 51.3 | 16.0 |
| Port Edgar | 65 | 18 | 1804 | 21 | 1905 | 550 | 504 | 674 | 635 | 144 | 6320 | 1808 | 1411 | 78.0 | 2,312 | 2,375 | 61.0 | 9.5 |
| Port Howard | 380 | 148 | 14585 | 0 | 10026 | 3068 | 2448 | 4554 | 3726 | 0 | 38935 | 14585 | 9159 | 62.8 | 16,965 | 17,653 | 54.0 | 9.2 |
| Port North | 66 | 11 | 1800 | 244 | 840 | 368 | 355 | 650 | 623 | 0 | 4957 | 2000 | 1551 | 77.6 | 1,409 | 2,412 | 110.1 | 12.5 |
| Port Stephens | 97 | 76 | 3563 | 0 | 2752 | 662 | 618 | 1165 | 818 | 0 | 9751 | 3738 | 2254 | 60.3 | 4,686 | 4,225 | 48.1 | 12.6 |
| Rincon Ridge | 85 | 30 | 2505 | 156 | 2526 | 709 | 600 | 970 | 840 | 0 | 8421 | 2448 | 1933 | 79.0 | 3,233 | 3,370 | 59.8 | 11.0 |
| Rum Station | 7 | 0 | 255 | 312 | 50 | 0 | 0 | 113 | 117 | 0 | 854 | 250 | 230 | 92.0 | 826 | 567 | 27.8 | 28.5 |
| Shallow Bay | 51 | 14 | 1271 | 0 | 1300 | 224 | 200 | 406 | 334 | 0 | 3800 | 1331 | 754 | 56.6 | 1,651 | 1,495 | 45.7 | 12.1 |
| Shallow Harbour | 46 | 7 | 1213 | 0 | 814 | 299 | 290 | 454 | 400 | 0 | 3523 | 1186 | 891 | 75.1 | 1,576 | 1,512 | 56.5 | 8.8 |
| Sheffield | 27 | 6 | 1201 | 0 | 768 | 188 | 171 | 274 | 259 | 0 | 2894 | 1250 | 650 | 52.0 | 1,570 | 1,389 | 41.4 | 11.0 |
| South Harbour | 11 | 0 | 60 | 320 | 1833 | 511 | 207 | 31 | 26 | 0 | 2999 | 148 | 57 | 38.5 | 364 | 891 | 15.7 | 1.2 |
| Spring Point | 65 | 11 | 1800 | 626 | 40 | 150 | 64 | 711 | 356 | 0 | 3823 | 2052 | 1470 | 71.6 | 2,857 | 2,576 | 51.5 | 12.4 |
| Stoney Ridge | 37 | 10 | 858 | 369 | 808 | 201 | 151 | 286 | 282 | 0 | 3002 | 1400 | 581 | 41.5 | 1,647 | 1,428 | 35.3 | 26.0 |
| Teal River | 29 | 20 | 1014 | 445 | 1108 | 238 | 214 | 313 | 263 | 0 | 3644 | 1159 | 777 | 67.0 | 1,542 | 1,697 | 50.4 | 4.5 |
| West Lagoons | 26 | 108 | 1377 | 0 | 437 | 210 | 200 | 370 | 277 | 0 | 3005 | 1170 | 852 | 72.8 | 1,435 | 1,587 | 59.4 | 9.5 |
| Westley | 35 | 15 | 822 | 22 | 928 | 90 | 79 | 280 | 215 | 0 | 2486 | 1007 | 518 | 51.4 | 1,046 | 934 | 49.5 | 21.0 |
| White Rock | 0 | 0 | 0 | 0 | 0 | 0 | 0 | 0 | 0 | 0 | 0 | 0 | 0 | N/A | N/A | N/A | N/A | N/A |
| TOTALS | 1,924 | 635 | 62,148 | 4,649 | 51,630 | 13,032 | 10,539 | 19,321 | 15,528 | 294 | 179,700 | 62,449 | 39,711 | 63.6 | 81,180 | 79,829 | 48.9 | 11.1 |

Note: 1 ~ Reproductive Efficiency % - lambs born as % of all ewes over 18 months of age at time of mating
2 ~ Estimated overall sheep death rate % = unexplained sheep population change 2010 to 2011 = assumed death rate

| WEST FARM NAME | WOOL CLIP (kg's) | SHEEP SHORN | | | Average Fleece Weight (kgs) | Average Greasy wool (kgs) per ha |
|-------------------|---------------------|---------------|----------------|----------------|-----------------------------------|---|
| | | HOGGETS | OTHERS | TOTAL | | |
| Albemarle Station | 19,295 | 650 | 4933 | 5583 | 3.46 | 1.19 |
| Bold Cove | 9,418 | 168 | 2007 | 2175 | 4.33 | 1.79 |
| Boundary | N/A | 0 | 0 | 0 | N/A | N/A |
| Coast Ridge | 22,321 | 672 | 4097 | 4769 | 4.68 | 1.41 |
| Crooked Inlet | 9,640 | 405 | 2206 | 2611 | 3.69 | 1.69 |
| Doyle | 8,458 | 359 | 1877 | 2236 | 3.78 | 0.75 |
| Dunbar | 14,166 | 810 | 3208 | 4018 | 3.53 | 1.10 |
| Dunnose Head | 9,280 | 268 | 1352 | 1620 | 5.73 | 1.43 |
| Fern Ridge | 6,830 | 291 | 1730 | 2021 | 3.38 | 1.51 |
| Green Hill | 38,023 | 1481 | 8222 | 9703 | 3.92 | 1.05 |
| Harps | 15,263 | 928 | 3610 | 4538 | 3.36 | 0.75 |
| Lake Sullivan | 20,612 | 769 | 4880 | 5649 | 3.65 | 1.77 |
| Lakelands | 19,642 | 489 | 3572 | 4061 | 4.84 | 2.17 |
| Leicester Creek | 10,583 | 376 | 2665 | 3041 | 3.48 | 0.80 |
| Main Point | 14,028 | 423 | 3120 | 3543 | 3.96 | 2.02 |
| Many Branch | 11,269 | 431 | 2331 | 2762 | 4.08 | 2.53 |
| Peaks | 20,002 | 662 | 4777 | 5439 | 3.68 | 2.30 |
| Philomel | 28,927 | 1046 | 5708 | 6754 | 4.28 | 1.98 |
| Pickthorne | 4,132 | 74 | 1108 | 1182 | 3.50 | 0.87 |
| Port Edgar | 20,841 | 1070 | 4274 | 5344 | 3.90 | 1.31 |
| Port Howard | 125,219 | 5831 | 27763 | 33594 | 3.73 | 1.55 |
| Port North | 16,287 | 723 | 3347 | 4070 | 4.00 | 2.50 |
| Port Stephens | 34,834 | 1264 | 8005 | 9269 | 3.76 | 1.52 |
| Rincon Ridge | 29,585 | 1373 | 6044 | 7417 | 3.99 | 2.25 |
| Rum Station | 1,912 | 0 | 665 | 665 | 2.88 | 0.61 |
| Shallow Bay | 12,715 | 424 | 2830 | 3254 | 3.91 | 2.53 |
| Shallow Harbour | 12,582 | 681 | 2722 | 3403 | 3.70 | 1.56 |
| Sheffield | 13,239 | 371 | 2272 | 2643 | 5.01 | 2.46 |
| South Harbour | 10,089 | 718 | 2232 | 2950 | 3.42 | 1.34 |
| Spring Point | 9,754 | 293 | 2567 | 2860 | 3.41 | 1.28 |
| Stoney Ridge | 9,865 | 352 | 2201 | 2553 | 3.86 | 0.52 |
| Teal River | 12,184 | 469 | 2786 | 3255 | 3.74 | 1.18 |
| West Lagoons | 10,471 | 503 | 2638 | 3141 | 3.33 | 1.50 |
| Westley | 9,878 | 170 | 2098 | 2268 | 4.36 | 1.48 |
| White Rock | N/A | 0 | 0 | 0 | N/A | N/A |
| TOTALS | 611,344 | 24,544 | 133,847 | 158,391 | 3.86 | 1.42 |

| STOCK MOVEMENTS (DISPOSAL AND ACQUISITION) | | | | | | | | | | | |
|--|---------------|---------------|-------------------|------------------------------|------------|------------|--------------------|----------------------------|----------|----------|------------------|
| SHEEP TO THE ABATTOIR | OTHERS | TOTAL | SHEEP ACQUIRED | CATTLE TO THE ABATTOIR | OTHERS | TOTAL | CATTLE ACQUIRED | PIGS TO THE ABATTOIR | OTHERS | TOTAL | PIGS ACQUIRED |
| 0 | 50 | 50 | 35 | 0 | 0 | 0 | 0 | 2 | 0 | 2 | 2 |
| 850 | 87 | 937 | 70 | 0 | 25 | 25 | 0 | 0 | 0 | 0 | 0 |
| 0 | 2925 | 2925 | 0 | 0 | 3 | 3 | 0 | 0 | 0 | 0 | 0 |
| 204 | 148 | 352 | 232 | 10 | 4 | 14 | 0 | 0 | 0 | 0 | 0 |
| 0 | 213 | 213 | 0 | 10 | 6 | 16 | 0 | 0 | 0 | 0 | 0 |
| 0 | 40 | 40 | 0 | 0 | 0 | 0 | 0 | 0 | 0 | 0 | 0 |
| 426 | 265 | 691 | 8 | 0 | 2 | 2 | 0 | 0 | 0 | 0 | 0 |
| 0 | 0 | 0 | 0 | 0 | 0 | 0 | 0 | 0 | 0 | 0 | 0 |
| 88 | 151 | 239 | 6 | 0 | 0 | 0 | 0 | 0 | 0 | 0 | 0 |
| 77 | 334 | 411 | 2 | 0 | 24 | 24 | 0 | 0 | 0 | 0 | 0 |
| 509 | 182 | 691 | 0 | 0 | 0 | 0 | 0 | 0 | 0 | 0 | 0 |
| 0 | 120 | 120 | 0 | 0 | 0 | 0 | 0 | 0 | 0 | 0 | 0 |
| 0 | 140 | 140 | 0 | 0 | 3 | 3 | 0 | 0 | 0 | 0 | 0 |
| 56 | 106 | 162 | 42 | 1 | 0 | 1 | 5 | 0 | 2 | 2 | 0 |
| 0 | 102 | 102 | 0 | 0 | 6 | 6 | 0 | 0 | 0 | 0 | 0 |
| 73 | 166 | 239 | 3 | 0 | 2 | 2 | 0 | 0 | 0 | 0 | 0 |
| 554 | 134 | 688 | 313 | 16 | 4 | 20 | 2 | 0 | 0 | 0 | 0 |
| 200 | 302 | 502 | 0 | 0 | 8 | 8 | 0 | 0 | 0 | 0 | 0 |
| 0 | 23 | 23 | 0 | 0 | 0 | 0 | 0 | 0 | 0 | 0 | 0 |
| 213 | 319 | 532 | 0 | 0 | 0 | 0 | 0 | 0 | 0 | 0 | 0 |
| 1870 | 1642 | 3512 | 8 | 36 | 29 | 65 | 0 | 0 | 0 | 0 | 0 |
| 319 | 342 | 661 | 1918 | 0 | 2 | 2 | 0 | 0 | 1 | 1 | 3 |
| 996 | 443 | 1439 | 0 | 10 | 8 | 18 | 0 | 0 | 0 | 0 | 2 |
| 168 | 179 | 347 | 17 | 0 | 2 | 2 | 0 | 0 | 0 | 0 | 0 |
| 0 | 1 | 1 | 0 | 0 | 0 | 0 | 0 | 0 | 0 | 0 | 0 |
| 0 | 140 | 140 | 2 | 0 | 1 | 1 | 0 | 0 | 0 | 0 | 0 |
| 144 | 422 | 566 | 3 | 15 | 6 | 21 | 0 | 0 | 0 | 0 | 0 |
| 288 | 107 | 395 | 12 | 0 | 1 | 1 | 0 | 0 | 0 | 0 | 0 |
| 135 | 0 | 135 | 808 | 0 | 6 | 6 | 1 | 0 | 0 | 0 | 0 |
| 409 | 873 | 1282 | 10 | 0 | 1 | 1 | 4 | 0 | 2 | 2 | 2 |
| 108 | 42 | 150 | 0 | 0 | 4 | 4 | 0 | 0 | 0 | 0 | 0 |
| 180 | 50 | 230 | 0 | 0 | 11 | 11 | 0 | 0 | 0 | 0 | 0 |
| 224 | 183 | 407 | 0 | 0 | 1 | 1 | 0 | 0 | 0 | 0 | 0 |
| 0 | 258 | 258 | 938 | 0 | 0 | 0 | 5 | 0 | 0 | 0 | 0 |
| 0 | 0 | 0 | 0 | 20 | 0 | 20 | 0 | 0 | 0 | 0 | 0 |
| 8,091 | 10,489 | 18,580 | 4,427 | 118 | 159 | 277 | 17 | 2 | 5 | 7 | 9 |

| ISLANDS | OWNER | EAR MARK | HECTARES | | | FARM POPULATION | DOGS | HORSES | POULTRY |
|-----------------|--------------------|--------------------|---------------|--|---------------|-----------------|-----------|-----------|------------|
| | | | TOTAL FARM | PERENNIAL PASTURE sown in last 12 months | ANNUAL FORAGE | | | | |
| FARM NAME | | | | | | | | | |
| Beaver | J & S Poncet | End Fork | 3,907 | 0 | 0 | 3 | 0 | 0 | 0 |
| Bleaker | M & P Rendell | Plain | 2,195 | 0 | 0 | 2 | 0 | 0 | 12 |
| Carcass | R McGill | Fore Bayonet | 1,720 | 0 | 0 | 2 | 1 | 1 | 0 |
| George Is Group | C & L May | Plain | 10,139 | 0 | 0 | 4 | 5 | 10 | 0 |
| Golding | L Hirtle | End Fork | 3,445 | 0 | 0 | 0 | 0 | 0 | 0 |
| Great & Swan | R & N Poole | End Double Swallow | 10,139 | 0 | 0 | 0 | 0 | 0 | 0 |
| Lively | A Jaffray | Plain Ear | 7,955 | 0 | 0 | 2 | 0 | 0 | 0 |
| Pebble | Dean Bros | Back Bayonet | 11,111 | 0 | 0 | 3 | 8 | 32 | 36 |
| Saunders | D Pole-Evans | End Fork | 12,514 | 0 | 8 | 6 | 23 | 31 | 172 |
| Weddell | Weddell Island Ltd | End Fork | 25,589 | 0 | 0 | 0 | 0 | 3 | 0 |
| West Point | R Napier | Back Square | 1,469 | 0 | 0 | 2 | 2 | 0 | 0 |
| | | TOTALS | 90,183 | 0 | 8 | 24 | 39 | 77 | 220 |

| SUMMARY | FLEECE WEIGHT RANGE | TOTAL HECTARES | TOTAL PERENNIAL PASTURE sown in last 12 months | TOTAL ANNUAL FORAGE | TOTAL FARM POPULATION | TOTAL DOGS | TOTAL HORSES | TOTAL POULTRY |
|---------------|---------------------|------------------|--|---------------------|-----------------------|------------|--------------|---------------|
| EAST FALKLAND | 1.78 - 5.13 | 623,508 | 319.6 | 238 | 162 | 238 | 320 | 1,306 |
| WEST FALKLAND | 2.71 - 4.65 | 429,830 | 264.0 | 66 | 107 | 147 | 97 | 544 |
| ISLANDS | 3.46 - 5.74 | 90,183 | 0.0 | 8 | 24 | 39 | 77 | 220 |
| TOTALS | 1.78 - 5.71 | 1,143,521 | 583.6 | 311 | 293 | 424 | 494 | 2,070 |

| ISLANDS | CATTLE | | | | | | | | Sales & Disposals (excluding culls) | Beef utilised % |
|-----------------|-------------|------------|--------------|------------|------------|-------------|-------------|------------------------------------|-------------------------------------|-----------------|
| | DAIRY BULLS | DAIRY COWS | DAIRY CALVES | BEEF BULLS | BEEF COWS | BEEF STEERS | BEEF CALVES | TOTAL CATTLE ON FARM AT 31.05.2011 | | |
| Beaver | 0 | 0 | 0 | 0 | 0 | 0 | 0 | 0 | N/A | N/A |
| Bleaker | 0 | 0 | 0 | 0 | 64 | 9 | 0 | 73 | 33 | 31.1 |
| Carcass | 1 | 8 | 5 | 0 | 0 | 5 | 0 | 19 | 7 | 26.9 |
| George Is Group | 0 | 0 | 0 | 2 | 18 | 9 | 5 | 34 | 3 | 8.1 |
| Golding | 0 | 0 | 0 | 0 | 0 | 0 | 0 | 0 | N/A | N/A |
| Great & Swan | 0 | 0 | 0 | 0 | 0 | 0 | 0 | 0 | N/A | N/A |
| Lively | 0 | 0 | 0 | 0 | 9 | 3 | 0 | 12 | N/A | N/A |
| Pebble | 1 | 24 | 9 | 0 | 0 | 8 | 0 | 42 | 4 | 8.7 |
| Saunders | 1 | 146 | 0 | 7 | 0 | 83 | 67 | 304 | 17 | 5.3 |
| Weddell | 0 | 0 | 0 | 3 | 18 | 0 | 1 | 22 | N/A | N/A |
| West Point | 1 | 9 | 8 | 0 | 0 | 0 | 0 | 18 | 6 | 25.0 |
| TOTALS | 4 | 187 | 22 | 12 | 109 | 117 | 73 | 524 | 70 | 11.8 |

| PIGS | | | |
|-------|--------------|--------|----------------------------------|
| BOARS | SOWS & GILTS | OTHERS | TOTAL PIGS ON FARM AT 31.05.2011 |
| 0 | 0 | 0 | 0 |
| 0 | 0 | 0 | 0 |
| 0 | 0 | 0 | 0 |
| 0 | 0 | 0 | 0 |
| 0 | 0 | 0 | 0 |
| 0 | 0 | 0 | 0 |
| 0 | 0 | 0 | 0 |
| 0 | 1 | 7 | 8 |
| 0 | 1 | 0 | 1 |
| 0 | 0 | 0 | 0 |
| 0 | 0 | 0 | 0 |
| 0 | 2 | 7 | 9 |

| GOATS | REINDEER |
|-------|----------|
| 0 | 125 |
| 0 | 0 |
| 0 | 0 |
| 0 | 0 |
| 0 | 0 |
| 0 | 0 |
| 0 | 0 |
| 60 | 0 |
| 66 | 0 |
| 0 | 1 |
| 0 | 0 |
| 126 | 126 |

| SUMMARY | TOTAL DAIRY BULLS | TOTAL DAIRY COWS | DAIRY CALVES | TOTAL BEEF BULLS | TOTAL BEEF COWS | BEEF STEERS | BEEF CALVES | TOTAL CATTLE ON FARMS AT 31.05.2011 | Sales & Disposals (excluding culls) | Beef utilised % |
|---------------|-------------------|------------------|--------------|------------------|-----------------|-------------|-------------|-------------------------------------|-------------------------------------|-----------------|
| | EAST FALKLAND | 8 | 171 | 55 | 45 | 1,658 | 554 | 376 | 2,867 | 443 |
| WEST FALKLAND | 8 | 142 | 36 | 19 | 641 | 258 | 193 | 1,297 | 223 | 14.7 |
| ISLANDS | 4 | 187 | 22 | 12 | 109 | 117 | 73 | 524 | 70 | 11.8 |
| TOTALS | 20 | 500 | 113 | 76 | 2,408 | 929 | 642 | 4,688 | 736 | 13.6 |

| TOTAL BOARS | TOTAL SOWS & GILTS | TOTAL OTHERS | TOTAL PIGS ON FARMS AT 31.05.2011 |
|-------------|--------------------|--------------|-----------------------------------|
| 7 | 30 | 132 | 169 |
| 1 | 1 | 5 | 7 |
| 0 | 2 | 7 | 9 |
| 8 | 33 | 144 | 185 |

| TOTAL GOATS | TOTAL REINDEER |
|-------------|----------------|
| 15 | 0 |
| 4 | 58 |
| 126 | 126 |
| 145 | 184 |

| ISLANDS | RAMS | | MATURE EWES | | MATURE WETHERS | SHEARLINGS | | HOGGETS | | CAST SHEEP | TOTAL SHEEP ON FARM AT 31.05.2011 | LAMB MARKING | | | Ewes over 18 months 2010 | Ewes over 18 months 2011 | Reproductive Efficiency % | Estimated Overall Sheep Death Rate % |
|-----------------|------------|-----------|---------------|------------|----------------|--------------|--------------|--------------|--------------|------------|-----------------------------------|---------------|--------------------|--------------|--------------------------|--------------------------|---------------------------|--------------------------------------|
| | FARM NAME | MATURE | HOGGETS | BREEDING | | NOT BREEDING | EWES | WETHERS | EWES | | | WETHERS | EWES MATED IN 2010 | LAMBS MARKED | | | | |
| Beaver | 1 | 4 | 109 | 0 | 21 | 0 | 32 | 33 | 22 | 0 | 222 | 95 | 68 | 71.6 | 113 | 109 | N/A | 3.1 |
| Bleaker | 24 | 0 | 645 | 0 | 19 | 20 | 0 | 246 | 29 | 0 | 983 | 611 | 522 | 85.4 | 690 | 665 | 75.7 | 6.6 |
| Carcass | 2 | 0 | 197 | 0 | 92 | 104 | 58 | 60 | 12 | 0 | 525 | 212 | 72 | 34.0 | 245 | 301 | 29.4 | N/A |
| George Is Group | 114 | 20 | 3250 | 0 | 0 | 400 | 0 | 944 | 518 | 0 | 5246 | 3250 | 3265 | 100.5 | 3,673 | 3,650 | 88.9 | 11.0 |
| Golding | 12 | 9 | 521 | 0 | 0 | 20 | 0 | 249 | 240 | 0 | 1051 | 530 | 518 | 97.7 | 580 | 541 | 89.3 | 7.6 |
| Great & Swan | 16 | 0 | 360 | 0 | 102 | 49 | 48 | 119 | 82 | 0 | 776 | 357 | 201 | 56.3 | 381 | 409 | 52.8 | 14.6 |
| Lively | 120 | 0 | 1200 | 0 | 700 | 0 | 0 | 470 | 392 | 0 | 2882 | 1200 | 862 | 71.8 | 1,086 | 1,200 | 79.4 | 2.2 |
| Pebble | 77 | 27 | 2834 | 65 | 2111 | 644 | 507 | 943 | 842 | 256 | 8306 | 2890 | 2142 | 74.1 | 3,419 | 3,543 | 62.6 | 10.6 |
| Saunders | 117 | 35 | 2484 | 294 | 1048 | 661 | 431 | 775 | 727 | 0 | 6572 | 2325 | 1537 | 66.1 | 2,981 | 3,439 | 51.6 | 0.6 |
| Weddell | 2 | 0 | 300 | 0 | 207 | 0 | 0 | 0 | 0 | 0 | 509 | 300 | 110 | 36.7 | 182 | 300 | 60.4 | 9.1 |
| West Point | 4 | 0 | 303 | 94 | 156 | 98 | 84 | 142 | 128 | 0 | 1009 | 300 | 270 | 90.0 | 582 | 495 | 46.4 | 4.4 |
| TOTALS | 489 | 95 | 12,203 | 453 | 4,456 | 1,996 | 1,160 | 3,981 | 2,992 | 256 | 28,081 | 12,070 | 9,567 | 79.3 | 13,932 | 14,652 | 68.7 | 7.0 |

Note: 1 ~ Reproductive Efficiency % - lambs born as % of all ewes over 18 months of age at time of mating
2 ~ Estimated overall sheep death rate % = unexplained sheep population change 2010 to 2011 = assumed death rate


| SUMMARY | TOTAL MATURE RAMS | TOTAL RAM HOGGETS | TOTAL BREEDING EWES | TOTAL EWES (NOT BREEDING) | TOTAL MATURE WETHERS | TOTAL SHEARLING EWES | TOTAL SHEARLING WETHERS | TOTAL EWE HOGGETS | TOTAL WETHER HOGGETS | TOTAL CAST SHEEP | TOTAL SHEEP ON FARMS AT 31.05.2011 | TOTAL EWES MATED IN 2010 | TOTAL LAMBS MARKED | Average Lamb Marking % | Ewes over 18 months 2010 | Ewes over 18 months 2011 | Average Reproductive Efficiency % | Average Overall Sheep Death Rate % |
|---------------|-------------------|-------------------|---------------------|---------------------------|----------------------|----------------------|-------------------------|-------------------|----------------------|------------------|------------------------------------|--------------------------|--------------------|------------------------|--------------------------|--------------------------|-----------------------------------|------------------------------------|
| EAST FALKLAND | 3,809 | 1,528 | 122,607 | 5,277 | 48,771 | 26,269 | 13,424 | 34,517 | 24,004 | 168 | 280,184 | 119,569 | 82,765 | 69.2 | 153,252 | 154,153 | 54.0 | 9.6 |
| WEST FALKLAND | 1,924 | 635 | 62,148 | 4,649 | 51,630 | 13,032 | 10,539 | 19,321 | 15,528 | 294 | 179,700 | 62,449 | 39,711 | 63.6 | 81,180 | 79,829 | 48.9 | 11.1 |
| ISLANDS | 489 | 95 | 12,203 | 453 | 4,456 | 1,996 | 1,160 | 3,981 | 2,992 | 256 | 28,081 | 12,070 | 9,567 | 79.3 | 13,932 | 14,652 | 68.7 | 7.0 |
| TOTALS | 6,222 | 2,258 | 196,958 | 10,379 | 104,857 | 41,297 | 25,123 | 57,819 | 42,524 | 718 | 487,965 | 194,088 | 132,043 | 68.0 | 248,364 | 248,634 | 53.2 | 10.0 |

| ISLANDS | SHEEP SHORN | | | Average Fleece Weight (kgs) | Average Greasy wool (kgs) per ha | |
|-----------------|------------------|--------------|---------------|-----------------------------|----------------------------------|-------------|
| FARM NAME | WOOL CLIP (kg's) | HOGGETS | OTHERS | | | TOTAL |
| Beaver | 816 | 64 | 103 | 167 | 4.89 | 0.21 |
| Bleaker | 3,774 | 199 | 702 | 901 | 4.19 | 1.72 |
| Carcass | 5,857 | 167 | 373 | 540 | 10.85 | 3.41 |
| George Is Group | 26,377 | 1420 | 3546 | 4966 | 5.31 | 2.60 |
| Golding | 3,390 | 351 | 561 | 912 | 3.72 | 0.98 |
| Great & Swan | 3,518 | 92 | 581 | 673 | 5.23 | 0.35 |
| Lively | 11,556 | 435 | 2190 | 2625 | 4.40 | 1.45 |
| Pebble | 26,756 | 1323 | 5875 | 7198 | 3.72 | 2.41 |
| Saunders | 24,178 | 1251 | 4780 | 6031 | 4.01 | 1.93 |
| Weddell | 2,731 | 116 | 391 | 507 | 5.39 | 0.11 |
| West Point | 4,197 | 187 | 799 | 986 | 4.26 | 2.86 |
| TOTALS | 113,150 | 5,605 | 19,901 | 25,506 | 4.44 | 1.25 |

| STOCK MOVEMENTS (DISPOSAL AND ACQUISITION) | | | | | | | | | | | |
|--|--------------|--------------|----------------|------------------------|-----------|-----------|-----------------|----------------------|----------|----------|---------------|
| SHEEP TO THE ABATTOIR | OTHERS | TOTAL | SHEEP ACQUIRED | CATTLE TO THE ABATTOIR | OTHERS | TOTAL | CATTLE ACQUIRED | PIGS TO THE ABATTOIR | OTHERS | TOTAL | PIGS ACQUIRED |
| 0 | 33 | 33 | 1 | 0 | 0 | 0 | 0 | 0 | 0 | 0 | 0 |
| 229 | 158 | 387 | 3 | 28 | 5 | 33 | 0 | 0 | 0 | 0 | 0 |
| 76 | 30 | 106 | 2 | 0 | 9 | 9 | 2 | 0 | 0 | 0 | 0 |
| 2455 | 195 | 2650 | 5 | 0 | 5 | 5 | 0 | 0 | 0 | 0 | 0 |
| 0 | 348 | 348 | 0 | 0 | 0 | 0 | 0 | 0 | 0 | 0 | 0 |
| 0 | 17 | 17 | 5 | 0 | 0 | 0 | 0 | 0 | 0 | 0 | 0 |
| 0 | 200 | 200 | 0 | 0 | 0 | 0 | 0 | 0 | 0 | 0 | 0 |
| 673 | 288 | 961 | 0 | 0 | 7 | 7 | 0 | 0 | 5 | 5 | 0 |
| 716 | 396 | 1112 | 8 | 12 | 6 | 18 | 0 | 0 | 1 | 1 | 2 |
| 0 | 0 | 0 | 2 | 0 | 0 | 0 | 0 | 0 | 0 | 0 | 0 |
| 200 | 47 | 247 | 0 | 0 | 6 | 6 | 0 | 0 | 0 | 0 | 0 |
| 4,349 | 1,712 | 6,061 | 26 | 40 | 38 | 78 | 2 | 0 | 6 | 6 | 2 |

| SUMMARY | TOTAL WOOL CLIP (kg's) | TOTAL HOGGETS SHORN | TOTAL OTHERS SHORN | TOTAL SHEEP SHORN | Average Fleece Weight (kgs) | Average Greasy wool (kgs) per ha |
|---------------|------------------------|---------------------|--------------------|-------------------|-----------------------------|----------------------------------|
| EAST FALKLAND | 957,309 | 48,886 | 203,062 | 251,948 | 3.80 | 1.54 |
| WEST FALKLAND | 611,344 | 24,544 | 133,847 | 158,391 | 3.86 | 1.42 |
| ISLANDS | 113,150 | 5,605 | 19,901 | 25,506 | 4.44 | 1.25 |
| TOTALS | 1,681,804 | 79,035 | 356,810 | 435,845 | 3.86 | 1.47 |

| TOTAL SHEEP TO THE ABATTOIR | TOTAL OTHERS | TOTAL SHEEP DISPOSED OF | TOTAL SHEEP ACQUIRED | TOTAL CATTLE TO THE ABATTOIR | TOTAL OTHERS | TOTAL CATTLE DISPOSED OF | TOTAL CATTLE ACQUIRED | TOTAL PIGS TO THE ABATTOIR | TOTAL OTHERS | TOTAL PIGS DISPOSED OF | TOTAL PIGS ACQUIRED |
|-----------------------------|---------------|-------------------------|----------------------|------------------------------|--------------|--------------------------|-----------------------|----------------------------|--------------|------------------------|---------------------|
| 33,814 | 18,050 | 51,864 | 5,466 | 308 | 222 | 530 | 75 | 104 | 25 | 129 | 3 |
| 8,091 | 10,489 | 18,580 | 4,427 | 118 | 159 | 277 | 17 | 2 | 5 | 7 | 9 |
| 4,349 | 1,712 | 6,061 | 26 | 40 | 38 | 78 | 2 | 0 | 6 | 6 | 2 |
| 46,254 | 30,251 | 76,505 | 9,919 | 466 | 419 | 885 | 94 | 106 | 36 | 142 | 14 |



Department of Agriculture

Falkland Islands

Farming Statistics

2011 – 2012

Prepared from information furnished in accordance with the Falkland Island Livestock Ordinance (Section 23).

EAST FALKLAND

| EAST FARM NAME | OWNER | EAR MARK | HECTARES | | | FARM POPULATION | DOGS | HORSES | POULTRY |
|----------------------------|-------------------------------|-------------------------|----------------|--|---------------|-----------------|------------|------------|--------------|
| | | | TOTAL FARM | PERENNIAL PASTURE sown in last 12 months | ANNUAL FORAGE | | | | |
| Belonga-us Station | N & M Goowin | Fore Bayonet | 753 | 0 | 0 | 0 | 0 | 4 | 0 |
| Berkley Sound (J. Harbour) | Jan Cheek | End Clover | 21,937 | 0 | 0 | 2 | 5 | 0 | 17 |
| Blue Beach | Hew Grierson | End Double Swallow | 6,961 | 9 | 43 | 3 | 13 | 0 | 13 |
| Bluff Cove | Kevin Kilmartin | Fore Bayonet & Back Nip | 13,784 | 0 | 0 | 3 | 0 | 10 | 0 |
| Brookfield | Trudi McPhee | End Square | 4,039 | 0 | 0 | 3 | 20 | 8 | 71 |
| Cape Dolphin | CDL | End Square | 4,705 | 0 | 0 | 2 | 0 | 0 | 11 |
| Corriedale | R & M Goodwin | End Square | 3,228 | 0 | 0 | 0 | 0 | 0 | 9 |
| Elephant Beach | EBF Ltd | End Fork | 8,400 | 0 | 0 | 2 | 3 | 1 | 0 |
| Estancia | E T Heathman | Fore Split | 5,271 | 0 | 0 | 2 | 2 | 0 | 6 |
| Evelyn Station | I. J. Davis | Fore Bayonet | 11,204 | 0 | 0 | 1 | 3 | 0 | 3 |
| Fitzroy | Falkland Islands Landholdings | Double Swallow | 27,265 | 0 | 32 | 12 | 7 | 0 | 66 |
| Gibraltar Station | RM Pitaluga & Co Ltd | Fore Bayonet | 21,044 | 0 | 0 | 4 | 0 | 5 | 32 |
| Goose Station | Falkland Islands Landholdings | End Swallow | 152,807 | 0 | 47 | 45 | 45 | 43 | 223 |
| Greenfield | S & D Henry | Fore Fork | 745 | 0 | 0 | 0 | 3 | 4 | 26 |
| Head of the Bay | M & S Jones | End Split | 3,309 | 0 | 0 | 2 | 6 | 2 | 23 |
| Home Farm | T Whitney | Double Fore | 6,232 | 30 | 15 | 3 | 4 | 8 | 6 |
| Hope Cottage | P & S Phillips | End Split | 21,013 | 52 | 102 | 5 | 4 | 2 | 23 |
| Horseshoe Bay | P & M Goss | End Double Swallow | 5,314 | 0 | 0 | 7 | 9 | 15 | 49 |
| Kingsford Valley | T & S McPhee | Back Bayonet | 7,917 | 0 | 0 | 2 | 2 | 0 | 5 |
| Long Island | Neil Watson | Fore Square | 8,750 | 0 | 0 | 2 | 4 | 9 | 10 |
| Lorenzo Group | J & M Clarke | End Square | 17,287 | 12 | 0 | 5 | 8 | 0 | 0 |
| Moss Side | D & M Minnell | End Split | 9,542 | 0 | 0 | 3 | 8 | 15 | 27 |
| Mount Kent | Daniela Whitney | Fore Bayonet | 8,530 | 0 | 0 | 2 | 4 | 0 | 49 |
| Murrell | A & L Lowe | End Fork | 10,000 | 0 | 0 | 4 | 5 | 6 | 31 |
| Newans Station | J Newell | Back Bayonet | 2,904 | 0 | 0 | 0 | 0 | 0 | 20 |
| North Arm | Falkland Islands Landholdings | Double End Swallow | 115,338 | 31 | 16 | 15 | 27 | 11 | 188 |
| Port Louis | P & M Gilding | End Fork | 17,578 | 0 | 0 | 7 | 6 | 50 | 59 |
| Port Sussex | R & T Stevens | End Fork | 5,574 | 0 | 0 | 2 | 9 | 8 | 43 |
| Race Point | J & M Jones | Double Swallow | 21,689 | 0 | 8 | 3 | 5 | 17 | 26 |
| Rincon Grande | Estate H J Pitaluga | End Split | 10,016 | 0 | 90 | 4 | 5 | 49 | 13 |
| Riverside | K Dobbys | Fore Halfpenny | 4,108 | 0 | 0 | 0 | 0 | 0 | 0 |
| Riverview | J Bagley | End Square | 14,164 | 0 | 0 | 4 | 2 | 0 | 19 |
| Rodeo | M Triggs | Front Square | 6,984 | 0 | 0 | 0 | 0 | 5 | 0 |
| Saladero | Falkland Islands Government | Double Forebit | 2,843 | 0 | 36 | 4 | 5 | 0 | 16 |
| Sand Bay | FIMCo | 0 | 109 | 0 | 0 | 0 | 0 | 0 | 0 |
| Smylies | Cantray Ltd | Fore Bayonet | 11,938 | 0 | 0 | 3 | 10 | 19 | 26 |
| Swan Inlet | Swan Inlet Ltd | Fore Split | 273 | 0 | 0 | 2 | 1 | 3 | 7 |
| Wineglass Station | Gilberto Castro | Double Forebit | 9,308 | 0 | 0 | 0 | 0 | 0 | 0 |
| Wreck Point | G & D Dickson | Back Square | 4,654 | 0 | 0 | 2 | 5 | 13 | 16 |
| TOTALS | | | 607,517 | 134 | 389 | 160 | 230 | 307 | 1,133 |

TOTAL = 39.

7 9 15 7
no pop. no dogs no horses no poultry

Why is there no lambing % for Rodeo - but 334 lambs marked.

| EAST | RAMS | | MATURE EWES | | MATURE WETHERS | SHEARLINGS | | HOGGETS | | CAST SHEEP | TOTAL SHEEP ON FARM AT 31.05.2012 |
|--------------------|-----------|--------|-------------|----------|----------------|--------------|--------|---------|--------|------------|-----------------------------------|
| | FARM NAME | MATURE | HOGGETS | BREEDING | | NOT BREEDING | EWES | WETHERS | EWES | | |
| Belonga-us Station | 14 | 0 | 281 | 0 | 8 | 0 | 0 | 1 | 8 | 0 | 312 |
| Berkley Sound | 70 | 12 | 3450 | 0 | 2710 | 980 | 680 | 1148 | 1046 | 0 | 10096 |
| Blue Beach | 63 | 21 | 2132 | 300 | 642 | 612 | 256 | 720 | 619 | 0 | 5365 |
| Bluff Cove | 23 | 7 | 832 | 136 | 761 | 256 | 199 | 293 | 255 | 0 | 2762 |
| Brookfield | 27 | 19 | 585 | 158 | 757 | 212 | 148 | 144 | 132 | 0 | 2182 |
| Cape Dolphin | 30 | 14 | 1433 | 0 | 12 | 501 | 0 | 512 | 73 | 0 | 2575 |
| Corriedale | 45 | 10 | 760 | 0 | 446 | 146 | 134 | 296 | 270 | 0 | 2107 |
| Elephant Beach | 45 | 77 | 1839 | 0 | 0 | 580 | 10 | 687 | 157 | 0 | 3395 |
| Estancia | 18 | 0 | 521 | 9 | 1357 | 167 | 121 | 137 | 87 | 130 | 2547 |
| Evelyn Station | 92 | 17 | 1618 | 120 | 921 | 372 | 276 | 358 | 388 | 0 | 4162 |
| Fitzroy | 221 | 40 | 8119 | 0 | 93 | 1875 | 28 | 2079 | 141 | 0 | 12596 |
| Gibraltar Station | 120 | 28 | 1657 | 1810 | 3469 | 711 | 704 | 713 | 590 | 0 | 9802 |
| Goose Green | 1106 | 292 | 33644 | 623 | 12803 | 10048 | 4402 | 11045 | 5353 | 0 | 79316 |
| Greenfield | 9 | 1 | 293 | 0 | 6 | 0 | 10 | 13 | 0 | 0 | 332 |
| Head of the Bay | 38 | 0 | 1200 | 34 | 430 | 419 | 350 | 530 | 363 | 0 | 3364 |
| Home Farm | 21 | 7 | 1656 | 30 | 9 | 0 | 4 | 312 | 220 | 0 | 2259 |
| Hope Cottage | 123 | 32 | 4537 | 162 | 401 | 1120 | 0 | 1088 | 890 | 0 | 8353 |
| Horseshoe Bay | 69 | 8 | 1561 | 0 | 1434 | 256 | 299 | 327 | 206 | 298 | 4458 |
| Kingsford Valley | 84 | 17 | 1922 | 0 | 11 | 280 | 25 | 626 | 467 | 0 | 3432 |
| Long Island | 57 | 20 | 834 | 45 | 923 | 141 | 121 | 171 | 131 | 0 | 2443 |
| Lorenzo Group | 53 | 4 | 1626 | 0 | 1113 | 391 | 376 | 572 | 513 | 0 | 4648 |
| Moss Side | 60 | 0 | 1730 | 75 | 1689 | 563 | 432 | 661 | 518 | 0 | 5728 |
| Mount Kent | 31 | 1 | 348 | 48 | 299 | 104 | 73 | 124 | 97 | 0 | 1125 |
| Murrell | 32 | 0 | 876 | 0 | 1093 | 275 | 215 | 310 | 302 | 0 | 3103 |
| Newans Station | 6 | 0 | 180 | 0 | 3 | 28 | 15 | 9 | 0 | 0 | 241 |
| North Arm | 740 | 250 | 25362 | 0 | 5858 | 6365 | 3767 | 6998 | 5471 | 0 | 54811 |
| Port Louis | 139 | 32 | 4443 | 148 | 483 | 1016 | 503 | 895 | 474 | 0 | 8133 |
| Port Sussex | 69 | 27 | 2104 | 0 | 193 | 715 | 517 | 686 | 631 | 0 | 4942 |
| Race Point | 60 | 0 | 1917 | 0 | 1815 | 550 | 513 | 720 | 673 | 0 | 6248 |
| Rincon Grande | 76 | 13 | 2687 | 0 | 1005 | 812 | 669 | 985 | 821 | 0 | 7068 |
| Riverside | 18 | 0 | 397 | 22 | 384 | 124 | 90 | 130 | 101 | 0 | 1266 |
| Riverview | 53 | 35 | 1083 | 100 | 1219 | 151 | 231 | 283 | 194 | 0 | 3349 |
| Rodeo | 80 | 7 | 973 | 0 | 435 | 50 | 70 | 211 | 68 | 0 | 1894 |
| Saladero | 27 | 253 | 1025 | 0 | 0 | 20 | 36 | 297 | 0 | 0 | 1658 |
| Sand Bay | 0 | 0 | 0 | 0 | 90 | 0 | 0 | 0 | 0 | 0 | 90 |
| Smylies | 140 | 33 | 2690 | 0 | 1872 | 943 | 474 | 739 | 639 | 0 | 7530 |
| Swan Inlet | 10 | 0 | 224 | 19 | 0 | 1 | 0 | 37 | 0 | 0 | 291 |
| Wineglass Station | 54 | 0 | 1920 | 0 | 215 | 175 | 115 | 250 | 140 | 0 | 2869 |
| Wreck Point | 55 | 4 | 1146 | 50 | 893 | 368 | 256 | 374 | 333 | 0 | 3479 |
| TOTALS | 3,978 | 1,281 | 119,605 | 3,889 | 45,852 | 31,327 | 16,119 | 35,481 | 22,371 | 428 | 280,331 |

| LAMB MARKING | | | Ewes over 18 months 2011 | Ewes over 18 months 2012 | Reproductive Efficiency % | Estimated Overall Sheep Death Rate % |
|--------------------|--------------|----------------|--------------------------|--------------------------|---------------------------|--------------------------------------|
| EWES MATED IN 2011 | LAMBS MARKED | Lamb Marking % | | | | |
| 281 | 226 | 80.4 | 434 | 281 | 52.1 | 25.7 |
| 3448 | 2302 | 66.8 | 4,946 | 4,430 | 46.5 | 3.6 |
| 2332 | 1410 | 60.5 | 2,958 | 3,044 | 47.7 | 6.5 |
| 812 | 619 | 76.2 | 1,541 | 1,224 | 40.2 | 17.8 |
| 625 | 307 | 49.1 | 976 | 955 | 31.5 | 17.0 |
| 1663 | 948 | 57.0 | 2,126 | 1,934 | 44.6 | 9.6 |
| 627 | 591 | 94.3 | 831 | 906 | 71.1 | 13.7 |
| 2086 | 1510 | 72.4 | 2,560 | 2,419 | 59.0 | 13.9 |
| 631 | 255 | 40.4 | 716 | 697 | 35.6 | 10.2 |
| 1606 | 801 | 49.9 | 1,982 | 2,110 | 40.4 | 15.3 |
| 8119 | 5315 | 65.5 | 10,497 | 9,994 | 50.6 | 12.9 |
| 1613 | 1481 | 91.8 | 4,181 | 4,178 | 35.4 | 6.8 |
| 34245 | 22306 | 65.1 | 42,598 | 44,315 | 52.4 | 11.4 |
| 200 | 57 | 28.5 | 200 | 293 | 28.5 | 13.3 |
| 1342 | 995 | 74.1 | 1,818 | 1,653 | 54.7 | 6.8 |
| 1401 | 756 | 54.0 | 1,656 | 1,686 | 45.7 | 0.6 |
| 4706 | 2635 | 56.0 | 6,108 | 5,819 | 43.1 | 17.6 |
| 1550 | 570 | 36.8 | 2,090 | 1,817 | 27.3 | 6.7 |
| 2093 | 1470 | 70.2 | 2,360 | 2,202 | 62.3 | 20.0 |
| 750 | 322 | 42.9 | 837 | 1,020 | 38.5 | N/A |
| 1570 | 1085 | 69.1 | 2,311 | 2,017 | 46.9 | 12.5 |
| 1670 | 1273 | 76.2 | 2,130 | 2,368 | 59.8 | 14.1 |
| 348 | 232 | 66.7 | 467 | 500 | 49.7 | 23.9 |
| 876 | 612 | 69.9 | 1,191 | 1,151 | 51.4 | 12.3 |
| 180 | 109 | 60.6 | 213 | 208 | 51.2 | 13.0 |
| 27121 | 17791 | 65.6 | 33,554 | 31,727 | 53.0 | 10.7 |
| 3118 | 2059 | 66.0 | 3,395 | 5,607 | 60.6 | N/A |
| 2139 | 1344 | 62.8 | 2,800 | 2,819 | 48.0 | 8.5 |
| 2109 | 1572 | 74.5 | 2,704 | 2,467 | 58.1 | 7.1 |
| 2738 | 1996 | 72.9 | 3,746 | 3,499 | 53.3 | 11.4 |
| 397 | 220 | 55.4 | 610 | 543 | 36.1 | 16.8 |
| 906 | 512 | 56.5 | 1,298 | 1,334 | 39.4 | 4.5 |
| 0 | 334 | N/A | 950 | 1,023 | 35.2 | 25.8 |
| 963 | 580 | 60.2 | 1,247 | 1,045 | 46.5 | 1.4 |
| 0 | 0 | N/A | N/A | N/A | N/A | N/A |
| 2690 | 1766 | 65.7 | 3,136 | 3,633 | 56.3 | 2.5 |
| 236 | 219 | 92.8 | 240 | 244 | 91.3 | 0.0 |
| 1920 | 547 | 28.5 | 1,920 | 2,095 | 28.5 | 17.1 |
| 1146 | 739 | 64.5 | 1,474 | 1,564 | 50.1 | 2.9 |
| 120,257 | 77,866 | 64.7 | 154,801 | 154,821 | 48.0 | 10.4 |

Note: 1 ~ Reproductive Efficiency % - lambs born as % of all ewes over 18 months of age at time of mating
 2 ~ Estimated overall sheep death rate % = unexplained sheep population change 2010 to 2011 = assumed death rate

TOTAL = 39.

10%
60%

22 > 10%

| EAST FARM NAME | WOOL CLIP (kg's) | SHEEP SHORN | | | Average Fleece Weight (kgs) | Average Greasy wool (kgs) per ha |
|--------------------|---------------------|---------------|----------------|----------------|-----------------------------------|--|
| | | HOGGETS | OTHERS | TOTAL | | |
| Belonga-us Station | 1,492 | 9 | 379 | 388 | 3.85 | 1.98 |
| Berkley Sound | 35,992 | 1901 | 7831 | 9732 | 3.70 | 1.64 |
| Blue Beach | 19,769 | 1568 | 3912 | 5480 | 3.61 | 2.84 |
| Bluff Cove | 10,800 | 476 | 2580 | 3056 | 3.53 | 0.78 |
| Brookfield | 10,287 | 360 | 1876 | 2236 | 4.60 | 2.55 |
| Cape Dolphin | 0 | 821 | 1987 | 2808 | 0.00 | 0.00 |
| Corriedale | 8,218 | 410 | 1228 | 1638 | 5.02 | 2.55 |
| Elephant Beach | 11,841 | 871 | 2555 | 3426 | 3.46 | 1.41 |
| Estancia | 9,730 | 324 | 2027 | 2351 | 4.14 | 1.85 |
| Evelyn Station | 11,535 | 710 | 2795 | 3505 | 3.29 | 1.03 |
| Fitzroy | 38,388 | 1737 | 9112 | 10849 | 3.54 | 1.41 |
| Gibraltar Station | 40,678 | 1414 | 8036 | 9450 | 4.30 | 1.93 |
| Goose Green | 258,913 | 17209 | 57138 | 74347 | 3.48 | 1.69 |
| Greenfield | 1,220 | 23 | 157 | 180 | 6.78 | 1.64 |
| Head of the Bay | 11,844 | 815 | 2633 | 3448 | 3.44 | 3.58 |
| Home Farm | 6,652 | 559 | 1537 | 2096 | 3.17 | 1.07 |
| Hope Cottage | 30,254 | 2561 | 6447 | 9008 | 3.36 | 1.44 |
| Horseshoe Bay | 16,062 | 733 | 3569 | 4302 | 3.73 | 3.02 |
| Kingsford Valley | 11,960 | 946 | 2513 | 3459 | 3.46 | 1.51 |
| Long Island | 8,699 | 306 | 2121 | 2427 | 3.58 | 0.99 |
| Lorenzo Group | 16,717 | 838 | 3107 | 3945 | 4.24 | 0.69 |
| Moss Side | 25,424 | 1007 | 4257 | 5264 | 4.83 | 2.66 |
| Mount Kent | 6,640 | 186 | 1360 | 1546 | 4.29 | 0.78 |
| Murrell | 11,886 | 530 | 2265 | 2795 | 4.25 | 1.19 |
| Newans Station | N/A | 46 | 188 | 234 | N/A | N/A |
| North Arm | 183,140 | 11452 | 39617 | 51069 | 3.59 | 1.59 |
| Port Louis | 20,785 | 1605 | 3985 | 5590 | 3.72 | 1.18 |
| Port Sussex | 16,580 | 1332 | 3482 | 4814 | 3.44 | 2.97 |
| Race Point | 28,213 | 1195 | 4960 | 6155 | 4.58 | 1.30 |
| Rincon Grande | 23,432 | 1838 | 5170 | 7008 | 3.34 | 2.34 |
| Riverside | 3,554 | 208 | 1013 | 1221 | 2.91 | 0.87 |
| Riverview | 12,727 | 382 | 2651 | 3033 | 4.20 | 0.90 |
| Rodeo | 7,287 | 279 | 1615 | 1894 | 3.85 | 1.04 |
| Saladero | 4,212 | 395 | 597 | 992 | 4.25 | 1.48 |
| Sand Bay | N/A | 0 | 0 | 0 | N/A | N/A |
| Smylies | 26,555 | 1417 | 5011 | 6428 | 4.13 | 2.22 |
| Swan Inlet | 1,331 | 40 | 240 | 280 | 4.75 | 4.88 |
| Wineglass Station | 6,955 | 290 | 1746 | 2036 | 3.42 | 0.75 |
| Wreck Point | 11,626 | 677 | 2443 | 3120 | 3.73 | 2.50 |
| TOTALS | 951,398 | 57,470 | 204,140 | 261,610 | 3.64 | 1.57 |

| STOCK MOVEMENTS (DISPOSAL AND ACQUISITION) | | | | | | | | | | | | | |
|--|---------------|---------------|-------------------|------------------------------|------------|------------|--------------------|----------------------------|-----------|------------|------------------|--|--|
| SHEEP TO THE ABATTOIR | OTHERS | TOTAL | SHEEP ACQUIRED | CATTLE TO THE ABATTOIR | OTHERS | TOTAL | CATTLE ACQUIRED | PIGS TO THE ABATTOIR | OTHERS | TOTAL | PIGS ACQUIRED | | |
| 268 | 27 | 295 | 0 | 0 | 0 | 0 | 0 | 0 | 0 | 0 | 0 | | |
| 1031 | 682 | 1713 | 30 | 6 | 5 | 11 | 2 | 0 | 0 | 0 | 0 | | |
| 1080 | 205 | 1285 | 3 | 18 | 5 | 23 | 0 | 0 | 0 | 0 | 0 | | |
| 0 | 280 | 280 | 0 | 0 | 2 | 2 | 0 | 0 | 0 | 0 | 0 | | |
| 0 | 180 | 180 | 142 | 0 | 3 | 3 | 0 | 0 | 8 | 8 | 0 | | |
| 1038 | 180 | 1218 | 30 | 16 | 0 | 16 | 2 | 0 | 0 | 0 | 0 | | |
| 0 | 75 | 75 | 0 | 0 | 0 | 0 | 0 | 0 | 0 | 0 | 0 | | |
| 884 | 245 | 1129 | 0 | 24 | 5 | 29 | 55 | 0 | 0 | 0 | 0 | | |
| 160 | 463 | 623 | 569 | 10 | 2 | 12 | 0 | 0 | 0 | 0 | 0 | | |
| 0 | 178 | 178 | 329 | 0 | 0 | 0 | 0 | 0 | 0 | 0 | 0 | | |
| 3722 | 6 | 3728 | 0 | 0 | 6 | 6 | 0 | 0 | 0 | 0 | 0 | | |
| 541 | 254 | 795 | 0 | 0 | 0 | 0 | 0 | 0 | 0 | 0 | 0 | | |
| 10735 | 2146 | 12881 | 289 | 31 | 26 | 57 | 3 | 0 | 0 | 0 | 0 | | |
| 0 | 12 | 12 | 132 | 0 | 0 | 0 | 0 | 0 | 0 | 0 | 0 | | |
| 572 | 478 | 1050 | 14 | 8 | 2 | 10 | 0 | 0 | 0 | 0 | 0 | | |
| 510 | 94 | 604 | 7 | 32 | 3 | 35 | 0 | 0 | 0 | 0 | 0 | | |
| 1824 | 464 | 2288 | 3 | 68 | 6 | 74 | 17 | 6 | 6 | 12 | 6 | | |
| 71 | 340 | 411 | 5 | 4 | 1 | 5 | 0 | 0 | 0 | 0 | 0 | | |
| 683 | 128 | 811 | 0 | 0 | 0 | 0 | 0 | 0 | 0 | 0 | 0 | | |
| 0 | 78 | 78 | 0 | 0 | 2 | 2 | 0 | 0 | 0 | 0 | 0 | | |
| 532 | 219 | 751 | 22 | 18 | 4 | 22 | 0 | 3 | 0 | 3 | 2 | | |
| 0 | 492 | 492 | 40 | 2 | 6 | 8 | 0 | 0 | 0 | 0 | 0 | | |
| 0 | 714 | 714 | 300 | 0 | 0 | 0 | 0 | 0 | 0 | 0 | 0 | | |
| 0 | 156 | 156 | 0 | 0 | 4 | 4 | 0 | 0 | 0 | 0 | 0 | | |
| 80 | 22 | 102 | 0 | 24 | 0 | 24 | 9 | 0 | 0 | 0 | 0 | | |
| 8167 | 3833 | 12000 | 3 | 59 | 9 | 68 | 2 | 0 | 0 | 0 | 0 | | |
| 632 | 309 | 941 | 2135 | 9 | 10 | 19 | 0 | 0 | 0 | 0 | 0 | | |
| 470 | 931 | 1401 | 14 | 0 | 0 | 0 | 0 | 0 | 0 | 0 | 0 | | |
| 1039 | 120 | 1159 | 21 | 7 | 0 | 7 | 0 | 1 | 0 | 1 | 0 | | |
| 780 | 410 | 1190 | 0 | 0 | 20 | 20 | 0 | 0 | 0 | 0 | 0 | | |
| 0 | 25 | 25 | 0 | 0 | 0 | 0 | 0 | 0 | 0 | 0 | 0 | | |
| 166 | 45 | 211 | 0 | 0 | 2 | 2 | 0 | 92 | 0 | 92 | 0 | | |
| 129 | 22 | 151 | 0 | 0 | 0 | 0 | 0 | 0 | 0 | 0 | 0 | | |
| 41 | 646 | 687 | 280 | 5 | 13 | 18 | 1 | 0 | 0 | 0 | 0 | | |
| 48728 | 0 | 48728 | 48574 | 514 | 0 | 514 | 514 | 166 | 0 | 166 | 135 | | |
| 336 | 331 | 667 | 0 | 6 | 5 | 11 | 1 | 0 | 0 | 0 | 0 | | |
| 156 | 81 | 237 | 19 | 2 | 4 | 6 | 11 | 57 | 4 | 61 | 0 | | |
| 724 | 0 | 724 | 1406 | 0 | 0 | 0 | 0 | 0 | 0 | 0 | 0 | | |
| 187 | 243 | 430 | 4 | 0 | 5 | 5 | 0 | 0 | 0 | 0 | 0 | | |
| 36,558 | 15,114 | 51,672 | 5,797 | 349 | 150 | 499 | 103 | 159 | 18 | 177 | 8 | | |

| WEST FARM NAME | OWNER | EAR MARK | HECTARES | | | FARM POPULATION | DOGS | HORSES | POULTRY |
|-----------------------|------------------------|-----------------------|----------------|--|---------------|-----------------|------------|-----------|------------|
| | | | TOTAL FARM | PERENNIAL PASTURE sown in last 12 months | ANNUAL FORAGE | | | | |
| Albemarle Station | P Berntsen | Fore Fork | 16,225 | 0 | 0 | 2 | 3 | 10 | 8 |
| Bold Cove | R.Evans & S.Sinclair | Fore Square | 5,252 | 0 | 0 | 2 | 2 | 11 | 15 |
| Boundary | B K Betts | Back Bayonet | 661 | 0 | 0 | 1 | 0 | 0 | 0 |
| Coast Ridge | N. Knight | End Square | 12,539 | 31 | 14 | 3 | 1 | 3 | 0 |
| Crooked Inlet | D Donnelly | Half Penny | 5,714 | 0 | 0 | 2 | 4 | 13 | 13 |
| Doyle | R. Evans & S. Sinclair | T Fore Bit | 11,200 | 0 | 0 | 0 | 0 | 2 | 0 |
| Dunbar | Delignieres | End Fork | 12,856 | 0 | 0 | 4 | 5 | 3 | 5 |
| Dunnose Head | D & R Wilkingson | Back Bayonet | 6,478 | 0 | 0 | 1 | 1 | 3 | 0 |
| Fern Ridge | K.Marsh | Fore Half Penny | 4,516 | 30 | 30 | 3 | 0 | 0 | 0 |
| Green Hill | CSF Company Ltd | End Double Swallow | 36,304 | 0 | 0 | 4 | 0 | 0 | 10 |
| Harps | K & J McKay | End Square | 20,379 | 0 | 0 | 4 | 0 | 0 | 0 |
| Lake Sullivan | R & N Edwards | End Fork | 11,667 | 0 | 0 | 2 | 3 | 0 | 14 |
| Lakelands | R P Marsh | Fore Square | 9,068 | 0 | 0 | 3 | 0 | 0 | 12 |
| Leicester Creek | J Knight | Double Swallow | 13,169 | 18 | 10 | 0 | 4 | 0 | 0 |
| Main Point | I & S Hansen | Fore-Half Penny | 6,949 | 0 | 0 | 2 | 19 | 4 | 128 |
| Many Branch | W & S Pole-Evans | End Square | 4,455 | 0 | 0 | 2 | 2 | 0 | 4 |
| Peaks | Tony & Susan Hirtle | Fork "Turtles" Leader | 8,687 | 0 | 0 | 2 | 10 | 3 | 54 |
| Philomel | G & D Marsh | Double Fore Bit | 14,574 | 0 | 0 | 3 | 0 | 0 | 34 |
| Pickthorne | S & S Bonner | End Double Swallow | 4,775 | 0 | 0 | 0 | 0 | 2 | 0 |
| Port Edgar | M & M ALAZIA | Back Square | 15,948 | 0 | 0 | 4 | 7 | 2 | 10 |
| Port Howard | Lee Bros | End Fork | 84,987 | 0 | 5.5 | 27 | 28 | 4 | 128 |
| Port North | R & J McGhie | T - Fore Bit | 6,510 | 0 | 0 | 6 | 0 | 2 | 23 |
| Port Stephens | P & A Robertson | Double Swallow | 22,978 | 6 | 0 | 4 | 7 | 6 | 19 |
| Rincon Ridge | L.Marsh & S.Marsh | Fore Half Penny | 13,125 | 20 | 0 | 5 | 13 | 0 | 37 |
| Rum Station | Reuben Harwood | Back Bayonet | 3,000 | 0 | 0 | 0 | 0 | 0 | 0 |
| Shallow Bay | P & D Peck | Fore Bayonet | 5,020 | 38 | 0 | 2 | 8 | 11 | 6 |
| Shallow Harbour | A. M. Marsh | End Fork | 8,057 | 15 | 12 | 3 | 0 | 0 | 39 |
| Sheffield | I Berntsen & D Hoy | End Square | 5,597 | 0 | 0 | 4 | 0 | 0 | 31 |
| South Harbour | M & D Evans | Fore Square | 7,541 | 0 | 0 | 0 | 0 | 3 | 0 |
| Spring Point | M & D Evans | Fore Square | 7,649 | 0 | 0 | 6 | 0 | 6 | 54 |
| Stoney Ridge | J M McGhie & J Hill | Fore Bayonet | 19,000 | 0 | 0 | 0 | 0 | 2 | 0 |
| Teal River | F McKay | Front Square | 10,312 | 0 | 0 | 2 | 6 | 0 | 13 |
| West Lagoons | P & C Nightingale | Double Swallow | 6,961 | 0 | 0 | 2 | 5 | 1 | 0 |
| Westley | T Hobman & P McKay | Front Fork | 6,657 | 0 | 0 | 3 | 8 | 2 | 15 |
| White Rock | Rodney Lee | - | 2,000 | 0 | 0 | 0 | 0 | 0 | 0 |
| TOTALS | | | 430,810 | 158 | 71 | 108 | 136 | 93 | 672 |

TOTAL = 35

13
no dogs

15
no horses

13
no poultry

| WEST | RAMS | | MATURE EWES | | MATURE WETHERS | SHEARLINGS | | HOGGETS | | TOTAL SHEEP ON FARM AT 31.05.2012 | LAMB MARKING | | | Ewes over 18 months 2011 | Ewes over 18 months 2012 | Reproductive Efficiency % | Estimated Overall Sheep Death Rate % |
|-------------------|--------------|------------|---------------|--------------|----------------|---------------|---------------|---------------|---------------|-----------------------------------|---------------|--------------------|--------------|--------------------------|--------------------------|---------------------------|--------------------------------------|
| | FARM NAME | MATURE | HOGGETS | BREEDING | | NOT BREEDING | EWES | WETHERS | EWES | | WETHERS | EWES MATED IN 2011 | LAMBS MARKED | | | | |
| Albemarle Station | 122 | 0 | 1853 | 0 | 2329 | 345 | 202 | 563 | 462 | 5876 | 2004 | 1082 | 54.0 | 2,286 | 2,198 | 47.3 | 8.2 |
| Bold Cove | 45 | 38 | 1118 | 34 | 10 | 157 | 23 | 377 | 121 | 1923 | 1114 | 906 | 81.3 | 1,264 | 1,309 | 71.7 | 9.8 |
| Boundary | 12 | 9 | 177 | 0 | 13 | 0 | 0 | 10 | 1 | 222 | 187 | 127 | 67.9 | 175 | 177 | N/A | N/A |
| Coast Ridge | 63 | 40 | 1879 | 83 | 1961 | 473 | 378 | 530 | 448 | 5855 | 2018 | 1007 | 49.9 | 2,403 | 2,435 | 41.9 | 13.1 |
| Crooked Inlet | 42 | 8 | 906 | 0 | 735 | 291 | 296 | 346 | 331 | 2955 | 902 | 685 | 75.9 | 1,103 | 1,197 | 62.1 | 14.2 |
| Doyle | 0 | 0 | 0 | 607 | 621 | 249 | 236 | 396 | 324 | 2433 | 895 | 750 | 83.8 | 1,349 | 856 | 55.6 | 9.0 |
| Dunbar | 43 | 1 | 1500 | 50 | 1250 | 505 | 254 | 461 | 361 | 4425 | 1400 | 941 | 67.2 | 2,015 | 2,055 | 46.7 | 1.8 |
| Dunnose Head | 41 | 0 | 976 | 0 | 937 | 320 | 320 | 280 | 288 | 3162 | 976 | 568 | 58.2 | 1,373 | 1,296 | 41.4 | 13.6 |
| Fern Ridge | 33 | 0 | 804 | 0 | 680 | 232 | 180 | 317 | 248 | 2494 | 768 | 565 | 73.6 | 919 | 1,036 | 61.5 | 2.4 |
| Green Hill | 77 | 20 | 3844 | 0 | 4045 | 878 | 615 | 713 | 681 | 10873 | 3168 | 1605 | 50.7 | 4,644 | 4,722 | 34.6 | 8.5 |
| Harps | 37 | 2 | 2383 | 0 | 1033 | 592 | 108 | 560 | 301 | 5016 | 1920 | 1102 | 57.4 | 2,981 | 2,975 | 37.0 | 12.7 |
| Lake Sullivan | 54 | 0 | 2051 | 470 | 2143 | 489 | 488 | 540 | 488 | 6723 | 2051 | 1028 | 50.1 | 2,663 | 3,010 | 38.6 | 12.9 |
| Lakelands | 51 | 12 | 1734 | 200 | 1700 | 0 | 290 | 300 | 272 | 4559 | 1355 | 626 | 46.2 | 2,153 | 1,934 | 29.1 | 11.8 |
| Leicester Creek | 44 | 0 | 1071 | 0 | 1200 | 239 | 239 | 324 | 267 | 3384 | 1149 | 598 | 52.0 | 1,337 | 1,310 | 44.7 | 9.4 |
| Main Point | 76 | 0 | 1230 | 115 | 997 | 443 | 478 | 469 | 387 | 4195 | 1448 | 856 | 59.1 | 1,741 | 1,788 | 49.2 | 14.5 |
| Many Branch | 0 | 0 | 863 | 0 | 1042 | 282 | 224 | 328 | 270 | 3009 | 1023 | 633 | 61.9 | 1,260 | 1,145 | 50.2 | 10.4 |
| Peaks | 25 | 0 | 905 | 535 | 2143 | 407 | 728 | 443 | 390 | 5576 | 1167 | 901 | 77.2 | 2,604 | 1,847 | 34.6 | 12.0 |
| Philomel | 77 | 0 | 2335 | 0 | 2281 | 650 | 618 | 655 | 577 | 7193 | 2268 | 1215 | 53.6 | 2,794 | 2,985 | 43.5 | 11.3 |
| Pickthorne | 19 | 3 | 441 | 0 | 448 | 126 | 109 | 101 | 81 | 1328 | 494 | 207 | 41.9 | 568 | 567 | 36.4 | 10.9 |
| Port Edgar | 60 | 16 | 1800 | 0 | 1902 | 650 | 612 | 638 | 630 | 6308 | 1804 | 1375 | 76.2 | 2,375 | 2,450 | 57.9 | 9.0 |
| Port Howard | 385 | 94 | 14,221 | 411 | 9560 | 3632 | 3085 | 4440 | 3632 | 39460 | 14118 | 9022 | 63.9 | 17,653 | 18,264 | 51.1 | 10.1 |
| Port North | 40 | 0 | 1605 | 354 | 1124 | 508 | 429 | 263 | 279 | 4602 | 1605 | 960 | 59.8 | 2,412 | 2,467 | 39.8 | 10.8 |
| Port Stephens | 90 | 79 | 3449 | 0 | 2698 | 1085 | 836 | 815 | 765 | 9817 | 3638 | 1772 | 48.7 | 4,225 | 4,534 | 41.9 | 4.7 |
| Rincon Ridge | 85 | 55 | 2667 | 86 | 2259 | 855 | 745 | 927 | 701 | 8380 | 2505 | 1740 | 69.5 | 3,370 | 3,608 | 51.6 | 11.8 |
| Rum Station | 5 | 0 | 183 | 248 | 40 | 103 | 98 | 66 | 61 | 804 | 255 | 127 | 49.8 | 567 | 534 | 22.4 | 13.6 |
| Shallow Bay | 50 | 13 | 1155 | 0 | 1171 | 320 | 300 | 297 | 194 | 3500 | 1271 | 505 | 39.7 | 1,495 | 1,475 | 33.8 | 13.7 |
| Shallow Harbour | 41 | 0 | 1100 | 53 | 842 | 425 | 200 | 430 | 340 | 3431 | 1213 | 809 | 66.7 | 1,512 | 1,578 | 53.5 | 6.1 |
| Sheffield | 37 | 16 | 1231 | 0 | 742 | 234 | 221 | 325 | 302 | 3108 | 1048 | 729 | 69.6 | 1,389 | 1,465 | 52.5 | 10.1 |
| South Harbour | 5 | 0 | 300 | 687 | 1874 | 269 | 357 | 10 | 267 | 3769 | 60 | 50 | 83.3 | 891 | 1,256 | 5.6 | N/A |
| Spring Point | 10 | 0 | 1200 | 0 | 66 | 433 | 0 | 600 | 0 | 2309 | 1800 | 1171 | 65.1 | 2,576 | 1,633 | 45.5 | N/A |
| Stoney Ridge | 33 | 4 | 949 | 0 | 867 | 229 | 223 | 252 | 174 | 2731 | 858 | 430 | 50.1 | 1,428 | 1,178 | 30.1 | 19.9 |
| Teal River | 26 | 18 | 910 | 529 | 1100 | 304 | 257 | 351 | 235 | 3730 | 1014 | 610 | 60.2 | 1,697 | 1,743 | 35.9 | 7.8 |
| West Lagoons | 23 | 52 | 1305 | 0 | 440 | 205 | 228 | 450 | 340 | 3043 | 1286 | 920 | 71.5 | 1,587 | 1,510 | 58.0 | 7.0 |
| Westley | 25 | 13 | 825 | 0 | 800 | 235 | 148 | 242 | 203 | 2491 | 825 | 486 | 58.9 | 934 | 1,060 | 52.0 | 12.2 |
| White Rock | 0 | 0 | 0 | 0 | 0 | 0 | 0 | 0 | 0 | 0 | 0 | 0 | N/A | N/A | N/A | N/A | N/A |
| TOTALS | 1,776 | 493 | 58,970 | 4,462 | 51,053 | 16,165 | 13,525 | 17,819 | 14,421 | 178,684 | 59,607 | 36,108 | 60.6 | 79,743 | 79,597 | 44.2 | 10.4 |

Total = 35

Note: 1 ~ Reproductive Efficiency % - lambs born as % of all ewes over 18 months of age at time of mating

2 ~ Estimated overall sheep death rate % = unexplained sheep population change 2011 to 2012 = assumed death rate

17 < 60%

18 > 10%

| WEST FARM NAME | WOOL CLIP (kg's) | SHEEP SHORN | | | Average Fleece Weight (kgs) | Average Greasy wool (kgs) per ha |
|-------------------|---------------------|---------------|----------------|----------------|--------------------------------------|---|
| | | HOGGETS | OTHERS | TOTAL | | |
| Albemarle Station | 20,288 | 1025 | 4851 | 5876 | 3.45 | 1.25 |
| Bold Cove | 7,558 | 243 | 1480 | 1723 | 4.39 | 1.44 |
| Boundary | 417 | 58 | 185 | 243 | 1.72 | 0.63 |
| Coast Ridge | 22,626 | 869 | 3985 | 4854 | 4.66 | 1.80 |
| Crooked Inlet | 8,970 | 652 | 2090 | 2742 | 3.27 | 1.57 |
| Doyle | 11,771 | 535 | 2151 | 2686 | 4.38 | 1.05 |
| Dunbar | 14,660 | 935 | 3376 | 4311 | 3.40 | 1.14 |
| Dunnose Head | 10,440 | 648 | 2113 | 2761 | 3.78 | 1.61 |
| Fern Ridge | 7,232 | 412 | 1647 | 2059 | 3.51 | 1.60 |
| Green Hill | 40,162 | 1519 | 8565 | 10084 | 3.98 | 1.11 |
| Harps | 14,331 | 703 | 3494 | 4197 | 3.41 | 0.70 |
| Lake Sullivan | 21,138 | 1007 | 4541 | 5548 | 3.81 | 1.81 |
| Lakelands | 20,054 | 572 | 3615 | 4187 | 4.79 | 2.21 |
| Leicester Creek | 10,741 | 478 | 2622 | 3100 | 3.46 | 0.82 |
| Main Point | 15,893 | 911 | 2917 | 3828 | 4.15 | 2.29 |
| Many Branch | 13,299 | 540 | 2347 | 2887 | 4.61 | 2.99 |
| Peaks | 22,630 | 824 | 4692 | 5516 | 4.10 | 2.61 |
| Philomel | 28,773 | 1268 | 5648 | 6916 | 4.16 | 1.97 |
| Pickthorne | 4,859 | 244 | 975 | 1219 | 3.99 | 1.02 |
| Port Edgar | 21,582 | 1279 | 4379 | 5658 | 3.81 | 1.35 |
| Port Howard | 132,585 | 7248 | 27819 | 35067 | 3.78 | 1.56 |
| Port North | 16,687 | 937 | 3499 | 4436 | 3.76 | 2.56 |
| Port Stephens | 33,564 | 1925 | 7396 | 9321 | 3.60 | 1.46 |
| Rincon Ridge | 30,605 | 1677 | 6228 | 7905 | 3.87 | 2.33 |
| Rum Station | 2,082 | 201 | 501 | 702 | 2.97 | 0.69 |
| Shallow Bay | 13,209 | 650 | 2812 | 3462 | 3.82 | 2.63 |
| Shallow Harbour | 11,831 | 812 | 2584 | 3396 | 3.48 | 1.47 |
| Sheffield | 0 | 500 | 2149 | 2649 | 0.00 | 0.00 |
| South Harbour | 12,434 | 357 | 2890 | 3247 | 3.83 | 1.65 |
| Spring Point | 10,683 | 709 | 2069 | 2778 | 3.85 | 1.40 |
| Stoney Ridge | 8,792 | 452 | 1853 | 2305 | 3.81 | 0.46 |
| Teal River | 13,570 | 561 | 2930 | 3491 | 3.89 | 1.32 |
| West Lagoons | 10,511 | 712 | 2485 | 3197 | 3.29 | 1.51 |
| Westley | 8,635 | 435 | 1782 | 2217 | 3.89 | 1.30 |
| White Rock | N/A | 0 | 0 | 0 | N/A | N/A |
| TOTALS | 622,612 | 31,898 | 132,670 | 164,568 | 3.78 | 1.45 |

| STOCK MOVEMENTS (DISPOSAL AND ACQUISITION) | | | | | | | | | | | |
|--|---------------|---------------|-------------------|------------------------------|------------|------------|--------------------|----------------------------|----------|----------|------------------|
| SHEEP TO THE ABATTOIR | OTHERS | TOTAL | SHEEP ACQUIRED | CATTLE TO THE ABATTOIR | OTHERS | TOTAL | CATTLE ACQUIRED | PIGS TO THE ABATTOIR | OTHERS | TOTAL | PIGS ACQUIRED |
| 0 | 265 | 265 | 0 | 0 | 0 | 0 | 0 | 0 | 0 | 0 | 0 |
| 762 | 347 | 1109 | 506 | 0 | 21 | 21 | 0 | 0 | 0 | 0 | 0 |
| 62 | 16 | 78 | 0 | 0 | 0 | 0 | 0 | 0 | 0 | 0 | 0 |
| 71 | 88 | 159 | 192 | 12 | 2 | 14 | 0 | 0 | 0 | 0 | 0 |
| 0 | 159 | 159 | 0 | 10 | 12 | 22 | 0 | 0 | 0 | 0 | 0 |
| 183 | 676 | 859 | 0 | 0 | 0 | 0 | 0 | 0 | 0 | 0 | 0 |
| 555 | 321 | 876 | 15 | 0 | 0 | 0 | 0 | 0 | 0 | 0 | 0 |
| 0 | 0 | 0 | 0 | 0 | 0 | 0 | 0 | 0 | 0 | 0 | 0 |
| 59 | 88 | 147 | 6 | 3 | 0 | 3 | 4 | 0 | 0 | 0 | 0 |
| 518 | 297 | 815 | 0 | 0 | 55 | 55 | 9 | 0 | 0 | 0 | 0 |
| 229 | 60 | 289 | 6 | 0 | 9 | 9 | 0 | 0 | 0 | 0 | 0 |
| 117 | 314 | 431 | 700 | 0 | 5 | 5 | 0 | 0 | 0 | 0 | 0 |
| 0 | 115 | 115 | 0 | 0 | 4 | 4 | 0 | 0 | 0 | 0 | 0 |
| 57 | 308 | 365 | 51 | 0 | 0 | 0 | 0 | 0 | 0 | 0 | 0 |
| 0 | 108 | 108 | 0 | 0 | 5 | 5 | 0 | 0 | 0 | 0 | 0 |
| 129 | 296 | 425 | 0 | 0 | 1 | 1 | 0 | 0 | 0 | 0 | 0 |
| 50 | 808 | 858 | 424 | 12 | 4 | 16 | 0 | 0 | 0 | 0 | 0 |
| 313 | 191 | 504 | 8 | 0 | 0 | 0 | 0 | 0 | 0 | 0 | 0 |
| 0 | 60 | 60 | 0 | 0 | 0 | 0 | 0 | 0 | 0 | 0 | 0 |
| 214 | 548 | 762 | 0 | 0 | 0 | 0 | 0 | 0 | 0 | 0 | 0 |
| 2635 | 2064 | 4699 | 631 | 55 | 36 | 91 | 4 | 0 | 0 | 0 | 0 |
| 553 | 208 | 761 | 4 | 0 | 3 | 3 | 0 | 0 | 1 | 1 | 0 |
| 805 | 417 | 1222 | 2 | 8 | 8 | 16 | 0 | 2 | 2 | 4 | 0 |
| 316 | 348 | 664 | 0 | 0 | 0 | 0 | 0 | 0 | 0 | 0 | 0 |
| 0 | 55 | 55 | 5 | 0 | 0 | 0 | 0 | 0 | 0 | 0 | 0 |
| 0 | 250 | 250 | 0 | 0 | 1 | 1 | 0 | 0 | 0 | 0 | 0 |
| 344 | 338 | 682 | 4 | 17 | 3 | 20 | 0 | 0 | 0 | 0 | 0 |
| 120 | 116 | 236 | 69 | 0 | 2 | 2 | 0 | 0 | 0 | 0 | 0 |
| 160 | 0 | 160 | 679 | 0 | 0 | 0 | 0 | 0 | 0 | 0 | 0 |
| 562 | 1098 | 1660 | 14 | 0 | 0 | 0 | 0 | 0 | 0 | 0 | 0 |
| 0 | 22 | 22 | 1 | 0 | 4 | 4 | 0 | 0 | 0 | 0 | 0 |
| 0 | 207 | 207 | 0 | 0 | 4 | 4 | 0 | 0 | 0 | 0 | 0 |
| 268 | 384 | 652 | 0 | 0 | 2 | 2 | 0 | 0 | 0 | 0 | 0 |
| 0 | 134 | 134 | 0 | 0 | 0 | 0 | 0 | 0 | 0 | 0 | 0 |
| 0 | 0 | 0 | 0 | 22 | 2 | 24 | 0 | 0 | 0 | 0 | 0 |
| 9,082 | 10,706 | 19,788 | 3,317 | 139 | 183 | 322 | 17 | 2 | 3 | 5 | 0 |

* Formula needs to be changed on sheep aquired and other disposals

ISLANDS

| ISLANDS | OWNER | EAR MARK | HECTARES | | | FARM POPULATION | DOGS | HORSES | POULTRY |
|------------------|--------------------|---------------------------|---------------|--|---------------|-----------------|-----------|-----------|------------|
| | | | TOTAL FARM | PERENNIAL PASTURE sown in last 12 months | ANNUAL FORAGE | | | | |
| Beaver | Sally Poncet | - | 3,800 | 0 | 0 | 3 | 0 | 0 | 0 |
| Bleaker | M & PM Rendell | - | 2,195 | 0 | 0 | 2 | 0 | 0 | 24 |
| Carcass | R McGill | Fore Bayonet | 1,720 | 0 | 0 | 2 | 1 | 0 | 0 |
| George Is. Group | C & L May | Plain | 10,139 | 0 | 0 | 4 | 6 | 10 | 4 |
| Golding | Mrs Linda Hirtle | Fork "Turtles" leader tag | 3,445 | 0 | 0 | 0 | 0 | 0 | 0 |
| Great & Swan | R & N Poole | Double Swallow | 10,000 | 0 | 0 | 0 | 0 | 0 | 0 |
| Lively | Alec Jaffray | Plain ear | 7,955 | 0 | 0 | 2 | 3 | 0 | 0 |
| Pebble | Raymond Evans | Back Bayonet | 10,490 | 0 | 0 | 0 | 8 | 33 | 42 |
| Saunders | D.L. Pole-Evans | Fork | 12,500 | 0 | 8 | 5 | 21 | 27 | 205 |
| Weddell | Weddell Island Ltd | End Fork | 25,589 | 0 | 0 | 0 | 0 | 3 | 0 |
| West Point | R B Napier | - | 1,400 | 0 | 0 | 2 | 1 | 0 | 0 |
| TOTALS | | | 89,233 | 0 | 8 | 20 | 40 | 73 | 275 |

TOTAL = 11.

4 - no pop
5 - no dogs
7 - no horses
7 - no poultry

| SUMMARY | FLEECE WEIGHT RANGE | TOTAL HECTARES | TOTAL PERENNIAL PASTURE sown in last 12 months | TOTAL ANNUAL FORAGE | TOTAL FARM POPULATION | TOTAL DOGS | TOTAL HORSES | TOTAL POULTRY |
|---------------|---------------------|------------------|--|---------------------|-----------------------|------------|--------------|---------------|
| EAST FALKLAND | 1.78 - 5.13 | 607,517 | 134.0 | 389 | 160 | 230 | 307 | 1,133 |
| WEST FALKLAND | 2.71 - 4.65 | 430,810 | 158.0 | 71 | 108 | 136 | 93 | 672 |
| ISLANDS | 3.46 - 5.74 | 89,233 | 0.0 | 8 | 20 | 40 | 73 | 275 |
| TOTALS | 1.78 - 5.71 | 1,127,560 | 292.0 | 467 | 288 | 406 | 473 | 2,080 |

| ISLANDS | CATTLE | | | | | | | | Sales & Disposals (excluding culls) | Beef utilised % |
|------------------|-----------|-------------|------------|--------------|------------|-----------|-------------|-------------|-------------------------------------|-----------------|
| | FARM NAME | DAIRY BULLS | DAIRY COWS | DAIRY CALVES | BEEF BULLS | BEEF COWS | BEEF STEERS | BEEF CALVES | | |
| Beaver | 0 | 0 | 0 | 0 | 0 | 0 | 0 | 0 | N/A | N/A |
| Bleaker | 0 | 0 | 0 | 0 | 63 | 9 | 9 | 81 | 2 | 2.4 |
| Carcass | 1 | 9 | 5 | 0 | 0 | 6 | 0 | 21 | 6 | 22.2 |
| George Is. Group | 0 | 0 | 0 | 2 | 16 | 10 | 11 | 39 | 7 | 15.2 |
| Golding | 0 | 0 | 0 | 0 | 0 | 0 | 0 | 0 | N/A | N/A |
| Great & Swan | 0 | 0 | 0 | 0 | 0 | 0 | 0 | 0 | N/A | N/A |
| Lively | 0 | 0 | 0 | 0 | 8 | 3 | 0 | 11 | N/A | N/A |
| Pebble | 1 | 24 | 12 | 0 | 0 | 10 | 0 | 47 | 4 | 7.8 |
| Saunders | 1 | 2 | 1 | 6 | 187 | 50 | 85 | 332 | 14 | 4.0 |
| Weddell | 0 | 0 | 0 | 1 | 18 | 0 | 0 | 19 | N/A | N/A |
| West Point | 0 | 11 | 5 | 0 | 0 | 2 | 0 | 18 | 5 | 21.7 |
| TOTALS | 3 | 46 | 23 | 9 | 292 | 90 | 105 | 568 | 38 | 6.3 |

TOTAL = 11

3 - no cattle

| PIGS | | | |
|-------|--------------|--------|----------------------------------|
| BOARS | SOWS & GILTS | OTHERS | TOTAL PIGS ON FARM AT 31.05.2012 |
| 0 | 0 | 0 | 0 |
| 0 | 0 | 0 | 0 |
| 0 | 0 | 0 | 0 |
| 0 | 0 | 0 | 0 |
| 0 | 0 | 0 | 0 |
| 0 | 0 | 0 | 0 |
| 0 | 0 | 0 | 0 |
| 0 | 0 | 0 | 0 |
| 0 | 0 | 0 | 0 |
| 0 | 1 | 2 | 3 |
| 0 | 0 | 0 | 0 |
| 0 | 0 | 0 | 0 |
| 0 | 1 | 2 | 3 |

| GOATS | REINDEER |
|-------|----------|
| 0 | 182 |
| 0 | 0 |
| 0 | 0 |
| 0 | 0 |
| 0 | 0 |
| 0 | 0 |
| 0 | 0 |
| 0 | 0 |
| 0 | 0 |
| 42 | 0 |
| 63 | 0 |
| 0 | 1 |
| 0 | 0 |
| 105 | 183 |

| SUMMARY | TOTAL DAIRY BULLS | TOTAL DAIRY COWS | DAIRY CALVES | TOTAL BEEF BULLS | TOTAL BEEF COWS | BEEF STEERS | BEEF CALVES | TOTAL CATTLE ON FARMS AT 31.05.2012 | Sales & Disposals (excluding culls) | Beef utilised % |
|---------------|-------------------|------------------|--------------|------------------|-----------------|-------------|-------------|-------------------------------------|-------------------------------------|-----------------|
| EAST FALKLAND | 6 | 160 | 45 | 52 | 1,511 | 376 | 566 | 2,716 | 487 | 15.2 |
| WEST FALKLAND | 5 | 118 | 22 | 18 | 587 | 224 | 253 | 1,227 | 242 | 16.5 |
| ISLANDS | 3 | 46 | 23 | 9 | 292 | 90 | 105 | 568 | 38 | 6.3 |
| TOTALS | 14 | 324 | 90 | 79 | 2,390 | 690 | 924 | 4,511 | 767 | 14.5 |

| TOTAL BOARS | TOTAL SOWS & GILTS | TOTAL OTHERS | TOTAL PIGS ON FARMS AT 31.05.2012 |
|-------------|--------------------|--------------|-----------------------------------|
| 7 | 24 | 94 | 125 |
| 0 | 4 | 0 | 4 |
| 0 | 1 | 2 | 3 |
| 7 | 29 | 96 | 132 |

| TOTAL GOATS | TOTAL REINDEER |
|-------------|----------------|
| 25 | 0 |
| 3 | 60 |
| 105 | 183 |
| 133 | 243 |

| ISLANDS | RAMS | | MATURE EWES | | MATURE WETHERS | SHEARLINGS | | HOGGETS | | TOTAL SHEEP ON FARM AT 31.05.2012 | LAMB MARKING | | | Ewes over 18 months 2011 | Ewes over 18 months 2012 | Reproductive Efficiency % | Estimated Overall Sheep Death Rate % |
|------------------|------------|-----------|---------------|------------|----------------|--------------|--------------|--------------|--------------|-----------------------------------|---------------|--------------------|--------------|--------------------------|--------------------------|---------------------------|--------------------------------------|
| | FARM NAME | MATURE | HOGGETS | BREEDING | | NOT BREEDING | EWES | WETHERS | EWES | | WETHERS | EWES MATED IN 2011 | LAMBS MARKED | | | | |
| Beaver | 2 | 3 | 104 | 28 | 8 | 12 | 12 | 22 | 31 | 222 | 104 | 68 | 65.4 | 109 | 144 | 62.4 | 4.3 |
| Bleaker | 24 | 0 | 600 | 0 | 12 | 46 | 0 | 190 | 87 | 959 | 645 | 433 | 67.1 | 665 | 646 | 65.1 | 11.9 |
| Carcass | 1 | 0 | 140 | 102 | 150 | 60 | 12 | 0 | 0 | 465 | 140 | 170 | 121.4 | 301 | 302 | 56.5 | 3.7 |
| George Is. Group | 79 | 39 | 3333 | 0 | 104 | 401 | 0 | 1031 | 432 | 5419 | 3250 | 2602 | 80.1 | 3,650 | 3,734 | 71.3 | 7.4 |
| Golding | 9 | 6 | 415 | 0 | 1 | 0 | 0 | 184 | 184 | 799 | 521 | 375 | 72.0 | 541 | 415 | 69.3 | 12.1 |
| Great & Swan | 14 | 3 | 348 | 98 | 100 | 117 | 79 | 127 | 104 | 990 | 360 | 237 | 65.8 | 409 | 563 | 57.9 | 1.8 |
| Lively | 130 | 0 | 1151 | 0 | 753 | 0 | 300 | 545 | 461 | 3340 | 1150 | 1006 | 87.5 | 1,200 | 1,151 | 83.8 | 10.4 |
| Pebble | 96 | 7 | 2947 | 0 | 1982 | 822 | 666 | 639 | 511 | 7670 | 2834 | 1433 | 50.6 | 3,543 | 3,769 | 40.4 | 13.2 |
| Saunders | 104 | 10 | 2479 | 264 | 1311 | 680 | 506 | 533 | 381 | 6268 | 2484 | 954 | 38.4 | 3,439 | 3,423 | 27.7 | 5.2 |
| Weddell | 3 | 0 | 340 | 0 | 200 | 0 | 0 | 20 | 15 | 578 | 340 | 35 | 10.3 | 300 | 340 | 11.7 | N/A |
| West Point | 0 | 0 | 0 | 400 | 84 | 138 | 125 | 115 | 88 | 950 | 300 | 203 | 67.7 | 495 | 538 | 41.0 | 4.2 |
| TOTALS | 462 | 68 | 11,857 | 892 | 4,705 | 2,276 | 1,700 | 3,406 | 2,294 | 27,660 | 12,128 | 7,516 | 62.0 | 14,652 | 15,025 | 51.3 | 8.5 |

TOTAL = 11

Note: 1 - Reproductive Efficiency % - lambs born as % of all ewes over 18 months of age at time of mating

2 - Estimated overall sheep death rate % = unexplained sheep population change 2011 to 2012 = assumed death rate

35
40%

4 > 10%

| SUMMARY | TOTAL MATURE RAMS | TOTAL RAM HOGGETS | TOTAL BREEDING EWES | TOTAL EWES (NOT BREEDING) | TOTAL MATURE WETHERS | TOTAL SHEARLING EWES | TOTAL SHEARLING WETHERS | TOTAL EWE HOGGETS | TOTAL WETHER HOGGETS | TOTAL SHEEP ON FARMS AT 31.05.2012 | TOTAL EWES MATED IN 2011 | TOTAL LAMBS MARKED | Average Lamb Marking % | Ewes over 18 months 2011 | Ewes over 18 months 2012 | Average Reproductive Efficiency % | Average Overall Sheep Death Rate % |
|---------------|-------------------|-------------------|---------------------|---------------------------|----------------------|----------------------|-------------------------|-------------------|----------------------|------------------------------------|--------------------------|--------------------|------------------------|--------------------------|--------------------------|-----------------------------------|------------------------------------|
| EAST FALKLAND | 3,978 | 1,281 | 119,605 | 3,889 | 45,852 | 31,327 | 16,119 | 35,481 | 22,371 | 280,331 | 120,257 | 77,866 | 64.7 | 154,801 | 154,821 | 48.0 | 10.4 |
| WEST FALKLAND | 1,776 | 493 | 58,970 | 4,462 | 51,053 | 16,165 | 13,525 | 17,819 | 14,421 | 178,684 | 59,607 | 36,108 | 60.6 | 79,743 | 79,597 | 44.2 | 10.4 |
| ISLANDS | 462 | 68 | 11,857 | 892 | 4,705 | 2,276 | 1,700 | 3,406 | 2,294 | 27,660 | 12,128 | 7,516 | 62.0 | 14,652 | 15,025 | 51.3 | 8.5 |
| TOTALS | 6,216 | 1,842 | 190,432 | 9,243 | 101,610 | 49,768 | 31,344 | 56,706 | 39,086 | 486,675 | 191,992 | 121,490 | 63.3 | 249,196 | 249,443 | 48.8 | 10.3 |


| ISLANDS | WOOL CLIP (kg's) | SHEEP SHORN | | | Average Fleece Weight (kgs) | Average Greasy wool (kgs) per ha |
|------------------|------------------|--------------|---------------|---------------|-----------------------------|----------------------------------|
| | | HOGGETS | OTHERS | TOTAL | | |
| FARM NAME | | | | | | |
| Beaver | 1,514 | 49 | 130 | 179 | 8.46 | 0.40 |
| Bleaker | 3,454 | 269 | 651 | 920 | 3.75 | 1.57 |
| Carcass | 3,002 | 70 | 423 | 493 | 6.09 | 1.75 |
| George Is. Group | 0 | 1356 | 3566 | 4922 | 0.00 | 0.00 |
| Golding | 0 | 491 | 527 | 1018 | 0.00 | 0.00 |
| Great & Swan | 3,931 | 196 | 568 | 764 | 5.15 | 0.39 |
| Lively | 12,249 | 688 | 2404 | 3092 | 3.96 | 1.54 |
| Pebble | 28,652 | 1530 | 5052 | 6582 | 4.35 | 2.73 |
| Saunders | 22,223 | 1258 | 4788 | 6046 | 3.68 | 1.78 |
| Weddell | 0 | 0 | 580 | 580 | 0.00 | 0.00 |
| West Point | 4,569 | 263 | 704 | 967 | 4.72 | 3.26 |
| TOTALS | 79,594 | 6,170 | 19,393 | 25,563 | 3.11 | 0.89 |

| STOCK MOVEMENTS (DISPOSAL AND ACQUISITION) | | | | | | | | | | | |
|--|--------------|--------------|----------------|------------------------|-----------|-----------|-----------------|----------------------|----------|----------|---------------|
| SHEEP TO THE ABATTOIR | OTHERS | TOTAL | SHEEP ACQUIRED | CATTLE TO THE ABATTOIR | OTHERS | TOTAL | CATTLE ACQUIRED | PIGS TO THE ABATTOIR | OTHERS | TOTAL | PIGS ACQUIRED |
| 0 | 58 | 58 | 0 | 0 | 0 | 0 | 0 | 0 | 0 | 0 | 0 |
| 282 | 46 | 328 | 0 | 0 | 2 | 2 | 0 | 0 | 0 | 0 | 0 |
| 114 | 98 | 212 | 0 | 0 | 6 | 6 | 0 | 0 | 0 | 0 | 0 |
| 1821 | 185 | 2006 | 8 | 0 | 7 | 7 | 0 | 0 | 0 | 0 | 0 |
| 0 | 517 | 517 | 0 | 0 | 0 | 0 | 0 | 0 | 0 | 0 | 0 |
| 0 | 7 | 7 | 2 | 0 | 0 | 0 | 0 | 0 | 0 | 0 | 0 |
| 0 | 162 | 162 | 0 | 0 | 0 | 0 | 0 | 0 | 0 | 0 | 0 |
| 534 | 379 | 913 | 6 | 0 | 5 | 5 | 1 | 0 | 3 | 3 | 0 |
| 552 | 360 | 912 | 0 | 7 | 7 | 14 | 0 | 0 | 0 | 0 | 2 |
| 0 | 37 | 37 | 0 | 0 | 0 | 0 | 0 | 0 | 0 | 0 | 0 |
| 150 | 70 | 220 | 0 | 0 | 5 | 5 | 0 | 0 | 0 | 0 | 0 |
| 3,453 | 1,919 | 5,372 | 16 | 7 | 32 | 39 | 1 | 0 | 3 | 3 | 2 |

TOTAL = 11

| SUMMARY | TOTAL WOOL CLIP (kg's) | TOTAL HOGGETS SHORN | TOTAL OTHERS SHORN | TOTAL SHEEP SHORN | Average Fleece Weight (kgs) | Average Greasy wool (kgs) per ha |
|---------------|------------------------|---------------------|--------------------|-------------------|-----------------------------|----------------------------------|
| EAST FALKLAND | 951,398 | 57,470 | 204,140 | 261,610 | 3.64 | 1.57 |
| WEST FALKLAND | 622,612 | 31,898 | 132,670 | 164,568 | 3.78 | 1.45 |
| ISLANDS | 79,594 | 6,170 | 19,393 | 25,563 | 3.11 | 0.89 |
| TOTALS | 1,653,604 | 95,538 | 356,203 | 451,741 | 3.66 | 1.47 |

| TOTAL SHEEP TO THE ABATTOIR | TOTAL OTHERS | TOTAL SHEEP DISPOSED OF | TOTAL SHEEP ACQUIRED | TOTAL CATTLE TO THE ABATTOIR | TOTAL OTHERS | TOTAL CATTLE DISPOSED OF | TOTAL CATTLE ACQUIRED | TOTAL PIGS TO THE ABATTOIR | TOTAL OTHERS | TOTAL PIGS DISPOSED OF | TOTAL PIGS ACQUIRED |
|-----------------------------|---------------|-------------------------|----------------------|------------------------------|--------------|--------------------------|-----------------------|----------------------------|--------------|------------------------|---------------------|
| 36,558 | 15,114 | 51,672 | 5,797 | 349 | 150 | 499 | 103 | 159 | 18 | 177 | 8 |
| 9,082 | 10,706 | 19,788 | 3,317 | 139 | 183 | 322 | 17 | 2 | 3 | 5 | 0 |
| 3,453 | 1,919 | 5,372 | 16 | 7 | 32 | 39 | 1 | 0 | 3 | 3 | 2 |
| 49,093 | 27,739 | 76,832 | 9,130 | 495 | 365 | 860 | 121 | 161 | 24 | 185 | 10 |



Department of Agriculture

Falkland Islands

Farming Statistics

2012 – 2013

Prepared from information furnished in accordance with the Agricultural Return Ordinance.

| EAST | OWNER | EAR MARK | HECTARES | | | FARM POPULATION | DOGS | HORSES | POULTRY |
|--------------------|------------------------|-------------------------|----------------|--|---------------|-----------------|------------|------------|--------------|
| | | | TOTAL FARM | PERENNIAL PASTURE sown in last 12 months | ANNUAL FORAGE | | | | |
| Belonga-us Station | N Goodwin | Fore Bayonet | 753 | 0 | 0 | 0 | 0 | 0 | 0 |
| Berkley Sound | J Cheek | End Clover | 21,937 | 0 | 10 | 4 | 7 | 9 | 15 |
| Blue Beach | H Grierson | End Double Swallow | 6,961 | 10 | 49 | 3 | 14 | 4 | 20 |
| Bluff Cove | K Kilmartin | Fore Bayonet & Back Nip | 13,784 | 0 | 0 | 3 | 0 | 10 | 16 |
| Brookfield | T McPhee | End Square | 4,067 | 0 | 0 | 3 | 18 | 5 | 56 |
| Cape Dolphin | Cape Dolphin Ltd | End Square | 4,705 | 0 | 0 | 2 | 0 | 0 | 9 |
| Corriedale | R & M Goodwin | End Square | 3,228 | 0 | 0 | 0 | 0 | 0 | 11 |
| Elephant Beach | EBF Ltd | End Fork | 8,400 | 0 | 0 | 2 | 3 | 0 | 0 |
| Estancia | E Heathman | Fore Split | 5,271 | 0 | 0 | 2 | 3 | 0 | 7 |
| Evelyn Station | I Davis | Fore Bayonet | 11,204 | 0 | 0 | 2 | 4 | 0 | 2 |
| Fitzroy | Falklands Landholdings | End Double Swallow | 27,265 | 0 | 30 | 14 | 5 | 0 | 80 |
| Gibraltar Station | R M Pitaluga & Co Ltd | Fore Bayonet | 21,044 | 0 | 0 | 4 | 0 | 5 | 26 |
| Goose Green | Falkland Landholdings | End Double Swallow | 152,807 | 0 | 101.7 | 42 | 47 | 40 | 184 |
| Greenfield | S & D Henry | Fore Fork | 745 | 0 | 0 | 4 | 3 | 4 | 23 |
| Head of the Bay | M & S Jones | End Split | 3,309 | 0 | 0 | 2 | 6 | 2 | 22 |
| Home Farm | T Whitney | Double Forebit | 6,232 | 7 | 17 | 3 | 3 | 8 | 7 |
| Hope Cottage | P & S Phillips | End Split | 21,013 | 28 | 105 | 5 | 5 | 2 | 16 |
| Horseshoe Bay | P & M Goss | End Double Swallow | 5,314 | 0 | 0 | 7 | 6 | 13 | 36 |
| Kingsford Valley | T & S McPhee | Back Bayonet | 7,917 | 0 | 0 | 2 | 2 | 0 | 5 |
| Long Island | N Watson | Fore Square | 8,750 | 0 | 0 | 2 | 6 | 10 | 5 |
| Lorenzo Group | M & J Clarke | End Square | 17,287 | 32 | 60 | 5 | 5 | 0 | 6 |
| Moss Side | M & D Minnell | End Split | 9,542 | 0 | 0 | 3 | 7 | 14 | 25 |
| Mount Kent | D Whitney | Fore Bayonet | 8,530 | 0 | 0 | 2 | 5 | 0 | 32 |
| Murrell | A & L Lowe | End Fork | 4,047 | 0 | 0 | 4 | 5 | 5 | 24 |
| Newans Station | J Newell | Back Bayonet | 2,904 | 0 | 3 | 0 | 0 | 0 | 35 |
| North Arm | Falkland Landholdings | End Double Swallow | 115,338 | 8 | 73 | 28 | 37 | 15 | 266 |
| Port Louis | P & M Gilding | End Fork | 17,578 | 0 | 0 | 7 | 7 | 49 | 42 |
| Port Sussex | R & T Stevens | End Fork | 5,574 | 0 | 0 | 2 | 10 | 8 | 46 |
| Race Point | J & M Jones | End Double Swallow | 21,689 | 0 | 8 | 3 | 4 | 15 | 26 |
| Rincon Grade | Estate HJ Pitaluga | End Split | 10,016 | 0 | 100 | 4 | 4 | 51 | 17 |
| Riverside | K Dobbys | Fore Halfpenny | 4,108 | 0 | 0 | 0 | 0 | 0 | 0 |
| Riverview | J Bagley | End Square | 14,164 | 0 | 0 | 4 | 2 | 0 | 13 |
| Rodeo | M & D Tiggs | Front Square | 6,984 | 0 | 0 | 0 | 0 | 3 | 0 |
| Saladero | FIG | Double Forebit | 2,023 | 13 | 31 | 4 | 4 | 0 | 13 |
| Sand Bay | FIMCo | - | 109 | 0 | 0 | 0 | 0 | 0 | 0 |
| Smylies | Cantray Ltd | Fore Bayonet | 11,938 | 0 | 0 | 2 | 11 | 14 | 31 |
| Swan Inlet | Swan Inlet Ltd | Fore Split | 273 | 0 | 2 | 1 | 1 | 3 | 3 |
| Wineglass Station | Twigworth Trading Ltd | Double Forebit | 9,308 | 0 | 0 | 0 | 0 | 0 | 0 |
| Wreck Point | G & D Dickson | Back Square | 4,654 | 12 | 0 | 2 | 7 | 9 | 13 |
| TOTALS | | | 600,772 | 110 | 590 | 177 | 241 | 298 | 1,132 |

| EAST | RAMS | | MATURE EWES | | MATURE WETHERS | SHEARLINGS | | HOGGETS | | TOTAL SHEEP ON FARM AT 31.05.2013 |
|--------------------|--------------|--------------|----------------|--------------|----------------|---------------|---------------|---------------|---------------|-----------------------------------|
| | MATURE | HOGGETS | BREEDING | NOT BREEDING | | EWES | WETHERS | EWES | WETHERS | |
| Belonga-us Station | 14 | 7 | 441 | 0 | 11 | 5 | 3 | 9 | 10 | 500 |
| Berkley Sound | 72 | 0 | 3220 | 0 | 2640 | 878 | 669 | 1145 | 1030 | 9654 |
| Blue Beach | 60 | 30 | 2349 | 352 | 472 | 565 | 55 | 749 | 632 | 5264 |
| Bluff Cove | 18 | 8 | 802 | 0 | 1123 | 380 | 238 | 314 | 308 | 3191 |
| Brookfield | 25 | 8 | 677 | 0 | 799 | 150 | 137 | 211 | 178 | 2185 |
| Cape Dolphin | 22 | 0 | 1154 | 0 | 9 | 371 | 6 | 447 | 13 | 2022 |
| Corriedale | 48 | 0 | 832 | 0 | 122 | 257 | 235 | 310 | 303 | 2107 |
| Elephant Beach | 33 | 121 | 1821 | 0 | 4 | 450 | 0 | 659 | 0 | 3088 |
| Estancia | 20 | 0 | 565 | 0 | 1753 | 58 | 88 | 137 | 116 | 2737 |
| Evelyn Station | 108 | 14 | 1640 | 152 | 950 | 313 | 300 | 400 | 309 | 4186 |
| Fitzroy | 223 | 39 | 8178 | 0 | 78 | 2170 | 15 | 1926 | 198 | 12827 |
| Gibraltar Station | 101 | 28 | 1545 | 2150 | 3521 | 684 | 585 | 710 | 710 | 10034 |
| Goose Green | 1030 | 364 | 35756 | 470 | 12536 | 9262 | 3254 | 11188 | 7460 | 81320 |
| Greenfield | 19 | 0 | 374 | 0 | 23 | 19 | 13 | 88 | 49 | 585 |
| Head of the Bay | 36 | 0 | 1196 | 64 | 403 | 450 | 355 | 429 | 391 | 3324 |
| Home Farm | 28 | 1 | 1481 | 0 | 8 | 76 | 10 | 323 | 231 | 2158 |
| Hope Cottage | 120 | 13 | 4863 | 0 | 0 | 915 | 3 | 1377 | 1132 | 8423 |
| Horseshoe Bay | 71 | 36 | 1594 | 69 | 1410 | 309 | 200 | 451 | 306 | 4446 |
| Kingsford Valley | 84 | 6 | 2088 | 38 | 10 | 280 | 70 | 680 | 548 | 3804 |
| Long Island | 54 | 12 | 905 | 30 | 750 | 185 | 100 | 160 | 130 | 2326 |
| Lorenzo Group | 47 | 11 | 1549 | 0 | 1011 | 554 | 498 | 515 | 468 | 4653 |
| Moss Side | 68 | 6 | 1773 | 79 | 1803 | 579 | 453 | 646 | 561 | 5968 |
| Mount Kent | 28 | 6 | 479 | 43 | 318 | 28 | 71 | 104 | 110 | 1187 |
| Murrell | 23 | 16 | 1164 | 0 | 830 | 0 | 226 | 397 | 305 | 2961 |
| Newans Station | 7 | 0 | 236 | 0 | 16 | 0 | 0 | 15 | 0 | 274 |
| North Arm | 603 | 260 | 24255 | 280 | 6534 | 6091 | 3248 | 6622 | 6024 | 53917 |
| Port Louis | 140 | 36 | 3702 | 223 | 488 | 775 | 313 | 1587 | 806 | 8070 |
| Port Sussex | 54 | 0 | 2052 | 258 | 229 | 654 | 546 | 654 | 648 | 5095 |
| Race Point | 60 | 0 | 2167 | 0 | 1902 | 655 | 594 | 831 | 679 | 6888 |
| Rincon Grade | 88 | 9 | 2731 | 0 | 778 | 883 | 137 | 974 | 893 | 6493 |
| Riverside | 16 | 0 | 367 | 57 | 450 | 88 | 82 | 87 | 88 | 1235 |
| Riverview | 66 | 33 | 1567 | 340 | 1406 | 157 | 187 | 349 | 285 | 4390 |
| Rodeo | 65 | 0 | 918 | 0 | 415 | 0 | 59 | 130 | 124 | 1711 |
| Saladero | 20 | 271 | 750 | 0 | 0 | 0 | 0 | 301 | 0 | 1342 |
| Sand Bay | 0 | 0 | 0 | 0 | 127 | 0 | 0 | 0 | 0 | 127 |
| Smylies | 100 | 23 | 2411 | 189 | 1876 | 650 | 590 | 739 | 751 | 7329 |
| Swan Inlet | 7 | 0 | 250 | 0 | 2 | 7 | 0 | 49 | 0 | 315 |
| Wineglass Station | 68 | 0 | 1600 | 400 | 253 | 120 | 110 | 205 | 140 | 2896 |
| Wreck Point | 49 | 16 | 1167 | 38 | 838 | 305 | 246 | 404 | 317 | 3380 |
| TOTALS | 3,695 | 1,374 | 120,619 | 5,232 | 45,898 | 29,323 | 13,696 | 36,322 | 26,253 | 282,412 |

| LAMB MARKING | | | Ewes over 18 months 2012 | Ewes over 18 months 2013 | Reproductive Efficiency % | Estimated Overall Sheep Death Rate % |
|--------------------|---------------|----------------|--------------------------|--------------------------|---------------------------|--------------------------------------|
| EWES MATED IN 2012 | LAMBS MARKED | Lamb Marking % | | | | |
| 441 | 141 | 32.0 | 281 | 446 | 50.2 | 19.9 |
| 3450 | 2433 | 70.5 | 4,430 | 4,098 | 54.9 | 9.3 |
| 2132 | 1446 | 67.8 | 3,044 | 3,266 | 47.5 | 4.5 |
| 832 | 659 | 79.2 | 1,224 | 1,182 | 53.8 | 0.9 |
| 580 | 374 | 64.5 | 955 | 827 | 39.2 | 9.7 |
| 1433 | 1022 | 71.3 | 1,934 | 1,525 | 52.8 | 7.6 |
| 760 | 610 | 80.3 | 906 | 1,089 | 67.3 | 3.9 |
| 1827 | 1295 | 70.9 | 2,419 | 2,271 | 53.5 | 10.2 |
| 521 | 271 | 52.0 | 697 | 623 | 38.9 | 5.7 |
| 1618 | 756 | 46.7 | 2,110 | 2,105 | 35.8 | 17.9 |
| 8119 | 5539 | 68.2 | 9,994 | 10,348 | 55.4 | 9.7 |
| 1661 | 1535 | 92.4 | 4,178 | 4,379 | 36.7 | 3.8 |
| 33644 | 23277 | 69.2 | 44,315 | 45,488 | 52.5 | 10.1 |
| 260 | 137 | 52.7 | 293 | 393 | 46.8 | N/A |
| 1200 | 868 | 72.3 | 1,653 | 1,710 | 52.5 | 5.8 |
| 1525 | 890 | 58.4 | 1,686 | 1,557 | 52.8 | 12.5 |
| 4537 | 2860 | 63.0 | 5,819 | 5,778 | 49.1 | 7.3 |
| 1561 | 818 | 52.4 | 1,817 | 1,972 | 45.0 | 10.2 |
| 2088 | 1474 | 70.6 | 2,202 | 2,406 | 66.9 | 5.6 |
| 787 | 595 | 75.6 | 1,020 | 1,120 | 58.3 | 25.1 |
| 1570 | 983 | 62.6 | 2,017 | 2,103 | 48.7 | 6.1 |
| 1730 | 1311 | 75.8 | 2,368 | 2,431 | 55.4 | 6.1 |
| 348 | 241 | 69.3 | 500 | 550 | 48.2 | 14.7 |
| 876 | 718 | 82.0 | 1,151 | 1,164 | 62.4 | 4.8 |
| 236 | 106 | 44.9 | 208 | 236 | 51.0 | 19.2 |
| 25362 | 17936 | 70.7 | 31,727 | 30,626 | 56.5 | 9.8 |
| 4443 | 3275 | 73.7 | 5,607 | 4,700 | 58.4 | 11.9 |
| 2014 | 1302 | 64.6 | 2,819 | 2,964 | 46.2 | 6.5 |
| 1917 | 1605 | 83.7 | 2,467 | 2,822 | 65.1 | 1.3 |
| 2687 | 2358 | 87.8 | 3,499 | 3,614 | 67.4 | 5.1 |
| 382 | 292 | 76.4 | 543 | 512 | 53.8 | 19.5 |
| 1083 | 837 | 77.3 | 1334 | 2,064 | 62.7 | N/A |
| 1023 | 618 | 60.4 | 1,023 | 918 | 60.4 | 18.4 |
| 948 | 629 | 66.4 | 1,045 | 750 | 60.2 | 11.2 |
| 0 | 0 | N/A | N/A | N/A | N/A | N/A |
| 2690 | 1840 | 68.4 | 3,633 | 3,250 | 50.6 | 11.4 |
| 224 | 221 | 98.7 | 244 | 257 | 90.6 | 0.0 |
| 1920 | 589 | 30.7 | 2,095 | 2,120 | 28.1 | 29.5 |
| 1142 | 781 | 68.4 | 1,564 | 1,510 | 49.9 | 16.2 |
| 119,571 | 82,642 | 69.1 | 154,821 | 155,174 | 53.3 | 9.4 |

Note: 1 - Reproductive Efficiency % - lambs born as % of all ewes over 18 months of age at time of mating
2 - Estimated overall sheep death rate % = unexplained sheep population change 2012 to 2013 = assumed death rate

| EAST FARM NAME | WOOL CLIP (kg's) | SHEEP SHORN | | | Average Fleece Weight (kgs) | Average Greasy wool (kgs) per ha |
|--------------------|---------------------|---------------|----------------|----------------|--------------------------------------|--|
| | | HOGGETS | OTHERS | TOTAL | | |
| Belonga-us Station | 0 | 5 | 262 | 267 | 0.00 | 0.00 |
| Berkley Sound | 39,644 | 1801 | 7394 | 9195 | 4.31 | 1.81 |
| Blue Beach | 19,123 | 1324 | 3843 | 5167 | 3.70 | 2.75 |
| Bluff Cove | 9,996 | 568 | 2179 | 2747 | 3.64 | 0.73 |
| Brookfield | 10,356 | 302 | 2066 | 2368 | 4.37 | 2.55 |
| Cape Dolphin | 9,996 | 534 | 1859 | 2393 | 4.18 | 2.12 |
| Corriedale | 7,336 | 502 | 1448 | 1950 | 3.76 | 2.27 |
| Elephant Beach | 11,619 | 798 | 2474 | 3272 | 3.55 | 1.38 |
| Estancia | 10,676 | 138 | 2098 | 2236 | 4.77 | 2.03 |
| Evelyn Station | 11,331 | 656 | 3046 | 3702 | 3.06 | 1.01 |
| Fitzroy | 38,388 | 2156 | 10870 | 13026 | 2.95 | 1.41 |
| Gibraltar Station | 42,545 | 1298 | 8377 | 9675 | 4.40 | 2.02 |
| Goose Green | 264,594 | 15830 | 59661 | 75491 | 3.50 | 1.73 |
| Greenfield | 2,250 | 33 | 310 | 343 | 6.56 | 3.02 |
| Head of the Bay | 10,779 | 828 | 2363 | 3191 | 3.38 | 3.26 |
| Home Farm | 6,863 | 456 | 1533 | 1989 | 3.45 | 1.10 |
| Hope Cottage | 29,808 | 1897 | 6108 | 8005 | 3.72 | 1.42 |
| Horseshoe Bay | 16,636 | 500 | 3483 | 3983 | 4.18 | 3.13 |
| Kingsford Valley | 11,119 | 1021 | 2315 | 3336 | 3.33 | 1.40 |
| Long Island | 9,230 | 277 | 1881 | 2158 | 4.28 | 1.05 |
| Lorenzo Group | 17,319 | 1045 | 3259 | 4304 | 4.02 | 0.71 |
| Moss Side | 26,508 | 1088 | 4511 | 5599 | 4.73 | 2.78 |
| Mount Kent | 4,167 | 171 | 860 | 1031 | 4.04 | 0.49 |
| Murrell | 10,986 | 508 | 2245 | 2753 | 3.99 | 2.71 |
| Newans Station | N/A | 40 | 160 | 200 | N/A | N/A |
| North Arm | 184,110 | 11896 | 39249 | 51145 | 3.60 | 1.60 |
| Port Louis | 28,054 | 1187 | 6211 | 7398 | 3.79 | 1.60 |
| Port Sussex | 14,026 | 1220 | 3240 | 4460 | 3.14 | 2.52 |
| Race Point | 28,518 | 1363 | 4697 | 6060 | 4.71 | 1.31 |
| Rincon Grade | 24,541 | 1801 | 5234 | 7035 | 3.49 | 2.45 |
| Riverside | 4,769 | 175 | 1081 | 1256 | 3.80 | 1.16 |
| Riverview | 12,709 | 357 | 3619 | 3976 | 3.20 | 0.90 |
| Rodeo | 5,902 | 254 | 1437 | 1691 | 3.49 | 0.85 |
| Saladero | 4,732 | 516 | 863 | 1379 | 3.43 | 2.34 |
| Sand Bay | N/A | 0 | 0 | 0 | N/A | N/A |
| Smylies | 28,509 | 1240 | 5408 | 6648 | 4.29 | 2.39 |
| Swan Inlet | 1,414 | 37 | 254 | 291 | 4.86 | 5.18 |
| Wineglass Station | 7,134 | 230 | 1914 | 2144 | 3.33 | 0.77 |
| Wreck Point | 11,616 | 596 | 2473 | 3069 | 3.78 | 2.50 |
| TOTALS | 977,303 | 54,648 | 210,285 | 264,933 | 3.69 | 1.63 |

| STOCK MOVEMENTS (DISPOSAL AND ACQUISITION) | | | | | | | | | | | | |
|--|---------------|---------------|-------------------|------------------------------|------------|------------|--------------------|----------------------------|-----------|------------|------------------|--|
| SHEEP TO THE ABATTOIR | OTHERS | TOTAL | SHEEP ACQUIRED | CATTLE TO THE ABATTOIR | OTHERS | TOTAL | CATTLE ACQUIRED | PIGS TO THE ABATTOIR | OTHERS | TOTAL | PIGS ACQUIRED | |
| 0 | 29 | 29 | 200 | 0 | 0 | 0 | 0 | 0 | 0 | 0 | 0 | |
| 1490 | 416 | 1906 | 23 | 16 | 4 | 20 | 0 | 0 | 0 | 0 | 1 | |
| 955 | 344 | 1299 | 0 | 16 | 1 | 17 | 0 | 0 | 0 | 0 | 0 | |
| 0 | 200 | 200 | 0 | 0 | 8 | 8 | 0 | 0 | 0 | 0 | 0 | |
| 0 | 235 | 235 | 100 | 0 | 6 | 6 | 0 | 0 | 12 | 12 | 2 | |
| 1185 | 229 | 1414 | 6 | 9 | 44 | 53 | 59 | 0 | 0 | 0 | 0 | |
| 434 | 91 | 525 | 0 | 0 | 0 | 0 | 0 | 0 | 0 | 0 | 0 | |
| 1179 | 93 | 1272 | 21 | 67 | 1 | 68 | 49 | 0 | 0 | 0 | 0 | |
| 27 | 121 | 148 | 231 | 0 | 4 | 4 | 0 | 0 | 0 | 0 | 0 | |
| 0 | 193 | 193 | 373 | 0 | 0 | 0 | 0 | 0 | 0 | 0 | 0 | |
| 3921 | 11 | 3932 | 0 | 0 | 0 | 0 | 0 | 0 | 0 | 0 | 0 | |
| 601 | 307 | 908 | 0 | 0 | 0 | 0 | 0 | 0 | 0 | 0 | 0 | |
| 11013 | 1341 | 12354 | 180 | 92 | 41 | 133 | 3 | 0 | 0 | 0 | 0 | |
| 0 | 16 | 16 | 117 | 0 | 8 | 8 | 0 | 0 | 0 | 0 | 0 | |
| 552 | 229 | 781 | 78 | 7 | 3 | 10 | 4 | 0 | 0 | 0 | 0 | |
| 597 | 118 | 715 | 33 | 12 | 4 | 16 | 0 | 0 | 0 | 0 | 0 | |
| 1768 | 388 | 2156 | 30 | 28 | 1 | 29 | 3 | 0 | 0 | 0 | 0 | |
| 26 | 300 | 326 | 2 | 0 | 17 | 17 | 0 | 0 | 0 | 0 | 0 | |
| 666 | 215 | 881 | 4 | 0 | 0 | 0 | 0 | 0 | 0 | 0 | 0 | |
| 0 | 52 | 52 | 120 | 0 | 2 | 2 | 0 | 0 | 0 | 0 | 0 | |
| 654 | 29 | 683 | 5 | 12 | 2 | 14 | 14 | 3 | 0 | 3 | 0 | |
| 326 | 366 | 692 | 12 | 6 | 3 | 9 | 17 | 0 | 0 | 0 | 0 | |
| 0 | 107 | 107 | 132 | 0 | 0 | 0 | 0 | 0 | 0 | 0 | 0 | |
| 180 | 532 | 712 | 0 | 0 | 8 | 8 | 0 | 0 | 0 | 0 | 0 | |
| 80 | 10 | 90 | 82 | 30 | 0 | 30 | 6 | 0 | 0 | 0 | 0 | |
| 11343 | 1715 | 13058 | 65 | 82 | 15 | 97 | 22 | 0 | 0 | 0 | 0 | |
| 1338 | 906 | 2244 | 0 | 0 | 11 | 11 | 1 | 0 | 0 | 0 | 0 | |
| 50 | 760 | 810 | 17 | 4 | 10 | 14 | 4 | 0 | 0 | 0 | 0 | |
| 827 | 62 | 889 | 12 | 0 | 2 | 2 | 0 | 0 | 0 | 0 | 1 | |
| 1908 | 676 | 2584 | 3 | 0 | 19 | 19 | 0 | 0 | 0 | 0 | 0 | |
| 0 | 23 | 23 | 0 | 0 | 0 | 0 | 0 | 0 | 0 | 0 | 0 | |
| 170 | 32 | 202 | 340 | 0 | 0 | 0 | 0 | 16 | 3 | 19 | 0 | |
| 400 | 15 | 415 | 0 | 0 | 0 | 0 | 0 | 0 | 0 | 0 | 0 | |
| 58 | 640 | 698 | 0 | 4 | 13 | 17 | 0 | 0 | 0 | 0 | 0 | |
| 59098 | 0 | 59098 | 0 | 491 | 0 | 491 | 0 | 138 | 0 | 138 | 0 | |
| 597 | 504 | 1101 | 0 | 2 | 3 | 5 | 0 | 0 | 0 | 0 | 0 | |
| 124 | 127 | 251 | 54 | 5 | 7 | 12 | 0 | 109 | 8 | 117 | 5 | |
| 988 | 0 | 988 | 1640 | 0 | 0 | 0 | 0 | 0 | 0 | 0 | 0 | |
| 42 | 185 | 227 | 1 | 0 | 6 | 6 | 0 | 0 | 0 | 0 | 0 | |
| 43,499 | 11,617 | 55,116 | 3,881 | 392 | 243 | 635 | 182 | 128 | 23 | 151 | 9 | |

| WEST | OWNER | EAR MARK | HECTARES | | | FARM POPULATION | DOGS | HORSES | POULTRY |
|-------------------|--------------------------------|--------------------|----------------|--|---------------|-----------------|------------|-----------|------------|
| | | | TOTAL FARM | PERENNIAL PASTURE sown in last 12 months | ANNUAL FORAGE | | | | |
| Albemarle Station | P Berntsen | Fore Fork | 16,225 | 0 | 0 | 2 | 3 | 10 | 0 |
| Bold Cove | R Evans & S Sinclair | End Square | 9,707 | 0 | 0 | 2 | 1 | 6 | 84 |
| Boundary | B Betts | Back Bayonet | 661 | 0 | 0 | 1 | 0 | 0 | 5 |
| Coast Ridge | K & N Knight | End Square | 12,539 | 8 | 5.1 | 3 | 1 | 3 | 0 |
| Crooked Inlet | D Donnelly | End Halfpenny | 5,714 | 0 | 0 | 2 | 5 | 13 | 13 |
| Doyle | R Evans & S Sinclair | End Square | 11,200 | 0 | 0 | 0 | 0 | 2 | 0 |
| Dunbar | H & M Delignieres | End Fork | 12,856 | 89 | 0 | 4 | 5 | 2 | 4 |
| Dunnose Head | R Wilkinson | Back Bayonet | 5,645 | 0 | 0 | 5 | 3 | 2 | 20 |
| Fern Ridge | K Marsh | Fore Halfpenny | 4,516 | 0 | 0 | 3 | 0 | 0 | 0 |
| Green Hill | Chartres Sheep Farming Co. Ltd | End Double Swallow | 36,304 | 3 | 0 | 4 | 0 | 0 | 12 |
| Harps | K & J McKay | End Square | 20,379 | 0 | 0 | 4 | 0 | 0 | 0 |
| Lake Sullivan | L & H Marsh | End Fork | 11,600 | 0 | 0 | 0 | 0 | 0 | 0 |
| Lakelands | R Marsh | Fore Square | 9,068 | 0 | 0 | 3 | 3 | 0 | 14 |
| Leicester Creek | J Knight | End Double Swallow | 14,181 | 0 | 11 | 0 | 6 | 0 | 0 |
| Main Point | I & S Hanson | Fore Halfpenny | 6,949 | 0 | 0 | 3 | 19 | 0 | 131 |
| Peaks | T & S Hirtle | End Fork | 8,687 | 0 | 0 | 2 | 11 | 2 | 52 |
| Philomel | G & D Marsh | Double Fore Bit | 14,574 | 0 | 0 | 3 | 0 | 0 | 39 |
| Pickthorne | S & S Bonner | End Double Swallow | 4,775 | 0 | 0 | 0 | 0 | 2 | 0 |
| Port Edgar | M & M Alazia | Back Square | 15,948 | 0 | 0 | 2 | 4 | 4 | 10 |
| Port Howard | Lee Brothers | End Fork | 84,987 | 5 | 5 | 26 | 30 | 3 | 129 |
| Port North | R & J McGhie | Fore Bit | 6,510 | 0 | 0 | 6 | 0 | 2 | 20 |
| Port Stephens | P & A Robertson | End Double Swallow | 22,978 | 6 | 0 | 4 | 7 | 3 | 22 |
| Rincon Ridge | S Marsh & L Marsh | Fore Halfpenny | 13,125 | 0 | 15 | 5 | 12 | 0 | 37 |
| Rum Station | R Harwood | Back Bayonet | 3,000 | 0 | 0 | 0 | 0 | 0 | 0 |
| Shallow Bay | P & D Peck | Fore Bayonet | 5,020 | 0 | 0 | 2 | 9 | 10 | 5 |
| Shallow Harbour | A & M Marsh | End Fork | 8,057 | 0 | 5.5 | 3 | 0 | 0 | 31 |
| Sheffield | I Berntsen & D Hoy | End Square | 5,597 | 0 | 0 | 3 | 3 | 0 | 24 |
| South Harbour | M & D Evans | Fore Square | 7,541 | 0 | 0 | 0 | 0 | 0 | 0 |
| Spring Point | M & D Evans | Fore Square | 7,649 | 0 | 0 | 6 | 0 | 10 | 54 |
| Stoney Ridge | J McGhie & J Hill | Fore Bayonet | 19,000 | 0 | 0 | 0 | 0 | 1 | 0 |
| Teal River | F McKay | Front Square | 10,312 | 0 | 0 | 2 | 5 | 0 | 8 |
| West Lagoons | P & C Nightingale | Double Swallow | 6,961 | 0 | 0 | 2 | 5 | 1 | 0 |
| Westley | T Hobman & P McKay | Front Fork | 6,657 | 0 | 0 | 3 | 8 | 2 | 10 |
| White Rock | R & C Lee | N/A | 2,000 | 0 | 0 | 0 | 0 | 0 | 0 |
| TOTALS | | | 430,922 | 111 | 42 | 105 | 140 | 78 | 724 |

Note: Bold Cove & Many Branch are now run as one farm

| WEST | RAMS | | MATURE EWES | | MATURE WETHERS | SHEARLINGS | | HOGGETS | | TOTAL SHEEP ON FARM AT 31.05.2013 | LAMB MARKING | | | Ewes over 18 months 2012 | Ewes over 18 months 2013 | Reproductive Efficiency % | Estimated Overall Sheep Death Rate % |
|-------------------|--------------|------------|---------------|--------------|----------------|---------------|---------------|---------------|---------------|-----------------------------------|---------------|--------------------|--------------|--------------------------|--------------------------|---------------------------|--------------------------------------|
| | FARM NAME | MATURE | HOGGETS | BREEDING | | NOT BREEDING | EWES | WETHERS | EWES | | WETHERS | EWES MATED IN 2012 | LAMBS MARKED | | | | |
| Albemarle Station | 105 | 35 | 1796 | 0 | 2343 | 438 | 385 | 498 | 294 | 5894 | 1853 | 1107 | 59.7 | 2,198 | 2,234 | 50.4 | 13.1 |
| Bold Cove | 53 | 38 | 1782 | 375 | 681 | 545 | 80 | 678 | 115 | 4347 | 1981 | 1596 | 80.6 | 2,454 | 2,702 | 65.0 | 12.6 |
| Boundary | 14 | 4 | 218 | 0 | 16 | 0 | 0 | 7 | 8 | 267 | 187 | 104 | 55.6 | 177 | 218 | 58.8 | 18.1 |
| Coast Ridge | 62 | 25 | 1532 | 186 | 1141 | 372 | 165 | 535 | 303 | 4321 | 1853 | 1036 | 55.9 | 2,435 | 2,090 | 42.5 | 16.1 |
| Crooked Inlet | 44 | 11 | 858 | 0 | 842 | 360 | 164 | 302 | 340 | 2921 | 902 | 653 | 72.4 | 1,197 | 1,218 | 54.6 | 12.8 |
| Doyle | 0 | 0 | 470 | 234 | 1024 | 310 | 414 | 0 | 0 | 2452 | 0 | 0 | N/A | 856 | 1,014 | N/A | 9.0 |
| Dunbar | 40 | 0 | 1470 | 243 | 1123 | 400 | 345 | 512 | 350 | 4483 | 1500 | 1038 | 69.2 | 2,055 | 2,113 | 50.5 | 8.1 |
| Dunnose Head | 34 | 14 | 939 | 124 | 100 | 272 | 223 | 255 | 245 | 2206 | 919 | 514 | 55.9 | 1,296 | 1,335 | 39.7 | 15.6 |
| Fern Ridge | 31 | 0 | 814 | 0 | 721 | 262 | 250 | 311 | 283 | 2672 | 804 | 610 | 75.9 | 1,036 | 1,076 | 58.9 | 7.3 |
| Green Hill | 83 | 22 | 4512 | 0 | 4612 | 676 | 737 | 1008 | 987 | 12637 | 3255 | 1972 | 60.6 | 4,722 | 5,188 | 41.8 | 8.9 |
| Harps | 42 | 0 | 2320 | 0 | 970 | 499 | 254 | 663 | 346 | 5094 | 1982 | 1239 | 62.5 | 2,975 | 2,819 | 41.6 | 15.5 |
| Lake Sullivan | 60 | 0 | 2302 | 444 | 2240 | 439 | 440 | 663 | 527 | 7115 | 2051 | 1190 | 58.0 | 3,010 | 3,185 | 39.5 | 7.1 |
| Lakelands | 74 | 8 | 1696 | 130 | 1760 | 0 | 292 | 420 | 306 | 4686 | 1302 | 734 | 56.4 | 1,934 | 1,826 | 38.0 | 9.1 |
| Leicester Creek | 31 | 0 | 842 | 168 | 1284 | 270 | 200 | 309 | 200 | 3304 | 1071 | 459 | 42.9 | 1,310 | 1,280 | 35.0 | 11.8 |
| Main Point | 70 | 0 | 1263 | 318 | 1218 | 333 | 279 | 420 | 389 | 4290 | 1236 | 809 | 65.5 | 1,788 | 1,914 | 45.2 | 12.7 |
| Peaks | 28 | 0 | 1013 | 769 | 2072 | 523 | 506 | 358 | 344 | 5613 | 905 | 715 | 79.0 | 1,847 | 2,305 | 38.7 | 6.2 |
| Philomel | 66 | 0 | 2844 | 0 | 2445 | 605 | 573 | 762 | 608 | 7903 | 2655 | 1371 | 51.6 | 2,985 | 3,449 | 45.9 | 3.3 |
| Pickthorne | 12 | 5 | 400 | 0 | 492 | 90 | 71 | 95 | 61 | 1226 | 441 | 206 | 46.7 | 567 | 490 | 36.3 | 15.2 |
| Port Edgar | 64 | 17 | 1828 | 32 | 1825 | 602 | 560 | 602 | 630 | 6160 | 1800 | 1407 | 78.2 | 2,450 | 2,462 | 57.4 | 10.9 |
| Port Howard | 429 | 105 | 14871 | 411 | 9388 | 3419 | 2671 | 4314 | 3529 | 39137 | 14198 | 8843 | 62.3 | 18,264 | 18,701 | 48.4 | 9.8 |
| Port North | 53 | 33 | 1810 | 175 | 1459 | 150 | 200 | 321 | 282 | 4483 | 1605 | 1085 | 67.6 | 2,467 | 2,135 | 44.0 | 10.2 |
| Port Stephens | 86 | 95 | 3411 | 100 | 2427 | 846 | 556 | 1062 | 689 | 9272 | 3449 | 2041 | 59.2 | 4,534 | 4,357 | 45.0 | 10.6 |
| Rincon Ridge | 96 | 35 | 2305 | 77 | 2047 | 890 | 635 | 951 | 821 | 7857 | 2667 | 1875 | 70.3 | 3,608 | 3,272 | 52.0 | 18.1 |
| Rum Station | 4 | 0 | 150 | 230 | 185 | 64 | 65 | 62 | 70 | 830 | 183 | 132 | 72.1 | 534 | 444 | 24.7 | 35.6 |
| Shallow Bay | 42 | 19 | 1209 | 0 | 1237 | 200 | 200 | 308 | 258 | 3473 | 1155 | 585 | 50.6 | 1,475 | 1,409 | 39.7 | 5.5 |
| Shallow Harbour | 41 | 10 | 1105 | 68 | 638 | 343 | 118 | 396 | 327 | 3046 | 1100 | 744 | 67.6 | 1,578 | 1,516 | 47.1 | 12.6 |
| Sheffield | 40 | 9 | 1361 | 0 | 725 | 281 | 268 | 351 | 276 | 3311 | 1231 | 795 | 64.6 | 1,465 | 1,642 | 54.3 | 5.4 |
| South Harbour | 0 | 0 | 0 | 1088 | 1291 | 70 | 183 | 84 | 283 | 2999 | 300 | 164 | 54.7 | 1,256 | 1,158 | 13.1 | 5.3 |
| Spring Point | 13 | 0 | 1203 | 0 | 70 | 385 | 0 | 475 | 0 | 2146 | 1200 | 882 | 73.5 | 1,633 | 1,588 | 54.0 | 5.0 |
| Stoney Ridge | 36 | 12 | 980 | 0 | 759 | 236 | 154 | 266 | 225 | 2668 | 949 | 503 | 53.0 | 1,178 | 1,216 | 42.7 | 16.7 |
| Teal River | 23 | 9 | 925 | 0 | 1753 | 349 | 252 | 368 | 305 | 3984 | 910 | 692 | 76.0 | 1,743 | 1,274 | 39.7 | 2.8 |
| West Lagoons | 36 | 70 | 1318 | 0 | 590 | 170 | 340 | 253 | 225 | 3002 | 1248 | 606 | 48.6 | 1,510 | 1,488 | 40.1 | 2.8 |
| Westley | 28 | 10 | 860 | 0 | 765 | 218 | 191 | 286 | 234 | 2592 | 825 | 552 | 66.9 | 1,060 | 1,078 | 52.1 | 10.6 |
| White Rock | 0 | 0 | 0 | 0 | 0 | 0 | 0 | 0 | 0 | 0 | 0 | 0 | N/A | N/A | N/A | N/A | N/A |
| TOTALS | 1,840 | 586 | 60,407 | 5,172 | 50,243 | 14,617 | 11,771 | 17,895 | 13,860 | 176,391 | 57,717 | 36,259 | 62.8 | 79,597 | 80,196 | 44.9 | 10.3 |

Note: 1 ~ Reproductive Efficiency % - lambs born as % of all ewes over 18 months of age at time of mating

2 ~ Estimated overall sheep death rate % = unexplained sheep population change 2012 to 2013 = assumed death rate

| WEST | WOOL CLIP (kg's) | SHEEP SHORN | | | Average Fleece Weight (kgs) | Average Greasy wool (kgs) per ha |
|-------------------|---------------------|---------------|----------------|----------------|--------------------------------------|---|
| | | HOGGETS | OTHERS | TOTAL | | |
| FARM NAME | | | | | | |
| Albemarle Station | 20,055 | 827 | 4976 | 5803 | 3.46 | 1.24 |
| Bold Cove | 18,735 | 871 | 3634 | 4505 | 4.16 | 1.93 |
| Boundary | 200 | 4 | 179 | 183 | 1.09 | 0.30 |
| Coast Ridge | 21,721 | 844 | 4180 | 5024 | 4.32 | 1.73 |
| Crooked Inlet | 9,862 | 582 | 2146 | 2728 | 3.62 | 1.73 |
| Doyle | 9,477 | 639 | 1713 | 2352 | 4.03 | 0.85 |
| Dunbar | 14,171 | 761 | 3884 | 4645 | 3.05 | 1.10 |
| Dunnose Head | 10,080 | 477 | 2023 | 2500 | 4.03 | 1.79 |
| Fern Ridge | 8,027 | 513 | 1784 | 2297 | 3.49 | 1.78 |
| Green Hill | 38,548 | 1192 | 8453 | 9645 | 4.00 | 1.06 |
| Harps | 14,210 | 775 | 3463 | 4238 | 3.35 | 0.70 |
| Lake Sullivan | 23,995 | 879 | 4957 | 5836 | 4.11 | 2.07 |
| Lakelands | 17,492 | 504 | 3750 | 4254 | 4.11 | 1.93 |
| Leicester Creek | 10,287 | 474 | 2512 | 2986 | 3.45 | 0.73 |
| Main Point | 15,580 | 612 | 3311 | 3923 | 3.97 | 2.24 |
| Peaks | 22,649 | 1222 | 5081 | 6303 | 3.59 | 2.61 |
| Philomel | 29,980 | 1178 | 5863 | 7041 | 4.26 | 2.06 |
| Pickthorne | 4,520 | 161 | 1032 | 1193 | 3.79 | 0.95 |
| Port Edgar | 24,148 | 1177 | 4606 | 5783 | 4.18 | 1.51 |
| Port Howard | 136,268 | 7237 | 28829 | 36066 | 3.78 | 1.60 |
| Port North | 15,207 | 488 | 3936 | 4424 | 3.44 | 2.34 |
| Port Stephens | 31,432 | 1473 | 7291 | 8764 | 3.59 | 1.37 |
| Rincon Ridge | 32,865 | 1603 | 6461 | 8064 | 4.08 | 2.50 |
| Rum Station | 1,882 | 129 | 530 | 659 | 2.86 | 0.63 |
| Shallow Bay | 11,172 | 400 | 2709 | 3109 | 3.59 | 2.23 |
| Shallow Harbour | 10,571 | 721 | 2461 | 3182 | 3.32 | 1.31 |
| Sheffield | 7,486 | 549 | 2402 | 2951 | 2.54 | 1.34 |
| South Harbour | 15,124 | 183 | 3418 | 3601 | 4.20 | 1.65 |
| Spring Point | 8,802 | 463 | 1733 | 2196 | 4.01 | 1.15 |
| Stoney Ridge | 10,357 | 390 | 1775 | 2165 | 4.78 | 0.55 |
| Teal River | 13,304 | 599 | 3074 | 3673 | 3.62 | 1.29 |
| West Lagoons | 9,759 | 831 | 2319 | 3150 | 3.10 | 1.40 |
| Westley | 8,640 | 440 | 1837 | 2277 | 3.79 | 1.30 |
| White Rock | 0 | 0 | 0 | 0 | N/A | N/A |
| TOTALS | 626,606 | 29,198 | 136,322 | 165,520 | 3.79 | 1.45 |

| STOCK MOVEMENTS (DISPOSAL AND ACQUISITION) | | | | | | | | | | | | |
|--|---------------|---------------|-------------------|------------------------------|------------|------------|--------------------|----------------------------|----------|----------|------------------|--|
| SHEEP TO THE ABATTOIR | OTHERS | TOTAL | SHEEP ACQUIRED | CATTLE TO THE ABATTOIR | OTHERS | TOTAL | CATTLE ACQUIRED | PIGS TO THE ABATTOIR | OTHERS | TOTAL | PIGS ACQUIRED | |
| 0 | 200 | 200 | 0 | 0 | 0 | 0 | 0 | 0 | 0 | 0 | 0 | |
| 966 | 656 | 1622 | 68 | 3 | 17 | 20 | 0 | 0 | 0 | 0 | 2 | |
| 0 | 0 | 0 | 0 | 0 | 3 | 3 | 0 | 0 | 0 | 0 | 0 | |
| 342 | 1868 | 2210 | 471 | 9 | 0 | 9 | 0 | 0 | 0 | 0 | 0 | |
| 0 | 260 | 260 | 0 | 8 | 20 | 28 | 0 | 0 | 0 | 0 | 0 | |
| 148 | 0 | 148 | 410 | 0 | 0 | 0 | 0 | 0 | 0 | 0 | 0 | |
| 336 | 263 | 599 | 14 | 0 | 4 | 4 | 1 | 0 | 0 | 0 | 0 | |
| 278 | 797 | 1075 | 14 | 0 | 0 | 0 | 0 | 0 | 0 | 0 | 0 | |
| 122 | 100 | 222 | 0 | 4 | 0 | 4 | 20 | 0 | 0 | 0 | 0 | |
| 331 | 355 | 686 | 1706 | 0 | 1 | 1 | 0 | 0 | 0 | 0 | 0 | |
| 230 | 0 | 230 | 0 | 0 | 0 | 0 | 0 | 0 | 0 | 0 | 0 | |
| 220 | 360 | 580 | 324 | 0 | 15 | 15 | 0 | 0 | 0 | 0 | 0 | |
| 0 | 136 | 136 | 0 | 0 | 2 | 2 | 0 | 0 | 0 | 0 | 0 | |
| 119 | 36 | 155 | 60 | 2 | 1 | 3 | 1 | 0 | 0 | 0 | 0 | |
| 0 | 88 | 88 | 0 | 0 | 6 | 6 | 0 | 0 | 0 | 0 | 0 | |
| 520 | 103 | 623 | 318 | 16 | 8 | 24 | 1 | 0 | 0 | 0 | 0 | |
| 331 | 70 | 401 | 12 | 0 | 2 | 2 | 0 | 0 | 0 | 0 | 0 | |
| 0 | 88 | 88 | 0 | 0 | 0 | 0 | 0 | 0 | 0 | 0 | 0 | |
| 429 | 373 | 802 | 0 | 0 | 0 | 0 | 0 | 0 | 0 | 0 | 0 | |
| 3153 | 1804 | 4957 | 29 | 40 | 27 | 67 | 0 | 0 | 0 | 0 | 0 | |
| 347 | 347 | 694 | 0 | 0 | 4 | 4 | 0 | 0 | 3 | 3 | 0 | |
| 770 | 717 | 1487 | 3 | 24 | 10 | 34 | 0 | 0 | 0 | 0 | 0 | |
| 233 | 430 | 663 | 4 | 0 | 0 | 0 | 0 | 0 | 0 | 0 | 0 | |
| 0 | 119 | 119 | 472 | 0 | 0 | 0 | 0 | 0 | 0 | 0 | 0 | |
| 88 | 321 | 409 | 1 | 0 | 0 | 0 | 0 | 0 | 0 | 0 | 0 | |
| 394 | 299 | 693 | 2 | 13 | 4 | 17 | 0 | 0 | 0 | 0 | 0 | |
| 249 | 157 | 406 | 3 | 0 | 1 | 1 | 0 | 0 | 0 | 0 | 0 | |
| 440 | 599 | 1039 | 273 | 0 | 7 | 7 | 0 | 0 | 0 | 0 | 0 | |
| 188 | 882 | 1070 | 138 | 0 | 2 | 2 | 0 | 0 | 0 | 0 | 0 | |
| 0 | 30 | 30 | 0 | 0 | 10 | 10 | 0 | 0 | 0 | 0 | 0 | |
| 0 | 325 | 325 | 0 | 0 | 6 | 6 | 0 | 0 | 0 | 0 | 0 | |
| 330 | 230 | 560 | 0 | 0 | 0 | 0 | 0 | 0 | 0 | 0 | 0 | |
| 0 | 145 | 145 | 0 | 0 | 7 | 7 | 1 | 0 | 0 | 0 | 0 | |
| 0 | 0 | 0 | 0 | 29 | 4 | 33 | 0 | 0 | 0 | 0 | 0 | |
| 10,564 | 12,158 | 22,722 | 4,322 | 148 | 161 | 309 | 24 | 0 | 3 | 3 | 2 | |

Note - Wool Figures for Peaks includes Golding Island

| ISLANDS | | HECTARES | | | | FARM POPULATION | DOGS | HORSES | POULTRY |
|---------------------|-------------------|--------------------|---------------|--|---------------|-----------------|-----------|-----------|------------|
| FARM NAME | OWNER | EAR MARK | TOTAL FARM | PERENNIAL PASTURE sown in last 12 months | ANNUAL FORAGE | | | | |
| Beaver | S Poncet | Plain | 3,907 | 0 | 0 | 3 | 0 | 0 | 0 |
| Bleaker | M & P Rendell | Plain | 2,195 | 0 | 0 | 2 | 0 | 0 | 27 |
| Carcass | R McGill | Fore Bayonet | 1,720 | 0 | 0 | 2 | 1 | 0 | 0 |
| George Island Group | C & L May | Plain | 9,126 | 0 | 0 | 5 | 4 | 10 | 14 |
| Golding | L Hirtle | End Fork | 3,445 | 0 | 0 | 0 | 0 | 0 | 0 |
| Great & Swan | R & N Poole | End Double Swallow | 10,000 | 0 | 0 | 0 | 0 | 0 | 0 |
| Lively | S & C Poole | Plain | 7,689 | 0 | 0 | 4 | 3 | 0 | 4 |
| Pebble | Dean Bros | Back Bayonet | 10,490 | 0 | 0 | 3 | 8 | 28 | 47 |
| Saunders | D Pole-Evans | Fore Fork | 12,500 | 0 | 8 | 5 | 19 | 25 | 213 |
| Weddell | Weddle Island Ltd | End Fork | 25,589 | 0 | 0 | 0 | 0 | 3 | 0 |
| West Point | R & L Napier | Back Square | 1,400 | 0 | 0 | 2 | 0 | 0 | 0 |
| TOTALS | | | 88,061 | 0 | 8 | 26 | 35 | 66 | 305 |

| SUMMARY | FLEECE WEIGHT RANGE | TOTAL HECTARES | TOTAL PERENNIAL PASTURE sown in last 12 months | TOTAL ANNUAL FORAGE | TOTAL FARM POPULATION | TOTAL DOGS | TOTAL HORSES | TOTAL POULTRY |
|---------------|---------------------|------------------|--|---------------------|-----------------------|------------|--------------|---------------|
| EAST FALKLAND | 1.78 - 5.13 | 600,772 | 110.0 | 590 | 177 | 241 | 298 | 1,132 |
| WEST FALKLAND | 2.71 - 4.65 | 430,922 | 111.0 | 42 | 105 | 140 | 78 | 724 |
| ISLANDS | 3.46 - 5.74 | 88,061 | 0.0 | 8 | 26 | 35 | 66 | 305 |
| TOTALS | 1.78 - 5.71 | 1,119,755 | 221.0 | 639 | 308 | 416 | 442 | 2,161 |

| ISLANDS | CATTLE | | | | | | | | Sales & Disposals (excluding culls) | Beef utilised % |
|---------------------|-------------|------------|--------------|------------|------------|-------------|-------------|------------------------------------|-------------------------------------|-----------------|
| | DAIRY BULLS | DAIRY COWS | DAIRY CALVES | BEEF BULLS | BEEF COWS | BEEF STEERS | BEEF CALVES | TOTAL CATTLE ON FARM AT 31.05.2013 | | |
| Beaver | 0 | 0 | 0 | 0 | 0 | 0 | 0 | 0 | N/A | N/A |
| Bleaker | 0 | 0 | 0 | 0 | 51 | 0 | 9 | 60 | 29 | 32.6 |
| Carcass | 1 | 11 | 9 | 0 | 0 | 6 | 0 | 27 | 4 | 12.9 |
| George Island Group | 0 | 0 | 0 | 3 | 20 | 6 | 10 | 39 | 1 | 2.5 |
| Golding | 0 | 0 | 0 | 0 | 0 | 0 | 0 | 0 | N/A | N/A |
| Great & Swan | 0 | 0 | 0 | 0 | 0 | 0 | 0 | 0 | N/A | N/A |
| Lively | 0 | 0 | 0 | 0 | 0 | 0 | 0 | 0 | 5 | N/A |
| Pebble | 1 | 28 | 9 | 0 | 0 | 11 | 10 | 59 | 3 | 4.8 |
| Saunders | 0 | 0 | 0 | 7 | 168 | 19 | 40 | 234 | 84 | 26.4 |
| Weddell | 0 | 0 | 0 | 1 | 18 | 0 | 2 | 21 | N/A | N/A |
| West Point | 1 | 10 | 0 | 0 | 0 | 4 | 0 | 15 | 4 | 21.1 |
| TOTALS | 3 | 49 | 18 | 11 | 257 | 46 | 71 | 455 | 130 | 22.2 |

| CALF MARKING | | |
|--------------------|---------------|----------------|
| COWS MATED IN 2012 | CALVES MARKED | Calf Marking % |
| 0 | 0 | N/A |
| 33 | 9 | 27.3 |
| 10 | 9 | 90.0 |
| 11 | 10 | 90.9 |
| 0 | 0 | N/A |
| 0 | 0 | N/A |
| 0 | 0 | N/A |
| 23 | 10 | 43.5 |
| 112 | 40 | 35.7 |
| 0 | 0 | N/A |
| 0 | 0 | N/A |
| 189 | 78 | 41.3 |

| PIGS | | | |
|----------|--------------|----------|----------------------------------|
| BOARS | SOWS & GILTS | OTHERS | TOTAL PIGS ON FARM AT 31.05.2013 |
| 0 | 0 | 0 | 0 |
| 0 | 0 | 0 | 0 |
| 0 | 0 | 0 | 0 |
| 0 | 0 | 0 | 0 |
| 0 | 0 | 0 | 0 |
| 0 | 0 | 0 | 0 |
| 0 | 0 | 0 | 0 |
| 0 | 0 | 0 | 0 |
| 0 | 0 | 2 | 2 |
| 0 | 0 | 0 | 0 |
| 0 | 0 | 0 | 0 |
| 0 | 0 | 2 | 2 |

| SUMMARY | TOTAL DAIRY BULLS | TOTAL DAIRY COWS | DAIRY CALVES | TOTAL BEEF BULLS | TOTAL BEEF COWS | BEEF STEERS | BEEF CALVES | TOTAL CATTLE ON FARMS AT 31.05.2012 | Sales & Disposals (excluding culls) | Beef utilised % |
|---------------|-------------------|------------------|--------------|------------------|-----------------|-------------|-------------|-------------------------------------|-------------------------------------|-----------------|
| | EAST FALKLAND | 4 | 154 | 36 | 57 | 1,376 | 565 | 436 | 2,628 | 592 |
| WEST FALKLAND | 4 | 78 | 19 | 16 | 631 | 208 | 190 | 1,146 | 256 | 18.3 |
| ISLANDS | 3 | 49 | 18 | 11 | 257 | 46 | 71 | 455 | 130 | 22.2 |
| TOTALS | 11 | 281 | 73 | 84 | 2,264 | 819 | 697 | 4,229 | 978 | 18.8 |

| TOTAL EWES MATED IN 2011 | TOTAL LAMBS MARKED | Average Lamb Marking % |
|--------------------------|--------------------|------------------------|
| 751 | 497 | 66.2 |
| 308 | 205 | 66.6 |
| 189 | 78 | 41.3 |
| 1,248 | 780 | 62.5 |

| TOTAL BOARS | TOTAL SOWS & GILTS | TOTAL OTHERS | TOTAL PIGS ON FARMS AT 31.05.2012 |
|-------------|--------------------|--------------|-----------------------------------|
| 5 | 20 | 97 | 122 |
| 1 | 2 | 0 | 3 |
| 0 | 0 | 2 | 2 |
| 6 | 22 | 99 | 127 |

| ISLANDS | RAMS | | MATURE EWES | | MATURE WETHERS | SHEARLINGS | | HOGGETS | | TOTAL SHEEP ON FARM AT 31.05.2013 |
|---------------------|------------|-----------|---------------|--------------|----------------|--------------|--------------|--------------|--------------|-----------------------------------|
| | MATURE | HOGGETS | BREEDING | NOT BREEDING | | EWES | WETHERS | EWES | WETHERS | |
| FARM NAME | | | | | | | | | | |
| Beaver | 5 | 1 | 99 | 15 | 36 | 15 | 30 | 31 | 24 | 256 |
| Bleaker | 18 | 0 | 563 | 0 | 7 | 69 | 0 | 209 | 95 | 961 |
| Carcass | 1 | 0 | 100 | 162 | 160 | 0 | 0 | 0 | 0 | 423 |
| George Island Group | 98 | 0 | 3300 | 35 | 101 | 400 | 0 | 950 | 528 | 5412 |
| Golding | 8 | 11 | 383 | 0 | 0 | 21 | 4 | 169 | 169 | 765 |
| Great & Swan | 14 | 0 | 561 | 15 | 160 | 30 | 100 | 6 | 4 | 890 |
| Lively | 30 | 0 | 1391 | 0 | 720 | 0 | 222 | 427 | 486 | 3276 |
| Pebble | 90 | 16 | 3278 | 0 | 2555 | 435 | 364 | 828 | 722 | 8288 |
| Saunders | 111 | 25 | 2124 | 0 | 1444 | 503 | 352 | 519 | 428 | 5506 |
| Weddell | 3 | 2 | 301 | 0 | 177 | 0 | 15 | 49 | 10 | 557 |
| West Point | 0 | 0 | 450 | 0 | 152 | 106 | 92 | 0 | 0 | 800 |
| TOTALS | 378 | 55 | 12,550 | 227 | 5,512 | 1,579 | 1,179 | 3,188 | 2,466 | 27,134 |

| LAMB MARKING | | | Ewes over 18 months 2012 | Ewes over 18 months 2013 | Reproductive Efficiency % | Estimated Overall Sheep Death Rate % |
|--------------------|--------------|----------------|--------------------------|--------------------------|---------------------------|--------------------------------------|
| EWES MATED IN 2012 | LAMBS MARKED | Lamb Marking % | | | | |
| 97 | 60 | 61.9 | 144 | 129 | 41.7 | N/A |
| 600 | 404 | 67.3 | 646 | 632 | 62.5 | 10.9 |
| 100 | 120 | 120.0 | 302 | 262 | 39.7 | 5.6 |
| 3320 | 2777 | 83.6 | 3,734 | 3,735 | 74.4 | 9.0 |
| 403 | 375 | 93.1 | 415 | 404 | 90.4 | 6.7 |
| 0 | 10 | N/A | 563 | 606 | 1.8 | 8.6 |
| 1391 | 913 | 65.6 | 1,151 | 1,391 | 79.3 | 10.0 |
| 2947 | 1765 | 59.9 | 3,769 | 3,713 | 46.8 | 5.2 |
| 2479 | 972 | 39.2 | 3,423 | 2,627 | 28.4 | 0.6 |
| 301 | 93 | 30.9 | 340 | 301 | 27.4 | 6.2 |
| 0 | 0 | N/A | 538 | 556 | N/A | 1.0 |
| 11,638 | 7,489 | 64.3 | 15,025 | 14,356 | 49.8 | 5.9 |

Note: 1 ~ Reproductive Efficiency % - lambs born as % of all ewes over 18 months of age at time of mating
2 ~ Estimated overall sheep death rate % = unexplained sheep population change 2012 to 2013 = assumed death rate

| SUMMARY | TOTAL MATURE RAMS | TOTAL RAM HOGGETS | TOTAL BREEDING EWES | TOTAL EWES (NOT BREEDING) | TOTAL MATURE WETHERS | TOTAL SHEARLING EWES | TOTAL SHEARLING WETHERS | TOTAL EWE HOGGETS | TOTAL WETHER HOGGETS | TOTAL SHEEP ON FARMS AT 31.05.2012 |
|---------------|-------------------|-------------------|---------------------|---------------------------|----------------------|----------------------|-------------------------|-------------------|----------------------|------------------------------------|
| EAST FALKLAND | 3,695 | 1,374 | 120,619 | 5,232 | 45,898 | 29,323 | 13,696 | 36,322 | 26,253 | 282,412 |
| WEST FALKLAND | 1,840 | 586 | 60,407 | 5,172 | 50,243 | 14,617 | 11,771 | 17,895 | 13,860 | 176,391 |
| ISLANDS | 378 | 55 | 12,550 | 227 | 5,512 | 1,579 | 1,179 | 3,188 | 2,466 | 27,134 |
| TOTALS | 5,913 | 2,015 | 193,576 | 10,631 | 101,653 | 45,519 | 26,646 | 57,405 | 42,579 | 485,937 |

| TOTAL EWES MATED IN 2011 | TOTAL LAMBS MARKED | Average Lamb Marking % | Ewes over 18 months 2011 | Ewes over 18 months 2012 | Average Reproductive Efficiency % | Average Overall Sheep Death Rate % |
|--------------------------|--------------------|------------------------|--------------------------|--------------------------|-----------------------------------|------------------------------------|
| 119,571 | 82,642 | 69.1 | 154,821 | 155,174 | 53.3 | 9.4 |
| 57,717 | 36,259 | 62.8 | 79,597 | 80,196 | 44.9 | 10.3 |
| 11,638 | 7,489 | 64.3 | 15,025 | 14,356 | 49.8 | 5.9 |
| 188,926 | 126,390 | 66.9 | 249,443 | 249,726 | 50.7 | 9.5 |

| ISLANDS | WOOL CLIP (kg's) | SHEEP SHORN | | | Average Fleece Weight (kgs) | Average Greasy wool (kgs) per ha |
|---------------------|------------------|--------------|---------------|---------------|-----------------------------|----------------------------------|
| | | HOGGETS | OTHERS | TOTAL | | |
| FARM NAME | | | | | | |
| Beaver | 747 | 52 | 157 | 209 | 3.57 | 0.19 |
| Bleaker | 3,570 | 271 | 580 | 851 | 4.20 | 1.63 |
| Carcass | 2,440 | 0 | 443 | 443 | 5.51 | 1.42 |
| George Island Group | 22,984 | 1503 | 3569 | 5072 | 4.53 | 2.52 |
| Golding | N/A | N/A | N/A | N/A | N/A | N/A |
| Great & Swan | 5,019 | 197 | 744 | 941 | 5.33 | 0.50 |
| Lively | 14,015 | 527 | 2568 | 3095 | 4.53 | 1.82 |
| Pebble | 24,143 | 789 | 6117 | 6906 | 3.50 | 2.30 |
| Saunders | 21,152 | 881 | 4984 | 5865 | 3.61 | 1.69 |
| Weddell | 2,848 | 35 | 494 | 529 | 5.38 | 0.11 |
| West Point | 4,882 | 198 | 744 | 942 | 5.18 | 3.49 |
| TOTALS | 101,800 | 4,453 | 20,400 | 24,853 | 4.10 | 1.16 |

| STOCK MOVEMENTS (DISPOSAL AND ACQUISITION) | | | | | | | | | | | |
|--|--------------|--------------|----------------|------------------------|-----------|------------|-----------------|----------------------|----------|----------|---------------|
| SHEEP TO THE ABATTOIR | OTHERS | TOTAL | SHEEP ACQUIRED | CATTLE TO THE ABATTOIR | OTHERS | TOTAL | CATTLE ACQUIRED | PIGS TO THE ABATTOIR | OTHERS | TOTAL | PIGS ACQUIRED |
| 0 | 48 | 48 | 0 | 0 | 0 | 0 | 0 | 0 | 0 | 0 | 0 |
| 287 | 6 | 293 | 9 | 18 | 12 | 30 | 0 | 0 | 0 | 0 | 0 |
| 81 | 56 | 137 | 0 | 0 | 4 | 4 | 0 | 0 | 0 | 0 | 0 |
| 2175 | 90 | 2265 | 19 | 0 | 1 | 1 | 0 | 0 | 0 | 0 | 0 |
| 0 | 354 | 354 | 0 | 0 | 0 | 0 | 0 | 0 | 0 | 0 | 0 |
| 0 | 26 | 26 | 0 | 0 | 0 | 0 | 0 | 0 | 0 | 0 | 0 |
| 288 | 324 | 612 | 0 | 5 | 0 | 5 | 0 | 0 | 0 | 0 | 0 |
| 563 | 128 | 691 | 0 | 0 | 3 | 3 | 0 | 0 | 0 | 0 | 0 |
| 1005 | 693 | 1698 | 0 | 9 | 75 | 84 | 0 | 0 | 1 | 1 | 1 |
| 0 | 77 | 77 | 0 | 0 | 0 | 0 | 0 | 0 | 0 | 0 | 0 |
| 134 | 8 | 142 | 0 | 0 | 4 | 4 | 1 | 0 | 0 | 0 | 0 |
| 4,533 | 1,810 | 6,343 | 28 | 32 | 99 | 131 | 1 | 0 | 1 | 1 | 1 |

Note - Wool Figures for Golding Island is included with Peaks

| SUMMARY | TOTAL WOOL CLIP (kg's) | TOTAL HOGGETS SHORN | TOTAL OTHERS SHORN | TOTAL SHEEP SHORN | Average Fleece Weight (kgs) | Average Greasy wool (kgs) per ha |
|---------------|------------------------|---------------------|--------------------|-------------------|-----------------------------|----------------------------------|
| EAST FALKLAND | 977,303 | 54,648 | 210,285 | 264,933 | 3.69 | 1.63 |
| WEST FALKLAND | 626,606 | 29,198 | 136,322 | 165,520 | 3.79 | 1.45 |
| ISLANDS | 101,800 | 4,453 | 20,400 | 24,853 | 4.10 | 1.16 |
| TOTALS | 1,705,709 | 88,299 | 367,007 | 455,306 | 3.75 | 1.52 |

| TOTAL SHEEP TO THE ABATTOIR | TOTAL OTHERS | TOTAL SHEEP DISPOSED OF | TOTAL SHEEP ACQUIRED | TOTAL CATTLE TO THE ABATTOIR | TOTAL OTHERS | TOTAL CATTLE DISPOSED OF | TOTAL CATTLE ACQUIRED | TOTAL PIGS TO THE ABATTOIR | TOTAL OTHERS | TOTAL PIGS DISPOSED OF | TOTAL PIGS ACQUIRED |
|-----------------------------|---------------|-------------------------|----------------------|------------------------------|--------------|--------------------------|-----------------------|----------------------------|--------------|------------------------|---------------------|
| 43,499 | 11,617 | 55,116 | 3,881 | 392 | 243 | 635 | 182 | 128 | 23 | 151 | 9 |
| 10,564 | 12,158 | 22,722 | 4,322 | 148 | 161 | 309 | 24 | 0 | 3 | 3 | 2 |
| 4,533 | 1,810 | 6,343 | 28 | 32 | 99 | 131 | 1 | 0 | 1 | 1 | 1 |
| 58,596 | 25,585 | 84,181 | 8,231 | 572 | 503 | 1,075 | 207 | 128 | 27 | 155 | 12 |

Archives
Jeremy Moore Avenue
Stanley



Department of Agriculture

Falkland Islands

Farming Statistics

2013 – 2014

Prepared from information furnished in accordance with the Agricultural Return Ordinance.

| EAST FARM NAME | OWNER | EAR MARK | HECTARES | | | FARM POPULATION | DOGS | HORSES | POULTRY |
|--------------------|------------------------|-------------------------|----------------|--|---------------|-----------------|------------|------------|------------|
| | | | TOTAL FARM | PERENNIAL PASTURE sown in last 12 months | ANNUAL FORAGE | | | | |
| Belonga-us Station | N Goodwin | Fore Bayonet | 753 | 0 | 0 | 0 | 0 | 0 | 0 |
| Berkley Sound | J Cheek | End Clover | 21,937 | 0 | 8 | 4 | 3 | 0 | 11 |
| Blue Beach | H Grierson | End Double Swallow | 6,961 | 0 | 64 | 3 | 12 | 3 | 25 |
| Bluff Cove | K Kilmartin | Fore Bayonet & Back Nip | 13,784 | 0 | 0 | 3 | 0 | 4 | 0 |
| Brookfield | T McPhee | End Square | 4,067 | 0 | 0 | 3 | 15 | 5 | 48 |
| Cape Dolphin | Cape Dolphin Ltd | End Square | 4,705 | 2 | 0 | 2 | 0 | 0 | 7 |
| Corriedale | R & M Goodwin | End Square | 3,228 | 0 | 0 | 0 | 0 | 0 | 0 |
| Elephant Beach | EBF Ltd | End Fork | 8,400 | 0 | 0 | 1 | 3 | 0 | 0 |
| Estancia | E Heathman | Fore Split | 5,271 | 0 | 0 | 2 | 3 | 0 | 17 |
| Evelyn Station | I Davis | Fore Bayonet | 11,204 | 0 | 0 | 2 | 4 | 2 | 35 |
| Fitzroy | Falklands Landholdings | End Double Swallow | 27,265 | 0 | 46 | 14 | 5 | 0 | 30 |
| Fitzroy River | N Rowlands | Double Forebit | 9,308 | 0 | 0 | 1 | 0 | 0 | 0 |
| Gibraltar Station | R M Pitaluga & Co Ltd | Fore Bayonet | 21,044 | 0 | 0 | 4 | 0 | 5 | 23 |
| Goose Green | Falkland Landholdings | End Double Swallow | 152,807 | 20 | 66 | 40 | 45 | 35 | 202 |
| Greenfield | S & D Henry | N/A | N/A | N/A | N/A | N/A | N/A | N/A | N/A |
| Head of the Bay | M & S Jones | End Split | 3,309 | 0 | 0 | 2 | 7 | 2 | 21 |
| Home Farm | T Whitney | Double Forebit | 6,232 | 0 | 18 | 4 | 3 | 9 | 5 |
| Hope Cottage | P & S Phillips | End Split | 21,013 | 30 | 114 | 3 | 5 | 2 | 16 |
| Horseshoe Bay | P & M Goss | End Double Swallow | 5,314 | 0 | 0 | 7 | 6 | 15 | 32 |
| Kingsford Valley | M McMullen & A Neate | Back Bayonet | 7,917 | 0 | 0 | 2 | 8 | 0 | 12 |
| Long Island | N Watson | Fore Square | 8,750 | 0 | 0 | 2 | 5 | 11 | 5 |
| Lorenzo Group | M & J Clarke | End Square | 17,287 | 3.75 | 39 | 5 | 5 | 0 | 7 |
| Moss Side | M & D Minnell | End Split | 9,542 | 0 | 8 | 2 | 5 | 13 | 23 |
| Mount Kent | D Whitney | Fore Bayonet | 8,530 | 0 | 0 | 2 | 4 | 0 | 17 |
| Murrell | A & L Lowe | End Fork | 4,047 | 0 | 0 | 4 | 5 | 7 | 37 |
| Newans Station | J Newell | Back Bayonet | 2,904 | 0 | 4 | 0 | 0 | 0 | 32 |
| North Arm | Falkland Landholdings | End Double Swallow | 115,338 | 0 | 95 | 32 | 38 | 13 | 259 |
| Port Louis | P & M Gilding | End Fork | 17,578 | 0 | 0 | 4 | 8 | 54 | 45 |
| Port Sussex | R & T Stevens | End Fork | 5,574 | 0 | 0 | 2 | 12 | 8 | 42 |
| Race Point | J & M Jones | End Double Swallow | 21,689 | 0 | 8 | 6 | 7 | 0 | 0 |
| Rincon Grande | Estate H J Pitaluga | End Split | 10,016 | 0 | 100 | 2 | 5 | 50 | 15 |
| Riverside | K Dobbys | Fore Halfpenny | 4,108 | 0 | 0 | 0 | 0 | 0 | 0 |
| Riverview | J Bagley | End Square | 14,164 | 0 | 0 | 1 | 1 | 0 | 0 |
| Rodeo | M & D Triggs | Front Square | 6,984 | 0 | 0 | 0 | 0 | 2 | 0 |
| Saladero | FIG | Plain | 2,023 | 0 | 15.6 | 4 | 4 | 0 | 10 |
| Sand Bay | FIMCo | - | 109 | 0 | 0 | 0 | 0 | 0 | 0 |
| Smylies | Cantray Ltd | Fore Bayonet | 11,938 | 0 | 0 | 0 | 0 | 0 | 0 |
| Swan Inlet | Swan Inlet Ltd | Fore Split | 273 | 0 | 0.5 | 2 | 1 | 0 | 4 |
| Wreck Point | G & D Dickson | Back Square | 4,654 | 12 | 0 | 2 | 7 | 10 | 11 |
| TOTALS | | | 600,027 | 68 | 586 | 167 | 226 | 250 | 991 |

| EAST | CATTLE | | | | | | Sales & Disposals (excluding culls) | Beef utilised % | CALF MARKING | | | Reproductive Efficiency % | PIGS | | | |
|--------------------|--------------------|------------|--------------|-------------|-------------|------------------------------------|-------------------------------------|-----------------|--------------|---------------|----------------|---------------------------|----------|--------------|------------|----------------------------------|
| | TOTAL DAIRY CATTLE | BEEF BULLS | BEEF COWS | BEEF STEERS | BEEF CALVES | TOTAL CATTLE ON FARM AT 31.05.2014 | | | COWS MATED | CALVES MARKED | Calf Marking % | | BOARS | SOWS & GILTS | OTHERS | TOTAL PIGS ON FARM AT 31.05.2013 |
| Belonga-us Station | 0 | 0 | 0 | 0 | 0 | 0 | N/A | N/A | 0 | 0 | N/A | N/A | 0 | 0 | 0 | 0 |
| Berkley Sound | 0 | 1 | 43 | 8 | 14 | 66 | 9 | 12.0 | 21 | 15 | 71.4 | 34.9 | 1 | 1 | 0 | 2 |
| Blue Beach | 0 | 1 | 98 | 14 | 50 | 163 | 32 | 16.4 | 69 | 50 | 72.5 | 51.0 | 0 | 0 | 0 | 0 |
| Bluff Cove | 0 | 1 | 36 | 16 | 21 | 74 | 2 | 2.6 | 26 | 21 | 80.8 | 58.3 | 0 | 0 | 0 | 0 |
| Brookfield | 36 | 0 | 0 | 17 | 0 | 53 | 4 | 7.0 | 8 | 6 | 75.0 | 17.1 | 2 | 7 | 19 | 28 |
| Cape Dolphin | 0 | 0 | 8 | 28 | 0 | 36 | 54 | 60.0 | 0 | 0 | N/A | N/A | 0 | 0 | 0 | 0 |
| Corriedale | 0 | 0 | 0 | 0 | 0 | 0 | N/A | N/A | 0 | 0 | N/A | N/A | 0 | 0 | 0 | 0 |
| Elephant Beach | 0 | 0 | 0 | 6 | 13 | 19 | 42 | 68.9 | 0 | 0 | N/A | N/A | 0 | 0 | 0 | 0 |
| Estancia | 22 | 0 | 0 | 14 | 4 | 40 | 1 | 2.4 | 7 | 5 | 71.4 | 23.8 | 0 | 0 | 0 | 0 |
| Evelyn Station | 10 | 0 | 0 | 1 | 1 | 12 | N/A | N/A | 2 | 2 | 100.0 | 25.0 | 0 | 0 | 0 | 0 |
| Fitzroy | 0 | 0 | 11 | 0 | 4 | 15 | N/A | N/A | 2 | 2 | 100.0 | 18.2 | 0 | 0 | 0 | 0 |
| Fitzroy River | 0 | 0 | 0 | 0 | 0 | 0 | N/A | N/A | 0 | 0 | N/A | N/A | 0 | 0 | 0 | 0 |
| Gibraltar Station | 0 | 0 | 5 | 3 | 0 | 8 | N/A | N/A | 0 | 0 | N/A | N/A | 0 | 0 | 0 | 0 |
| Goose Green | 0 | 7 | 152 | 43 | 52 | 254 | 89 | 25.9 | 96 | 56 | 58.3 | 36.8 | 0 | 1 | 0 | 1 |
| Greenfield | N/A | N/A | N/A | N/A | N/A | N/A | N/A | N/A | N/A | N/A | N/A | N/A | N/A | N/A | N/A | N/A |
| Head of the Bay | 0 | 0 | 27 | 9 | 10 | 46 | 9 | 16.4 | 13 | 10 | 76.9 | 37.0 | 0 | 0 | 0 | 0 |
| Home Farm | 0 | 1 | 33 | 0 | 22 | 56 | 11 | 16.4 | 24 | 21 | 87.5 | 63.6 | 0 | 2 | 0 | 2 |
| Hope Cottage | 0 | 0 | 120 | 19 | 64 | 203 | 23 | 10.2 | 76 | 63 | 82.9 | 52.5 | 0 | 0 | 2 | 2 |
| Horseshoe Bay | 34 | 2 | 0 | 0 | 0 | 36 | 8 | 18.2 | 0 | 0 | N/A | N/A | 0 | 0 | 0 | 0 |
| Kingsford Valley | 0 | 0 | 0 | 0 | 0 | 0 | N/A | N/A | 0 | 0 | N/A | N/A | 0 | 0 | 0 | 0 |
| Long Island | 0 | 1 | 19 | 6 | 4 | 30 | 2 | 6.3 | 8 | 4 | 50.0 | 21.1 | 0 | 0 | 0 | 0 |
| Lorenzo Group | 0 | 3 | 65 | 12 | 42 | 122 | 17 | 12.2 | 54 | 44 | 81.5 | 67.7 | 0 | 1 | 0 | 1 |
| Moss Side | 8 | 5 | 90 | 2 | 18 | 123 | 25 | 16.9 | 44 | 32 | 72.7 | 33.0 | 0 | 0 | 0 | 0 |
| Mount Kent | 0 | 0 | 0 | 0 | 0 | 0 | N/A | N/A | 0 | 0 | N/A | N/A | 0 | 0 | 0 | 0 |
| Murrell | 36 | 0 | 0 | 18 | 10 | 64 | 6 | 8.6 | 15 | 15 | 100.0 | 51.7 | 0 | 0 | 0 | 0 |
| Newans Station | 0 | 2 | 62 | 14 | 27 | 105 | 13 | 11.0 | 38 | 27 | 71.1 | 43.5 | 0 | 0 | 0 | 0 |
| North Arm | 0 | 5 | 303 | 101 | 147 | 556 | 121 | 17.9 | 193 | 141 | 73.1 | 46.5 | 0 | 0 | 0 | 0 |
| Port Louis | 0 | 2 | 40 | 13 | 18 | 73 | 11 | 13.1 | 18 | 18 | 100.0 | 45.0 | 0 | 0 | 0 | 0 |
| Port Sussex | 0 | 0 | 43 | 21 | 0 | 64 | 2 | 3.0 | 0 | 0 | N/A | N/A | 0 | 0 | 0 | 0 |
| Race Point | 5 | 0 | 22 | 18 | 14 | 59 | 6 | 9.2 | 18 | 14 | 77.8 | 51.9 | 0 | 0 | 0 | 0 |
| Rincon Grande | 3 | 0 | 48 | 31 | 28 | 110 | 72 | 39.6 | 40 | 28 | 70.0 | 54.9 | 0 | 0 | 0 | 0 |
| Riverside | 0 | 0 | 0 | 0 | 0 | 0 | N/A | N/A | 0 | 0 | N/A | N/A | 0 | 0 | 0 | 0 |
| Riverview | 0 | 0 | 0 | 0 | 0 | 0 | N/A | N/A | 0 | 0 | N/A | N/A | 0 | 0 | 25 | 25 |
| Rodeo | 0 | 3 | 24 | 21 | 9 | 57 | N/A | N/A | 0 | 0 | N/A | 0.0 | 0 | 0 | 0 | 0 |
| Saladero | 0 | 13 | 15 | 0 | 10 | 38 | 62 | 62.0 | 30 | 26 | 86.7 | 86.7 | 0 | 0 | 0 | 0 |
| Sand Bay | 0 | 0 | 0 | 0 | 0 | 0 | N/A | N/A | 0 | 0 | N/A | N/A | 0 | 0 | 0 | 0 |
| Smylies | 0 | 0 | 28 | 8 | 4 | 40 | 4 | 9.1 | 4 | 4 | 100.0 | 14.3 | 0 | 0 | 0 | 0 |
| Swan Inlet | 0 | 0 | 9 | 1 | 5 | 15 | 2 | 11.8 | 7 | 5 | 71.4 | 55.6 | 2 | 10 | 75 | 87 |
| Wreck Point | 27 | 0 | 11 | 17 | 5 | 60 | 4 | 6.3 | 10 | 9 | 90.0 | 26.5 | 0 | 0 | 0 | 0 |
| TOTALS | 181 | 47 | 1,312 | 461 | 596 | 2597 | 631 | 19.5 | 823 | 618 | 75.1 | 42.1 | 5 | 22 | 121 | 148 |

| EAST | RAMS | | MATURE EWES | | MATURE WETHERS | SHEARLINGS | | HOGGETS | | TOTAL SHEEP ON FARM AT 31.05.2014 | LAMB MARKING | | | Ewes over 18 months 2013 | Ewes over 18 months 2014 | Reproductive Efficiency % | Estimated Overall Sheep Death Rate % |
|--------------------|--------------|--------------|----------------|--------------|----------------|---------------|---------------|---------------|---------------|-----------------------------------|----------------|--------------------|--------------|--------------------------|--------------------------|---------------------------|--------------------------------------|
| | FARM NAME | MATURE | HOGGETS | BREEDING | | NOT BREEDING | EWES | WETHERS | EWES | | WETHERS | EWES MATED IN 2013 | LAMBS MARKED | | | | |
| Belonga-us Station | 14 | 0 | 468 | 0 | 16 | 12 | 8 | 14 | 16 | 548 | 441 | 284 | 64.4 | 446 | 480 | 63.7 | 10.6 |
| Berkley Sound | 79 | 23 | 3263 | 0 | 2659 | 935 | 680 | 1032 | 932 | 9603 | 3220 | 2365 | 73.4 | 4,098 | 4,198 | 57.7 | 8.5 |
| Blue Beach | 60 | 32 | 2329 | 532 | 344 | 574 | 263 | 743 | 719 | 5596 | 2349 | 1574 | 67.0 | 3,266 | 3,435 | 48.2 | 4.5 |
| Bluff Cove | 21 | 9 | 846 | 285 | 928 | 292 | 239 | 302 | 230 | 3152 | 803 | 651 | 81.1 | 1,182 | 1,423 | 55.1 | 9.6 |
| Brookfield | 25 | 8 | 647 | 0 | 899 | 207 | 165 | 206 | 183 | 2340 | 637 | 392 | 61.5 | 827 | 854 | 47.4 | 1.4 |
| Cape Dolphin | 25 | 0 | 1062 | 0 | 7 | 413 | 6 | 546 | 70 | 2129 | 1154 | 1059 | 91.8 | 1,525 | 1,475 | 69.4 | 5.9 |
| Corriedale | 46 | 0 | 790 | 0 | 280 | 250 | 186 | 320 | 303 | 2175 | 832 | 629 | 75.6 | 1,089 | 1,040 | 57.8 | 17.6 |
| Elephant Beach | 30 | 45 | 1576 | 0 | 0 | 489 | 7 | 641 | 42 | 2830 | 1821 | 1356 | 74.5 | 2,271 | 2,065 | 59.7 | 9.7 |
| Estancia | 20 | 3 | 581 | 0 | 1697 | 109 | 110 | 160 | 170 | 2850 | 565 | 393 | 69.6 | 623 | 690 | 63.1 | 15.3 |
| Evelyn Station | 94 | 13 | 1632 | 100 | 1044 | 332 | 238 | 414 | 308 | 4175 | 1640 | 802 | 48.9 | 2,105 | 2,064 | 38.1 | 16.4 |
| Fitzroy | 221 | 34 | 8484 | 0 | 112 | 1687 | 117 | 1996 | 299 | 12950 | 8484 | 5704 | 67.2 | 10,348 | 10,171 | 55.1 | 12.9 |
| Fitzroy River | 69 | 0 | 1880 | 0 | 245 | 110 | 125 | 195 | 150 | 2774 | 1880 | 571 | 30.4 | 2,120 | 1,990 | 26.9 | 20.0 |
| Gibraltar Station | 105 | 32 | 957 | 2587 | 3212 | 716 | 693 | 672 | 639 | 9613 | 1545 | 1430 | 92.6 | 4,379 | 4,260 | 32.7 | 5.0 |
| Goose Green | 974 | 486 | 34660 | 500 | 11766 | 9725 | 3925 | 11994 | 8684 | 82714 | 35961 | 25463 | 70.8 | 45,488 | 44,885 | 56.0 | 7.0 |
| Greenfield | N/A | N/A | N/A | N/A | N/A | N/A | N/A | N/A | N/A | N/A | N/A | N/A | N/A | N/A | N/A | N/A | N/A |
| Head of the Bay | 41 | 0 | 1467 | 41 | 693 | 421 | 360 | 440 | 380 | 3843 | 1196 | 876 | 73.2 | 1,710 | 1,929 | 51.2 | 3.5 |
| Home Farm | 35 | 2 | 1257 | 75 | 5 | 326 | 20 | 354 | 222 | 2296 | 1481 | 698 | 47.1 | 1,557 | 1,658 | 44.8 | 7.7 |
| Hope Cottage | 112 | 37 | 4845 | 160 | 3 | 1243 | 53 | 1323 | 1174 | 8950 | 4863 | 3015 | 62.0 | 5,778 | 6,248 | 52.2 | 7.9 |
| Horseshoe Bay | 76 | 22 | 1676 | 198 | 1169 | 351 | 274 | 570 | 479 | 4815 | 1594 | 1105 | 69.3 | 1,972 | 2,225 | 56.0 | 5.1 |
| Kingsford Valley | 74 | 1 | 2424 | 0 | 80 | 0 | 432 | 780 | 666 | 4457 | 2424 | 1446 | 59.7 | 2,406 | 2,424 | 60.1 | 8.2 |
| Long Island | 45 | 7 | 789 | 55 | 559 | 246 | 230 | 223 | 183 | 2337 | 835 | 581 | 69.6 | 1,120 | 1,090 | 51.9 | 19.1 |
| Lorenzo Group | 44 | 0 | 1534 | 78 | 977 | 408 | 320 | 429 | 338 | 4128 | 1444 | 749 | 51.9 | 2,103 | 2,020 | 35.6 | 15.8 |
| Moss Side | 51 | 3 | 1856 | 68 | 1859 | 583 | 498 | 651 | 559 | 6128 | 1733 | 1367 | 78.9 | 2,431 | 2,507 | 56.2 | 6.9 |
| Mount Kent | 28 | 8 | 496 | 33 | 395 | 80 | 77 | 144 | 119 | 1380 | 479 | 295 | 61.6 | 550 | 609 | 53.6 | N/A |
| Murrell | 26 | 0 | 831 | 0 | 902 | 300 | 316 | 357 | 327 | 3059 | 882 | 684 | 77.6 | 1,164 | 1,131 | 58.8 | 10.3 |
| Newans Station | 6 | 3 | 202 | 0 | 14 | 0 | 0 | 33 | 15 | 273 | 236 | 123 | 52.1 | 236 | 202 | 52.1 | 13.6 |
| North Arm | 548 | 328 | 23635 | 270 | 4877 | 5457 | 2466 | 6710 | 5089 | 49380 | 24255 | 17472 | 72.0 | 30,626 | 29,362 | 57.0 | 9.8 |
| Port Louis | 147 | 40 | 3643 | 150 | 529 | 1186 | 520 | 1192 | 796 | 8203 | 3702 | 2691 | 72.7 | 4,700 | 4,979 | 57.3 | 13.5 |
| Port Sussex | 57 | 0 | 2330 | 342 | 460 | 591 | 571 | 712 | 646 | 5709 | 2052 | 1358 | 66.2 | 2,964 | 3,263 | 45.8 | 2.9 |
| Race Point | 58 | 0 | 2193 | 100 | 1836 | 694 | 663 | 801 | 732 | 7077 | 2167 | 1533 | 70.7 | 2,822 | 2,987 | 54.3 | 6.0 |
| Rincon Grande | 90 | 17 | 2050 | 250 | 410 | 718 | 681 | 890 | 843 | 5949 | 2713 | 2252 | 83.0 | 3,614 | 3,018 | 62.3 | 8.1 |
| Riverside | 12 | 0 | 439 | 45 | 425 | 150 | 122 | 160 | 160 | 1513 | 380 | 333 | 87.6 | 512 | 634 | 65.0 | N/A |
| Riverview | 60 | 25 | 1392 | 0 | 1154 | 244 | 185 | 332 | 286 | 3678 | 1200 | 754 | 62.8 | 2064 | 1,636 | 36.5 | 25.9 |
| Rodeo | 46 | 0 | 1290 | 0 | 372 | 0 | 24 | 67 | 62 | 1861 | 1290 | 626 | 48.5 | 918 | 1,290 | 68.2 | 12.0 |
| Saladero | 33 | 209 | 950 | 0 | 24 | 0 | 0 | 223 | 0 | 1439 | 799 | 501 | 62.7 | 799 | 950 | 62.7 | 4.8 |
| Sand Bay | 0 | 0 | 0 | 0 | 67 | 0 | 0 | 0 | 0 | 67 | 0 | 0 | N/A | N/A | N/A | N/A | 99.8 |
| Smylies | 100 | 0 | 2884 | 0 | 1814 | 630 | 514 | 551 | 501 | 6994 | 2690 | 1477 | 54.9 | 3,250 | 3,514 | 45.4 | 7.8 |
| Swan Inlet | 0 | 0 | 213 | 6 | 4 | 0 | 0 | 46 | 0 | 269 | 224 | 239 | 106.7 | 257 | 219 | 93.0 | 5.9 |
| Wreck Point | 50 | 19 | 1096 | 25 | 1002 | 325 | 275 | 391 | 331 | 3514 | 1095 | 771 | 70.4 | 1,510 | 1,446 | 51.1 | 9.6 |
| TOTALS | 3,522 | 1,406 | 118,667 | 5,900 | 42,839 | 29,804 | 15,363 | 36,614 | 26,653 | 280,768 | 121,066 | 83,619 | 69.1 | 154,830 | 154,371 | 54.1 | 9.1 |

Note: 1 ~ Reproductive Efficiency % - lambs born as % of all ewes over 18 months of age at time of mating

2 ~ Estimated overall sheep death rate % = unexplained sheep population change 2013 to 2014 = assumed death rate

| EAST | WOOL CLIP (kg's) | SHEEP SHORN | | | Average Fleece Weight (kgs) | Average Greasy wool (kgs) per ha | STOCK MOVEMENTS (DISPOSAL AND ACQUISITION) | | | | | | | | | | | | |
|--------------------|---------------------|---------------|----------------|----------------|--------------------------------------|---|--|---------------|---------------|-------------------|------------------------------|------------|------------|--------------------|----------------------------|-----------|------------|------------------|-----------|
| | | HOGGETS | OTHERS | TOTAL | | | SHEEP TO THE ABATTOIR | OTHERS | TOTAL | SHEEP ACQUIRED | CATTLE TO THE ABATTOIR | OTHERS | TOTAL | CATTLE ACQUIRED | PIGS TO THE ABATTOIR | OTHERS | TOTAL | PIGS ACQUIRED | |
| Belonga-us Station | N/A | 24 | 414 | 438 | N/A | N/A | 218 | 24 | 242 | 71 | 0 | 0 | 0 | 0 | 0 | 0 | 0 | 0 | 0 |
| Berkley Sound | 37,729 | 1982 | 7067 | 9049 | 4.17 | 1.72 | 1050 | 499 | 1549 | 30 | 8 | 1 | 9 | 16 | 0 | 0 | 0 | 0 | 2 |
| Blue Beach | 18,274 | 1353 | 3875 | 5228 | 3.50 | 2.63 | 684 | 295 | 979 | 0 | 31 | 1 | 32 | 2 | 0 | 0 | 0 | 0 | 0 |
| Bluff Cove | 13,400 | 588 | 2444 | 3032 | 4.42 | 0.97 | 0 | 357 | 357 | 0 | 0 | 2 | 2 | 0 | 0 | 0 | 0 | 0 | 0 |
| Brookfield | 10,485 | 376 | 1839 | 2215 | 4.73 | 2.58 | 0 | 203 | 203 | 0 | 0 | 4 | 4 | 5 | 0 | 12 | 12 | 2 | 2 |
| Cape Dolphin | 7,720 | 443 | 1542 | 1985 | 3.89 | 1.64 | 715 | 120 | 835 | 17 | 54 | 0 | 54 | 18 | 0 | 0 | 0 | 0 | 0 |
| Corriedale | 8,314 | 482 | 1265 | 1747 | 4.76 | 2.58 | 0 | 95 | 95 | 0 | 0 | 0 | 0 | 0 | 0 | 0 | 0 | 0 | 0 |
| Elephant Beach | 11,371 | 740 | 2245 | 2985 | 3.81 | 1.35 | 1121 | 210 | 1331 | 20 | 41 | 1 | 42 | 19 | 0 | 0 | 0 | 0 | 0 |
| Estancia | 11,677 | 235 | 2297 | 2532 | 4.61 | 2.22 | 119 | 87 | 206 | 441 | 0 | 2 | 2 | 0 | 0 | 0 | 0 | 0 | 0 |
| Evelyn Station | 12,761 | 637 | 3164 | 3801 | 3.36 | 1.14 | 0 | 173 | 173 | 178 | 0 | 0 | 0 | 0 | 0 | 0 | 0 | 0 | 0 |
| Fitzroy | 40,612 | 2006 | 10268 | 12274 | 3.31 | 1.49 | 3661 | 0 | 3661 | 0 | 0 | 0 | 0 | 13 | 0 | 0 | 0 | 0 | 0 |
| Fitzroy River | 7,459 | 270 | 2170 | 2440 | 3.06 | 0.80 | 1452 | 213 | 1665 | 1665 | 0 | 0 | 0 | 0 | 0 | 0 | 0 | 0 | 0 |
| Gibraltar Station | 46,863 | 1421 | 8430 | 9851 | 4.76 | 2.23 | 772 | 574 | 1346 | 0 | 0 | 0 | 0 | 0 | 0 | 0 | 0 | 0 | 0 |
| Goose Green | 272,938 | 18100 | 60825 | 78925 | 3.46 | 1.79 | 11955 | 5932 | 17887 | 31 | 44 | 50 | 94 | 3 | 2 | 0 | 2 | 2 | 0 |
| Greenfield | N/A | N/A | N/A | N/A | N/A | N/A | N/A | N/A | N/A | N/A | N/A | N/A | N/A | N/A | N/A | N/A | N/A | N/A | N/A |
| Head of the Bay | 11,855 | 780 | 2365 | 3145 | 3.77 | 3.58 | 46 | 187 | 233 | 14 | 9 | 1 | 10 | 0 | 0 | 0 | 0 | 0 | 0 |
| Home Farm | 7,363 | 505 | 1509 | 2014 | 3.66 | 1.18 | 264 | 120 | 384 | 15 | 8 | 3 | 11 | 4 | 0 | 0 | 0 | 0 | 2 |
| Hope Cottage | 28,216 | 2447 | 5606 | 8053 | 3.50 | 1.34 | 1344 | 381 | 1725 | 0 | 23 | 1 | 24 | 4 | 2 | 0 | 2 | 2 | 2 |
| Horseshoe Bay | 15,788 | 684 | 3697 | 4381 | 3.60 | 2.97 | 179 | 300 | 479 | 2 | 0 | 8 | 8 | 2 | 0 | 0 | 0 | 0 | 0 |
| Kingsford Valley | 10,853 | 1490 | 2138 | 3628 | 2.99 | 1.37 | 258 | 164 | 422 | 25 | 0 | 0 | 0 | 0 | 0 | 0 | 0 | 0 | 0 |
| Long Island | 11,658 | 406 | 1924 | 2330 | 5.00 | 1.33 | 0 | 27 | 27 | 10 | 0 | 2 | 2 | 0 | 0 | 0 | 0 | 0 | 0 |
| Lorenzo Group | 15,581 | 604 | 3503 | 4107 | 3.79 | 0.90 | 593 | 0 | 593 | 96 | 0 | 17 | 17 | 3 | 0 | 0 | 0 | 0 | 0 |
| Moss Side | 28,399 | 1122 | 4605 | 5727 | 4.96 | 2.98 | 304 | 459 | 763 | 12 | 6 | 19 | 25 | 2 | 0 | 0 | 0 | 0 | 0 |
| Mount Kent | 6,112 | 165 | 1008 | 1173 | 5.21 | 0.72 | 0 | 169 | 169 | 40 | 0 | 0 | 0 | 0 | 0 | 0 | 0 | 0 | 0 |
| Murrell | 11,435 | 616 | 2106 | 2722 | 4.20 | 2.83 | 0 | 235 | 235 | 0 | 0 | 8 | 8 | 0 | 0 | 0 | 0 | 0 | 0 |
| Newans Station | N/A | 0 | 248 | 248 | N/A | N/A | 80 | 51 | 131 | 50 | 13 | 0 | 13 | 0 | 2 | 0 | 2 | 2 | 2 |
| North Arm | 193,359 | 12138 | 38611 | 50749 | 3.81 | 1.68 | 13018 | 3747 | 16765 | 121 | 102 | 19 | 121 | 36 | 0 | 0 | 0 | 0 | 0 |
| Port Louis | 28,107 | 2053 | 5283 | 7336 | 3.83 | 1.60 | 644 | 637 | 1281 | 3 | 4 | 7 | 11 | 0 | 0 | 0 | 0 | 0 | 0 |
| Port Sussex | 15,284 | 1162 | 3608 | 4770 | 3.20 | 2.74 | 0 | 587 | 587 | 13 | 0 | 2 | 2 | 0 | 0 | 0 | 0 | 0 | 0 |
| Race Point | 29,285 | 1423 | 5073 | 6496 | 4.51 | 1.35 | 689 | 201 | 890 | 0 | 6 | 0 | 6 | 10 | 2 | 0 | 2 | 2 | 2 |
| Rincon Grande | 21,559 | 1837 | 4516 | 6353 | 3.39 | 2.15 | 314 | 1964 | 2278 | 4 | 0 | 73 | 73 | 8 | 0 | 0 | 0 | 0 | 0 |
| Riverside | 5,514 | 270 | 1030 | 1300 | 4.24 | 1.34 | 0 | 102 | 102 | 0 | 0 | 0 | 0 | 0 | 0 | 0 | 0 | 0 | 0 |
| Riverview | 12,685 | 429 | 2673 | 3102 | 4.09 | 0.90 | 310 | 66 | 376 | 198 | 0 | 0 | 0 | 0 | 0 | 3 | 3 | 0 | 0 |
| Rodeo | 3,236 | 129 | 1733 | 1862 | 1.74 | 0.46 | 204 | 19 | 223 | 0 | 0 | 0 | 0 | 0 | 0 | 0 | 0 | 0 | 0 |
| Saladero | 5,910 | 575 | 1000 | 1575 | 3.75 | 2.92 | 0 | 332 | 332 | 0 | 0 | 62 | 62 | 0 | 0 | 0 | 0 | 0 | 0 |
| Sand Bay | N/A | N/A | N/A | N/A | N/A | N/A | 0 | 0 | 0 | 39907 | 0 | 0 | 0 | 485 | 0 | 0 | 0 | 0 | 169 |
| Smylies | 31,120 | 1269 | 5524 | 6793 | 4.58 | 2.61 | 1024 | 295 | 1319 | 100 | 4 | 1 | 5 | 0 | 0 | 0 | 0 | 0 | 0 |
| Swan Inlet | 1,708 | 48 | 235 | 283 | 6.04 | 6.26 | 138 | 152 | 290 | 22 | 0 | 2 | 2 | 0 | 137 | 6 | 143 | 3 | 3 |
| Wreck Point | 12,830 | 621 | 2531 | 3152 | 4.07 | 2.76 | 0 | 265 | 265 | 0 | 0 | 4 | 4 | 0 | 0 | 0 | 0 | 0 | 0 |
| TOTALS | 1,007,460 | 59,430 | 208,371 | 267,801 | 3.76 | 1.68 | 41,156 | 19,242 | 60,398 | 3,178 | 353 | 290 | 643 | 145 | 145 | 21 | 166 | 15 | 15 |

Note: Wool Clip for Newans Station is Included In Spring Point

Note: 'Others' column includes animals sold for breeding, culls/dogs meat & farm kill

| WEST | OWNER | EAR MARK | HECTARES | | | FARM POPULATION | DOGS | HORSES | POULTRY |
|-------------------|--------------------------------|--------------------|----------------|--|---------------|-----------------|------------|------------|------------|
| | | | TOTAL FARM | PERENNIAL PASTURE sown in last 12 months | ANNUAL FORAGE | | | | |
| Albemarle Station | S May & T Ford | Fore Fork | 16,225 | 0 | 0 | 3 | 3 | 5 | 7 |
| Bold Cove | R Evans & S Sinclair | End Square | 9,707 | 0 | 0 | 4 | 0 | 2 | 122 |
| Boundary | B Betts | Back Bayonet | 661 | 0 | 0 | 0 | 0 | 0 | 0 |
| Coast Ridge | K & N Knight | End Square | 12,539 | 0 | 14.3 | 3 | 1 | 2 | 0 |
| Crooked Inlet | D Donnelly | End Halfpenny | 5,714 | 0 | 2 | 2 | 4 | 12 | 11 |
| Doyle | R Evans & S Sinclair | End Square | 7,700 | 0 | 0 | 0 | 0 | 2 | 0 |
| Dunbar | H & M Delignieres | End Fork | 12,856 | 15 | 0 | 4 | 5 | 2 | 8 |
| Dunnose Head | A & D Gould | Back Bayonet | 5,645 | 0 | 1.6 | 5 | 5 | 2 | 17 |
| Fern Ridge | K Marsh | Fore Halfpenny | 4,516 | 40 | 7 | 3 | 0 | 0 | 0 |
| Green Hill | Chartres Sheep Farming Co. Ltd | End Double Swallow | 36,304 | 0 | 0 | 5 | 0 | 0 | 11 |
| Harps | K March & L Newman | End Square | 14,205 | 0 | 0 | 3 | 0 | 1 | 0 |
| Lake Sullivan | L & H Marsh | End Fork | 11,600 | 0 | 0 | 4 | 0 | 0 | 0 |
| Lakelands | R Marsh | Fore Square | 9,068 | 0 | 0 | 4 | 2 | 0 | 13 |
| Leicester Creek | J Knight | End Double Swallow | 15,761 | 0 | 19 | 0 | 4 | 0 | 0 |
| Main Point | I & S Hanson | Fore Halfpenny | 6,949 | 0 | 0 | 2 | 21 | 81 | 206 |
| Peaks | T & S Hirtle | End Fork | 8,687 | 0 | 0 | 2 | 8 | 2 | 74 |
| Philomel | G & D Marsh | Double Fore Bit | 14,574 | 0 | 0 | 3 | 0 | 0 | 32 |
| Pickthorne | S & S Bonner | End Double Swallow | 4,775 | 0 | 0 | 0 | 0 | 2 | 0 |
| Port Edgar | M & M Alazia | Back Square | 15,948 | 0 | 0 | 2 | 5 | 3 | 8 |
| Port Howard | Lee Brothers | End Fork | 91,156 | 0 | 5 | 34 | 27 | 3 | 119 |
| Port North | R & J McGhie | Fore Bit | 6,510 | 0 | 0 | 6 | 0 | 2 | 39 |
| Port Stephens | P & A Robertson | End Double Swallow | 22,978 | 0 | 0 | 4 | 5 | 3 | 17 |
| Rincon Ridge | S Marsh & L Marsh | Fore Halfpenny | 13,125 | 0 | 15 | 4 | 12 | 2 | 36 |
| Rum Station | R Harwood | Back Bayonet | 3,000 | 0 | 0 | 0 | 0 | 0 | 0 |
| Shallow Bay | P & D Peck | Fore Bayonet | 5,020 | 0 | 0 | 2 | 8 | 9 | 6 |
| Shallow Harbour | A & M Marsh | End Fork | 8,057 | 20 | 26.0 | 3 | 0 | 0 | 29 |
| Sheffield | I Berntsen & D Hoy | End Square | 5,597 | 0.9 | 0 | 3 | 3 | 0 | 37 |
| South Harbour | M & D Evans | Fore Square | 7,541 | 0 | 0 | 0 | 0 | 0 | 0 |
| Spring Point | M & D Evans | Fore Square | 7,649 | 0 | 0 | 5 | 0 | 11 | 66 |
| Stoney Ridge | J McGhie & J Hill | Fore Bayonet | 19,000 | 0 | 0 | 0 | 0 | 1 | 0 |
| Teal River | F McKay | Front Square | 7,757 | 0 | 0 | 2 | 5 | 0 | 17 |
| West Lagoons | P & C Nightingale | Double Swallow | 6,961 | 0 | 0 | 2 | 7 | 1 | 0 |
| Westley | T Hobman & P McKay | Front Fork | 6,657 | 0 | 0 | 3 | 9 | 2 | 11 |
| White Rock | R & C Lee | N/A | 2,000 | 0 | 0 | 0 | 0 | 0 | 0 |
| TOTALS | | | 426,442 | 76 | 90 | 117 | 134 | 150 | 886 |

| WEST | | CATTLE | | | | | TOTAL CATTLE ON FARM AT 31.05.2014 | Sales & Disposals (excluding culls) | Beef utilised % | CALF MARKING | | | | PIGS | | | |
|-------------------|--------------------|------------|------------|-------------|-------------|-------------|------------------------------------|-------------------------------------|-----------------|---------------|-------------------|---------------------------|----------|--------------|----------|----------------------------------|--|
| FARM NAME | TOTAL DAIRY CATTLE | BEEF BULLS | BEEF COWS | BEEF STEERS | BEEF CALVES | COWS MATED | | | | CALVES MARKED | Calving Marking % | Reproductive Efficiency % | BOARS | SOWS & GILTS | OTHERS | TOTAL PIGS ON FARM AT 31.05.2014 | |
| Albemarle Station | 0 | 0 | 0 | 0 | 0 | 0 | N/A | N/A | 0 | 0 | N/A | N/A | 0 | 0 | 0 | 0 | |
| Bold Cove | 10 | 1 | 33 | 6 | 13 | 63 | 18 | 22.2 | 25 | 22 | 88.0 | 51.2 | 0 | 0 | 0 | 0 | |
| Boundary | 0 | 0 | 0 | 0 | 0 | 0 | N/A | N/A | 0 | 0 | N/A | N/A | 0 | 0 | 0 | 0 | |
| Coast Ridge | 0 | 1 | 80 | 10 | 20 | 111 | 27 | 19.6 | 35 | 20 | 57.1 | 25.0 | 0 | 2 | 0 | 2 | |
| Crooked Inlet | 0 | 1 | 14 | 10 | 5 | 30 | 13 | 30.2 | 12 | 5 | 41.7 | 35.7 | 0 | 0 | 0 | 0 | |
| Doyle | 0 | 0 | 0 | 0 | 0 | 0 | N/A | N/A | 0 | 0 | N/A | N/A | 0 | 0 | 0 | 0 | |
| Dunbar | 0 | 1 | 3 | 3 | 2 | 9 | 1 | 10.0 | 2 | 2 | 100.0 | 66.7 | 0 | 0 | 0 | 0 | |
| Dunnose Head | 0 | 0 | 0 | 0 | 0 | 0 | N/A | N/A | 0 | 0 | N/A | N/A | 0 | 0 | 0 | 0 | |
| Fern Ridge | 0 | 0 | 11 | 9 | 0 | 20 | 8 | 28.6 | 0 | 0 | N/A | N/A | 0 | 0 | 0 | 0 | |
| Green Hill | 0 | 1 | 7 | 0 | 6 | 14 | N/A | N/A | 7 | 6 | 85.7 | 85.7 | 0 | 0 | 0 | 0 | |
| Harps | 0 | 0 | 0 | 0 | 0 | 0 | N/A | N/A | 0 | 0 | N/A | N/A | 0 | 0 | 0 | 0 | |
| Lake Sullivan | 0 | 0 | 0 | 0 | 0 | 0 | N/A | N/A | 0 | 0 | N/A | N/A | 0 | 0 | 0 | 0 | |
| Lakelands | 12 | 0 | 0 | 7 | 0 | 19 | N/A | N/A | 0 | 0 | N/A | N/A | 0 | 0 | 0 | 0 | |
| Leicester Creek | 0 | 2 | 39 | 7 | 17 | 65 | 7 | 9.7 | 20 | 17 | 85.0 | 43.6 | 0 | 0 | 0 | 0 | |
| Main Point | 2 | 0 | 0 | 13 | 0 | 15 | 16 | 51.6 | 0 | 0 | N/A | N/A | 0 | 0 | 0 | 0 | |
| Peaks | 0 | 3 | 62 | 18 | 32 | 115 | 16 | 12.2 | 35 | 32 | 91.4 | 51.6 | 0 | 0 | 0 | 0 | |
| Philomel | 3 | 0 | 0 | 1 | 0 | 4 | N/A | N/A | 0 | 0 | N/A | N/A | 0 | 0 | 0 | 0 | |
| Pickthorne | 0 | 0 | 0 | 0 | 0 | 0 | N/A | N/A | 0 | 0 | N/A | N/A | 0 | 0 | 0 | 0 | |
| Port Edgar | 0 | 0 | 0 | 0 | 0 | 0 | N/A | N/A | 0 | 0 | N/A | N/A | 0 | 0 | 0 | 0 | |
| Port Howard | 0 | 0 | 152 | 40 | 51 | 243 | 60 | 19.8 | 95 | 61 | 64.2 | 40.1 | 0 | 0 | 0 | 0 | |
| Port North | 5 | 0 | 0 | 1 | 0 | 6 | 2 | 25.0 | 0 | 0 | N/A | N/A | 0 | 1 | 0 | 1 | |
| Port Stephens | 0 | 1 | 49 | 7 | 10 | 67 | 9 | 11.8 | 20 | 10 | 50.0 | 20.4 | 0 | 0 | 0 | 0 | |
| Rincon Ridge | 0 | 0 | 0 | 0 | 0 | 0 | N/A | N/A | 0 | 0 | N/A | N/A | 0 | 0 | 0 | 0 | |
| Rum Station | 0 | 0 | 0 | 0 | 0 | 0 | N/A | N/A | 0 | 0 | N/A | N/A | 0 | 0 | 0 | 0 | |
| Shallow Bay | 0 | 0 | 0 | 0 | 0 | 0 | N/A | N/A | 0 | 0 | N/A | N/A | 0 | 0 | 0 | 0 | |
| Shallow Harbour | 0 | 0 | 60 | 12 | 26 | 98 | 11 | 10.1 | 30 | 26 | 86.7 | 43.3 | 0 | 2 | 0 | 2 | |
| Sheffield | 11 | 0 | 1 | 4 | 0 | 16 | 2 | 11.1 | 1 | 1 | 100.0 | 9.1 | 0 | 0 | 0 | 0 | |
| South Harbour | 0 | 0 | 23 | 4 | 0 | 27 | N/A | N/A | 0 | 0 | N/A | N/A | 0 | 0 | 0 | 0 | |
| Spring Point | 0 | 1 | 4 | 0 | 0 | 5 | N/A | N/A | 0 | 0 | N/A | N/A | 0 | 0 | 0 | 0 | |
| Stoney Ridge | 0 | 2 | 35 | 8 | 11 | 56 | 8 | 12.5 | 13 | 11 | 84.6 | 31.4 | 0 | 0 | 0 | 0 | |
| Teal River | 13 | 0 | 0 | 7 | 2 | 22 | 2 | 8.3 | 2 | 2 | 100.0 | 16.7 | 0 | 1 | 0 | 1 | |
| West Lagoons | 0 | 0 | 15 | 2 | 2 | 19 | 2 | 9.5 | 0 | 2 | N/A | 13.3 | 0 | 0 | 0 | 0 | |
| Westley | 7 | 0 | 0 | 0 | 0 | 7 | N/A | N/A | 3 | 3 | 100.0 | 100.0 | 0 | 0 | 0 | 0 | |
| White Rock | 0 | 2 | 47 | 18 | 27 | 94 | 22 | 19.0 | 37 | 27 | 73.0 | 57.4 | 0 | 0 | 0 | 0 | |
| TOTALS | 63 | 16 | 635 | 187 | 224 | 1125 | 224 | 16.6 | 337 | 247 | 73.3 | 35.7 | 0 | 6 | 0 | 6 | |

| WEST | RAMS | | MATURE EWES | | MATURE WETHERS | SHEARLINGS | | HOGGETS | | TOTAL SHEEP ON FARM AT 31.05.2014 | LAMB MARKING | | | Ewes over 18 months 2013 | Ewes over 18 months 2014 | Reproductive Efficiency % | Estimated Overall Sheep Death Rate % |
|-------------------|--------------|------------|---------------|--------------|----------------|---------------|---------------|---------------|---------------|-----------------------------------|---------------|--------------------|--------------|--------------------------|--------------------------|---------------------------|--------------------------------------|
| | FARM NAME | MATURE | HOGGETS | BREEDING | | NOT BREEDING | EWES | WETHERS | EWES | | WETHERS | EWES MATED IN 2013 | LAMBS MARKED | | | | |
| Albemarle Station | 106 | 109 | 2421 | 0 | 2158 | 354 | 371 | 367 | 286 | 6172 | 1796 | 1198 | 66.7 | 2,234 | 2,775 | 53.6 | 15.2 |
| Bold Cove | 44 | 42 | 1839 | 407 | 630 | 656 | 88 | 671 | 201 | 4578 | 1782 | 1340 | 75.2 | 2,702 | 2,902 | 49.6 | 6.6 |
| Boundary | 4 | 6 | 332 | 0 | 15 | 0 | 0 | 16 | 16 | 389 | 218 | 124 | 56.9 | 218 | 332 | 56.9 | N/A |
| Coast Ridge | 40 | 26 | 1215 | 200 | 959 | 460 | 318 | 460 | 349 | 4027 | 1532 | 835 | 54.5 | 2,090 | 1,875 | 40.0 | 14.9 |
| Crooked Inlet | 46 | 12 | 987 | 0 | 872 | 284 | 261 | 338 | 268 | 3068 | 858 | 618 | 72.0 | 1,218 | 1,271 | 50.7 | 10.2 |
| Doyle | 10 | 0 | 565 | 0 | 1152 | 0 | 0 | 151 | 157 | 2035 | 470 | 369 | 78.5 | 1,014 | 565 | 36.4 | 17.9 |
| Dunbar | 40 | 0 | 1510 | 330 | 1189 | 472 | 315 | 428 | 468 | 4752 | 1470 | 1148 | 78.1 | 2,113 | 2,312 | 54.3 | 5.4 |
| Dunnose Head | 32 | 10 | 750 | 50 | 440 | 230 | 175 | 275 | 280 | 2242 | 919 | 565 | 61.5 | 1,335 | 1,030 | 42.3 | N/A |
| Fern Ridge | 34 | 0 | 756 | 0 | 640 | 260 | 229 | 297 | 262 | 2478 | 792 | 578 | 73.0 | 1,076 | 1,016 | 53.7 | 10.9 |
| Green Hill | 82 | 28 | 4357 | 0 | 4170 | 859 | 756 | 1007 | 850 | 12109 | 3887 | 2261 | 58.2 | 5,188 | 5,216 | 43.6 | 9.8 |
| Harps | 15 | 0 | 1911 | 0 | 908 | 567 | 281 | 724 | 201 | 4607 | 2092 | 1340 | 64.1 | 2,819 | 2,478 | 47.5 | 11.0 |
| Lake Sullivan | 63 | 0 | 2110 | 403 | 2287 | 590 | 410 | 660 | 590 | 7113 | 2302 | 1250 | 54.3 | 3,185 | 3,103 | 39.2 | 9.9 |
| Lakelands | 72 | 12 | 1500 | 140 | 1522 | 420 | 302 | 411 | 342 | 4721 | 1320 | 811 | 61.4 | 1,826 | 2,060 | 44.4 | 12.3 |
| Leicester Creek | 33 | 0 | 880 | 206 | 1100 | 216 | 209 | 221 | 200 | 3065 | 842 | 421 | 50.0 | 1,280 | 1,302 | 32.9 | 12.2 |
| Main Point | 73 | 0 | 1785 | 0 | 1461 | 171 | 320 | 452 | 409 | 4671 | 1263 | 862 | 68.3 | 1,914 | 1,956 | 45.0 | 8.3 |
| Peaks | 30 | 0 | 1156 | 725 | 2066 | 433 | 384 | 371 | 333 | 5498 | 1013 | 763 | 75.3 | 2,305 | 2,314 | 33.1 | 6.8 |
| Philomel | 57 | 0 | 2999 | 0 | 2288 | 673 | 610 | 796 | 691 | 8114 | 2844 | 1487 | 52.3 | 3,449 | 3,672 | 43.1 | 12.2 |
| Pickthorne | 6 | 1 | 430 | 0 | 376 | 74 | 60 | 148 | 107 | 1202 | 440 | 256 | 58.2 | 490 | 504 | 52.2 | 5.4 |
| Port Edgar | 68 | 20 | 1800 | 24 | 2183 | 597 | 440 | 673 | 563 | 6368 | 1828 | 1356 | 74.2 | 2,462 | 2,421 | 55.1 | 8.7 |
| Port Howard | 393 | 94 | 15546 | 550 | 8750 | 3525 | 2607 | 4370 | 3575 | 39410 | 14771 | 8902 | 60.3 | 18,701 | 19,621 | 47.6 | 7.0 |
| Port North | 55 | 0 | 1636 | 167 | 1537 | 326 | 258 | 474 | 456 | 4909 | 1810 | 1325 | 73.2 | 2,135 | 2,129 | 62.1 | 1.6 |
| Port Stephens | 86 | 89 | 3434 | 0 | 2396 | 978 | 639 | 1050 | 735 | 9407 | 3390 | 2048 | 60.4 | 4,357 | 4,412 | 47.0 | 8.0 |
| Rincon Ridge | 97 | 41 | 2290 | 75 | 1525 | 920 | 745 | 827 | 623 | 7143 | 2305 | 1491 | 64.7 | 3,272 | 3,285 | 45.6 | 12.4 |
| Rum Station | 4 | 0 | 160 | 281 | 239 | 48 | 53 | 49 | 52 | 886 | 150 | 102 | 68.0 | 444 | 489 | 23.0 | N/A |
| Shallow Bay | 45 | 0 | 1306 | 0 | 1100 | 0 | 100 | 269 | 217 | 3037 | 1209 | 486 | 40.2 | 1,409 | 1,306 | 34.5 | 18.1 |
| Shallow Harbour | 51 | 10 | 1088 | 31 | 680 | 368 | 197 | 382 | 346 | 3153 | 1105 | 762 | 69.0 | 1,516 | 1,487 | 50.3 | 7.3 |
| Sheffield | 31 | 24 | 1199 | 29 | 898 | 308 | 267 | 357 | 350 | 3463 | 1361 | 886 | 65.1 | 1,642 | 1,536 | 54.0 | 8.0 |
| South Harbour | 0 | 0 | 0 | 1150 | 1308 | 210 | 50 | 61 | 273 | 3052 | 150 | 99 | 66.0 | 1,158 | 1,360 | 8.5 | 7.4 |
| Spring Point | 15 | 0 | 1200 | 0 | 56 | 285 | 0 | 393 | 0 | 1949 | 1203 | 818 | 68.0 | 1,588 | 1,485 | 51.5 | 14.1 |
| Stoney Ridge | 39 | 17 | 900 | 86 | 890 | 231 | 206 | 304 | 238 | 2911 | 980 | 565 | 57.7 | 1,216 | 1,217 | 46.5 | 9.3 |
| Teal River | 25 | 8 | 865 | 0 | 1422 | 364 | 297 | 377 | 323 | 3681 | 925 | 719 | 77.7 | 1,274 | 1,229 | 56.4 | 5.3 |
| West Lagoons | 30 | 70 | 1350 | 121 | 913 | 170 | 183 | 220 | 165 | 3222 | 1218 | 490 | 40.2 | 1,488 | 1,641 | 32.9 | 6.0 |
| Westley | 27 | 10 | 875 | 0 | 680 | 260 | 202 | 340 | 291 | 2685 | 875 | 641 | 73.3 | 1,078 | 1,135 | 59.5 | 12.3 |
| White Rock | 0 | 0 | 0 | 0 | 0 | 0 | 0 | 0 | 0 | 0 | 0 | 0 | N/A | N/A | N/A | N/A | N/A |
| TOTALS | 1,753 | 629 | 61,152 | 4,975 | 48,810 | 15,309 | 11,333 | 17,939 | 14,217 | 176,117 | 59,120 | 36,916 | 62.4 | 80,196 | 81,436 | 45.2 | 8.9 |

Note: 1 ~ Reproductive Efficiency % - lambs born as % of all ewes over 18 months of age at time of mating

2 ~ Estimated overall sheep death rate % = unexplained sheep population change 2013 to 2014 = assumed death rate

| WEST FARM NAME | WOOL CLIP (kg's) | SHEEP SHORN | | | Average Fleece Weight (kgs) | Average Greasy wool (kgs) per ha |
|-------------------|---------------------|---------------|----------------|----------------|--------------------------------------|--|
| | | HOGGETS | OTHERS | TOTAL | | |
| Albemarle Station | 18,760 | 706 | 4647 | 5353 | 3.50 | 1.16 |
| Bold Cove | 17,414 | 777 | 3354 | 4131 | 4.22 | 1.79 |
| Boundary | 708 | 15 | 271 | 286 | 2.48 | 1.07 |
| Coast Ridge | 14,504 | 800 | 2817 | 3617 | 4.01 | 1.16 |
| Crooked Inlet | 10,802 | 610 | 2195 | 2805 | 3.85 | 1.89 |
| Doyle | 10,219 | 0 | 2382 | 2382 | 4.29 | 1.33 |
| Dunbar | 15,705 | 820 | 3429 | 4249 | 3.70 | 1.22 |
| Dunnose Head | 10,090 | 405 | 1832 | 2237 | 4.51 | 1.79 |
| Fern Ridge | 8,483 | 548 | 1962 | 2510 | 3.38 | 1.88 |
| Green Hill | 46,225 | 1644 | 9701 | 11345 | 4.07 | 1.27 |
| Harps | 17,764 | 848 | 3749 | 4597 | 3.86 | 1.25 |
| Lake Sullivan | 24,665 | 1042 | 5433 | 6475 | 3.81 | 2.13 |
| Lakelands | 20,261 | 649 | 3790 | 4439 | 4.56 | 2.23 |
| Leicester Creek | 9,575 | 425 | 2453 | 2878 | 3.33 | 0.61 |
| Main Point | 17,512 | 697 | 3583 | 4280 | 4.09 | 2.52 |
| Peaks | 24,175 | 627 | 4781 | 5408 | 4.47 | 2.78 |
| Philomel | 31,470 | 1283 | 6018 | 7301 | 4.31 | 2.16 |
| Pickthorne | 4,454 | 134 | 1023 | 1157 | 3.85 | 0.93 |
| Port Edgar | 22,678 | 1068 | 4522 | 5590 | 4.06 | 1.42 |
| Port Howard | 132,439 | 6747 | 29116 | 35863 | 3.69 | 1.45 |
| Port North | 16,898 | 584 | 3650 | 4234 | 3.99 | 2.60 |
| Port Stephens | 29,505 | 1669 | 6810 | 8479 | 3.48 | 1.28 |
| Rincon Ridge | 31,574 | 1739 | 5996 | 7735 | 4.08 | 2.41 |
| Rum Station | 3,372 | 101 | 798 | 899 | 3.75 | 1.12 |
| Shallow Bay | 11,458 | 416 | 2645 | 3061 | 3.74 | 2.28 |
| Shallow Harbour | 10,427 | 700 | 2261 | 2961 | 3.52 | 1.29 |
| Sheffield | 10,407 | 583 | 2518 | 3101 | 3.36 | 1.86 |
| South Harbour | 10,885 | 266 | 2676 | 2942 | 3.70 | 1.65 |
| Spring Point | 6,924 | 430 | 1556 | 1986 | 3.49 | 0.91 |
| Stoney Ridge | 10,123 | 437 | 1915 | 2352 | 4.30 | 0.53 |
| Teal River | 15,539 | 668 | 3175 | 3843 | 4.04 | 2.00 |
| West Lagoons | 9,891 | 423 | 2598 | 3021 | 3.27 | 1.42 |
| Westley | 10,242 | 491 | 1896 | 2387 | 4.29 | 1.54 |
| White Rock | N/A | N/A | N/A | N/A | N/A | N/A |
| TOTALS | 635,148 | 28,352 | 135,552 | 163,904 | 3.88 | 1.49 |

Note - Wool Clip for Peaks includes Golding Island
Note: Wool Clip for Spring Point included Newans Station

| STOCK MOVEMENTS (DISPOSAL AND ACQUISITION) | | | | | | | | | | | | |
|--|---------------|---------------|-------------------|------------------------------|------------|------------|--------------------|----------------------------|-----------|-----------|------------------|--|
| SHEEP TO THE ABATTOIR | OTHERS | TOTAL | SHEEP ACQUIRED | CATTLE TO THE ABATTOIR | OTHERS | TOTAL | CATTLE ACQUIRED | PIGS TO THE ABATTOIR | OTHERS | TOTAL | PIGS ACQUIRED | |
| 0 | 412 | 412 | 600 | 0 | 2 | 2 | 0 | 0 | 0 | 0 | 0 | |
| 694 | 133 | 827 | 42 | 10 | 8 | 18 | 11 | 2 | 16 | 18 | 0 | |
| 86 | 0 | 86 | 0 | 0 | 0 | 0 | 0 | 0 | 0 | 0 | 0 | |
| 145 | 280 | 425 | 0 | 22 | 5 | 27 | 0 | 0 | 0 | 0 | 2 | |
| 0 | 123 | 123 | 2 | 0 | 13 | 13 | 0 | 0 | 0 | 0 | 0 | |
| 49 | 303 | 352 | 10 | 0 | 0 | 0 | 0 | 0 | 0 | 0 | 0 | |
| 430 | 186 | 616 | 10 | 0 | 1 | 1 | 0 | 0 | 0 | 0 | 0 | |
| 552 | 189 | 741 | 0 | 0 | 0 | 0 | 0 | 0 | 0 | 0 | 0 | |
| 265 | 211 | 476 | 8 | 8 | 0 | 8 | 18 | 0 | 0 | 0 | 0 | |
| 793 | 685 | 1478 | 0 | 0 | 0 | 0 | 0 | 0 | 0 | 0 | 0 | |
| 578 | 977 | 1555 | 300 | 0 | 0 | 0 | 0 | 0 | 0 | 0 | 0 | |
| 219 | 1070 | 1289 | 820 | 0 | 0 | 0 | 0 | 0 | 0 | 0 | 0 | |
| 0 | 112 | 112 | 0 | 0 | 0 | 0 | 0 | 0 | 0 | 0 | 0 | |
| 149 | 192 | 341 | 107 | 4 | 4 | 8 | 2 | 0 | 0 | 0 | 0 | |
| 0 | 56 | 56 | 0 | 0 | 17 | 17 | 0 | 0 | 0 | 0 | 0 | |
| 338 | 407 | 745 | 270 | 16 | 0 | 16 | 0 | 0 | 0 | 0 | 0 | |
| 0 | 148 | 148 | 0 | 0 | 0 | 0 | 0 | 0 | 0 | 0 | 0 | |
| 0 | 211 | 211 | 0 | 0 | 0 | 0 | 0 | 0 | 0 | 0 | 0 | |
| 194 | 397 | 591 | 47 | 0 | 0 | 0 | 0 | 0 | 0 | 0 | 0 | |
| 3302 | 2789 | 6091 | 414 | 36 | 35 | 71 | 0 | 0 | 0 | 0 | 0 | |
| 633 | 188 | 821 | 0 | 0 | 7 | 7 | 0 | 0 | 0 | 0 | 2 | |
| 645 | 448 | 1093 | 0 | 8 | 4 | 12 | 1 | 0 | 0 | 0 | 0 | |
| 204 | 994 | 1198 | 4 | 0 | 0 | 0 | 0 | 0 | 0 | 0 | 0 | |
| 0 | 119 | 119 | 0 | 0 | 0 | 0 | 0 | 0 | 0 | 0 | 0 | |
| 0 | 250 | 250 | 0 | 0 | 7 | 7 | 0 | 0 | 0 | 0 | 0 | |
| 173 | 237 | 410 | 3 | 8 | 6 | 14 | 0 | 0 | 0 | 0 | 2 | |
| 132 | 302 | 434 | 0 | 0 | 3 | 3 | 0 | 0 | 0 | 0 | 0 | |
| 183 | 0 | 183 | 380 | 0 | 0 | 0 | 0 | 0 | 0 | 0 | 0 | |
| 233 | 469 | 702 | 6 | 0 | 0 | 0 | 1 | 0 | 0 | 0 | 0 | |
| 0 | 22 | 22 | 0 | 0 | 8 | 8 | 0 | 0 | 0 | 0 | 0 | |
| 396 | 418 | 814 | 0 | 0 | 2 | 2 | 0 | 0 | 0 | 0 | 0 | |
| 0 | 64 | 64 | 0 | 0 | 6 | 6 | 7 | 0 | 0 | 0 | 0 | |
| 0 | 170 | 170 | 0 | 0 | 0 | 0 | 0 | 0 | 0 | 0 | 0 | |
| 0 | 0 | 0 | 0 | 22 | 0 | 22 | 0 | 0 | 0 | 0 | 0 | |
| 10,393 | 12,562 | 22,955 | 3,023 | 134 | 128 | 262 | 40 | 2 | 16 | 18 | 6 | |

Note: 'Others' column included animals sold for breeding, culls/dogs meat and farm kill

| ISLANDS | | OWNER | EAR MARK | HECTARES | | | FARM POPULATION | DOGS | HORSES | POULTRY |
|---------------------|--------------------|--------------------|---------------|--|---------------|-----------|-----------------|-----------|------------|---------|
| FARM NAME | TOTAL FARM | | | PERENNIAL PASTURE sown in last 12 months | ANNUAL FORAGE | | | | | |
| Beaver | S Poncet | Plain | 3,907 | 0 | 0 | 3 | 0 | 0 | 0 | |
| Bleaker | M & P Rendell | Plain | 2,195 | 0 | 0 | 3 | 0 | 0 | 23 | |
| Carcass | R McGill | Fore Bayonet | 1,720 | 0 | 0 | 2 | 1 | 0 | 0 | |
| George Island Group | C & L May | Plain | 9,126 | 0 | 0 | 3 | 3 | 9 | 9 | |
| Golding | L Hirtle | End Fork | 3,445 | 0 | 0 | 0 | 0 | 0 | 0 | |
| Great & Swan | R & N Poole | End Double Swallow | 10,000 | 0 | 0 | 0 | 0 | 0 | 0 | |
| Lively | S & C Poole | Plain | 7,689 | 0 | 0 | 0 | 4 | 0 | 0 | |
| Pebble | Dean Bros | Back Bayonet | 10,490 | 0 | 0 | 3 | 3 | 13 | 47 | |
| Saunders | D Pole-Evans | Fore Fork | 12,500 | 0 | 8 | 4 | 22 | 27 | 218 | |
| Weddell | Weddell Island Ltd | End Fork | 25,589 | 0 | 0 | 0 | 0 | 3 | 0 | |
| TOTALS | | | 88,061 | 0 | 8 | 18 | 33 | 52 | 297 | |

| SUMMARY | FLEECE WEIGHT RANGE | TOTAL HECTARES | TOTAL PERENNIAL PASTURE sown in last 12 months | TOTAL ANNUAL FORAGE | TOTAL FARM POPULATION | TOTAL DOGS | TOTAL HORSES | TOTAL POULTRY |
|---------------|---------------------|------------------|--|---------------------|-----------------------|------------|--------------|---------------|
| EAST FALKLAND | 1.74 - 6.04 | 600,027 | 67.8 | 586 | 167 | 226 | 250 | 991 |
| WEST FALKLAND | 2.48 - 4.56 | 426,442 | 75.9 | 90 | 117 | 134 | 150 | 886 |
| ISLANDS | 3.91 - 5.84 | 88,061 | 0.0 | 8 | 18 | 33 | 52 | 297 |
| TOTALS | 2.71 - 5.48 | 1,114,531 | 143.7 | 684 | 302 | 393 | 452 | 2,174 |

| ISLANDS | | CATTLE | | | | | TOTAL CATTLE ON FARM AT 31.05.2014 | Sales & Disposals (excluding culls) | Beef utilised % | CALF MARKING | | | Reproductive Efficiency % | PIGS | | | |
|---------------------|--------------------|------------|------------|-------------|-------------|------------|------------------------------------|-------------------------------------|-----------------|---------------|----------------|-------------|---------------------------|--------------|----------|----------------------------------|--|
| FARM NAME | TOTAL DAIRY CATTLE | BEEF BULLS | BEEF COWS | BEEF STEERS | BEEF CALVES | COWS MATED | | | | CALVES MARKED | Calf Marking % | BOARS | | SOWS & GILTS | OTHERS | TOTAL PIGS ON FARM AT 31.05.2014 | |
| Beaver | 0 | 0 | 0 | 0 | 0 | 0 | N/A | N/A | 0 | 0 | 0 | 0 | 0 | | | | |
| Bleaker | 0 | 0 | 43 | 0 | 12 | 55 | 15 | 21.4 | 32 | 12 | 37.5 | 27.9 | 0 | 0 | 0 | 0 | |
| Carcass | 19 | 0 | 0 | 8 | 0 | 27 | 7 | 20.6 | 9 | 7 | 77.8 | 70.0 | 0 | 0 | 0 | 0 | |
| George Island Group | 0 | 3 | 23 | 6 | 11 | 43 | 4 | 8.5 | 21 | 11 | 52.4 | 47.8 | 0 | 0 | 0 | 0 | |
| Golding | 0 | 0 | 0 | 0 | 0 | 0 | N/A | N/A | 0 | 0 | N/A | N/A | 0 | 0 | 0 | 0 | |
| Great & Swan | 0 | 0 | 0 | 0 | 0 | 0 | N/A | N/A | 0 | 0 | N/A | N/A | 0 | 0 | 0 | 0 | |
| Lively | 0 | 0 | 0 | 3 | 0 | 3 | N/A | N/A | 0 | 0 | N/A | N/A | 0 | 0 | 0 | 0 | |
| Pebble | 56 | 0 | 0 | 13 | 0 | 69 | 1 | 1.4 | 23 | 18 | 78.3 | 48.6 | 0 | 0 | 0 | 0 | |
| Saunders | 4 | 5 | 158 | 25 | 50 | 242 | 23 | 8.7 | 91 | 50 | 54.9 | 31.3 | 0 | 0 | 4 | 4 | |
| Weddell | 0 | 0 | 11 | 1 | 7 | 19 | 1 | 5.0 | 9 | 7 | 77.8 | 63.6 | 0 | 0 | 0 | 0 | |
| TOTALS | 79 | 8 | 235 | 56 | 80 | 458 | 51 | 10.0 | 185 | 105 | 56.8 | 37.0 | 0 | 0 | 4 | 4 | |

| SUMMARY | TOTAL DAIRY CATTLE | TOTAL BEEF BULLS | TOTAL BEEF COWS | BEEF STEERS | BEEF CALVES | TOTAL CATTLE ON FARMS AT 31.05.2014 | Sales & Disposals (excluding culls) | Beef utilised % | TOTAL COWS MATED | TOTAL CALVES MARKED | Average Calf Marking % | Average Reproductive Efficiency % | TOTAL BOARS | TOTAL SOWS & GILTS | TOTAL OTHERS | TOTAL PIGS ON FARMS AT 31.05.2014 |
|---------------|--------------------|------------------|-----------------|-------------|-------------|-------------------------------------|-------------------------------------|-----------------|------------------|---------------------|------------------------|-----------------------------------|-------------|--------------------|--------------|-----------------------------------|
| EAST FALKLAND | 181 | 47 | 1,312 | 461 | 596 | 2,597 | 631 | 19.5 | 823 | 618 | 75.1 | 42.1 | 5 | 22 | 121 | 148 |
| WEST FALKLAND | 63 | 16 | 635 | 187 | 224 | 1,125 | 224 | 16.6 | 337 | 247 | 73.3 | 35.7 | 0 | 6 | 0 | 6 |
| ISLANDS | 79 | 8 | 235 | 56 | 80 | 458 | 51 | 10.0 | 185 | 105 | 56.8 | 37.0 | 0 | 0 | 4 | 4 |
| TOTALS | 323 | 71 | 2,182 | 704 | 900 | 4,180 | 906 | 17.8 | 1,345 | 970 | 72.1 | 39.7 | 5 | 28 | 125 | 158 |

| ISLANDS | RAMS | | MATURE EWES | | MATURE WETHERS | SHEARLINGS | | HOGGETS | | TOTAL SHEEP ON FARM AT 31.05.2014 | LAMB MARKING | | | Ewes over 18 months 2013 | Ewes over 18 months 2014 | Reproductive Efficiency % | Estimated Overall Sheep Death Rate % |
|---------------------|------------|------------|---------------|------------|----------------|--------------|--------------|--------------|--------------|-----------------------------------|---------------|--------------------|--------------|--------------------------|--------------------------|---------------------------|--------------------------------------|
| | FARM NAME | MATURE | HOGGETS | BREEDING | | NOT BREEDING | EWES | WETHERS | EWES | | WETHERS | EWES MATED IN 2013 | LAMBS MARKED | | | | |
| Beaver | 5 | 2 | 100 | 0 | 25 | 0 | 22 | 37 | 38 | 229 | 100 | 76 | 76.0 | 129 | 100 | 58.9 | 17.3 |
| Bleaker | 18 | 0 | 569 | 0 | 7 | 74 | 0 | 235 | 49 | 952 | 563 | 398 | 70.7 | 632 | 643 | 63.0 | 11.4 |
| Carcass | 3 | 0 | 85 | 122 | 82 | 0 | 0 | 0 | 0 | 292 | 100 | 80 | 80.0 | 262 | 207 | 30.5 | 5.5 |
| George Island Group | 79 | 32 | 3280 | 0 | 105 | 446 | 0 | 849 | 576 | 5367 | 3300 | 3114 | 94.4 | 3,735 | 3,726 | 83.4 | 12.6 |
| Golding | 10 | 16 | 392 | 0 | 0 | 33 | 0 | 200 | 152 | 803 | 383 | 388 | 101.3 | 404 | 425 | 96.0 | 9.1 |
| Great & Swan | 7 | 0 | 0 | 472 | 12 | 0 | 0 | 130 | 121 | 742 | 348 | 253 | 72.7 | 606 | 472 | 41.7 | 7.1 |
| Lively | 53 | 0 | 1396 | 0 | 926 | 0 | 0 | 421 | 372 | 3168 | 1209 | 793 | 65.6 | 1,391 | 1,396 | 57.0 | 18.0 |
| Pebble | 64 | 33 | 3355 | 0 | 1844 | 729 | 737 | 919 | 834 | 8515 | 3278 | 1786 | 54.5 | 3,713 | 4,084 | 48.1 | 6.6 |
| Saunders | 112 | 46 | 2262 | 47 | 1195 | 497 | 391 | 565 | 414 | 5529 | 2124 | 1025 | 48.3 | 2,627 | 2,806 | 39.0 | 0.9 |
| Weddell | 5 | 0 | 313 | 0 | 188 | 0 | 10 | 30 | 7 | 553 | 313 | 37 | 11.8 | 301 | 313 | 12.3 | N/A |
| TOTALS | 356 | 129 | 11,752 | 641 | 4,384 | 1,779 | 1,160 | 3,386 | 2,563 | 26,150 | 11,718 | 7,950 | 67.8 | 14,356 | 14,172 | 55.4 | 10.9 |

Note: 1 ~ Reproductive Efficiency % - lambs born as % of all ewes over 18 months of age at time of mating
2 ~ Estimated overall sheep death rate % = unexplained sheep population change 2013 to 2014 = assumed death rate

| SUMMARY | TOTAL MATURE RAMS | TOTAL RAM HOGGETS | TOTAL BREEDING EWES | TOTAL EWES (NOT BREEDING) | TOTAL MATURE WETHERS | TOTAL SHEARLING EWES | TOTAL SHEARLING WETHERS | TOTAL EWE HOGGETS | TOTAL WETHER HOGGETS | TOTAL SHEEP ON FARMS AT 31.05.2014 | TOTAL EWES MATED IN 2013 | TOTAL LAMBS MARKED | Average Lamb Marking % | Ewes over 18 months 2013 | Ewes over 18 months 2014 | Average Reproductive Efficiency % | Average Overall Sheep Death Rate % |
|---------------|-------------------|-------------------|---------------------|---------------------------|----------------------|----------------------|-------------------------|-------------------|----------------------|------------------------------------|--------------------------|--------------------|------------------------|--------------------------|--------------------------|-----------------------------------|------------------------------------|
| EAST FALKLAND | 3,522 | 1,406 | 118,667 | 5,900 | 42,839 | 29,804 | 15,363 | 36,614 | 26,653 | 280,768 | 121,066 | 83,619 | 69.1 | 154,830 | 154,371 | 54.1 | 9.1 |
| WEST FALKLAND | 1,753 | 629 | 61,152 | 4,975 | 48,810 | 15,309 | 11,333 | 17,939 | 14,217 | 176,117 | 59,120 | 36,916 | 62.4 | 80,196 | 81,436 | 45.2 | 8.9 |
| ISLANDS | 356 | 129 | 11,752 | 641 | 4,384 | 1,779 | 1,160 | 3,386 | 2,563 | 26,150 | 11,718 | 7,950 | 67.8 | 14,356 | 14,172 | 55.4 | 10.9 |
| TOTALS | 5,631 | 2,164 | 191,571 | 11,516 | 96,033 | 46,892 | 27,856 | 57,939 | 43,433 | 483,035 | 191,904 | 128,485 | 67.0 | 249,382 | 249,979 | 51.5 | 9.1 |

| ISLANDS | WOOL CLIP (kg's) | SHEEP SHORN | | | Average Fleece Weight (kgs) | Average Greasy wool (kgs) per ha |
|---------------------|------------------|--------------|---------------|---------------|-----------------------------|----------------------------------|
| | | HOGGETS | OTHERS | TOTAL | | |
| FARM NAME | | | | | | |
| Beaver | 1,102 | 42 | 161 | 203 | 5.43 | 0.28 |
| Bleaker | 3,648 | 286 | 604 | 890 | 4.10 | 1.66 |
| Carcass | 2,477 | 0 | 424 | 424 | 5.84 | 1.44 |
| George Island Group | 24,362 | 1431 | 3613 | 5044 | 4.83 | 2.67 |
| Golding | N/A | 339 | 395 | 734 | N/A | N/A |
| Great & Swan | 4,631 | 142 | 697 | 839 | 5.52 | 0.46 |
| Lively | 10,129 | 631 | 2399 | 3030 | 3.34 | 1.32 |
| Pebble | 28,844 | 1561 | 5816 | 7377 | 3.91 | 2.75 |
| Saunders | 19,801 | 905 | 4096 | 5001 | 3.96 | 1.58 |
| Weddell | 2,810 | 0 | 543 | 543 | 5.17 | 0.11 |
| TOTALS | 97,804 | 5,337 | 18,748 | 24,085 | 4.06 | 1.11 |

| STOCK MOVEMENTS (DISPOSAL AND ACQUISITION) | | | | | | | | | | | |
|--|--------------|--------------|----------------|------------------------|-----------|-----------|-----------------|----------------------|----------|----------|---------------|
| SHEEP TO THE ABATTOIR | OTHERS | TOTAL | SHEEP ACQUIRED | CATTLE TO THE ABATTOIR | OTHERS | TOTAL | CATTLE ACQUIRED | PIGS TO THE ABATTOIR | OTHERS | TOTAL | PIGS ACQUIRED |
| 0 | 55 | 55 | 0 | 0 | 0 | 0 | 0 | 0 | 0 | 0 | 0 |
| 282 | 12 | 294 | 9 | 12 | 5 | 17 | 0 | 0 | 0 | 0 | 0 |
| 135 | 61 | 196 | 2 | 0 | 7 | 7 | 1 | 0 | 0 | 0 | 0 |
| 2186 | 210 | 2396 | 9 | 0 | 4 | 4 | 0 | 0 | 0 | 0 | 0 |
| 0 | 270 | 270 | 0 | 0 | 0 | 0 | 0 | 0 | 0 | 0 | 0 |
| 332 | 12 | 344 | 0 | 0 | 0 | 0 | 0 | 0 | 0 | 0 | 0 |
| 0 | 230 | 230 | 23 | 0 | 0 | 0 | 0 | 0 | 0 | 0 | 0 |
| 730 | 234 | 964 | 2 | 0 | 3 | 3 | 0 | 0 | 0 | 0 | 0 |
| 601 | 366 | 967 | 14 | 6 | 17 | 23 | 1 | 0 | 2 | 2 | 4 |
| 0 | 66 | 66 | 0 | 0 | 1 | 1 | 0 | 0 | 0 | 0 | 0 |
| 4,266 | 1,516 | 5,782 | 59 | 18 | 37 | 55 | 2 | 0 | 2 | 2 | 4 |

Note - Wool Clip for Golding Island Is Included with Peaks

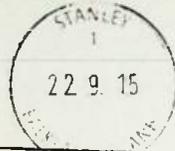
Note: 'Others' column Includes animals sold for breeding, culls/dogsmeat and farm kills

| SUMMARY | TOTAL WOOL CLIP (kg's) | TOTAL HOGGETS SHORN | TOTAL OTHERS SHORN | TOTAL SHEEP SHORN | Average Fleece Weight (kgs) | Average Greasy wool (kgs) per ha |
|---------------|------------------------|---------------------|--------------------|-------------------|-----------------------------|----------------------------------|
| EAST FALKLAND | 1,007,460 | 59,430 | 208,371 | 267,801 | 3.76 | 1.68 |
| WEST FALKLAND | 635,148 | 28,352 | 135,552 | 163,904 | 3.88 | 1.49 |
| ISLANDS | 97,804 | 5,337 | 18,748 | 24,085 | 4.06 | 1.11 |
| TOTALS | 1,740,412 | 93,119 | 362,671 | 455,790 | 3.82 | 1.56 |

| TOTAL SHEEP TO THE ABATTOIR | TOTAL OTHERS | TOTAL SHEEP DISPOSED OF | TOTAL SHEEP ACQUIRED | TOTAL CATTLE TO THE ABATTOIR | TOTAL OTHERS | TOTAL CATTLE DISPOSED OF | TOTAL CATTLE ACQUIRED | TOTAL PIGS TO THE ABATTOIR | TOTAL OTHERS | TOTAL PIGS DISPOSED OF | TOTAL PIGS ACQUIRED |
|-----------------------------|---------------|-------------------------|----------------------|------------------------------|--------------|--------------------------|-----------------------|----------------------------|--------------|------------------------|---------------------|
| 41,156 | 19,242 | 60,398 | 3,178 | 353 | 290 | 643 | 145 | 145 | 21 | 166 | 15 |
| 10,393 | 12,562 | 22,955 | 3,023 | 134 | 128 | 262 | 40 | 2 | 16 | 18 | 6 |
| 4,266 | 1,516 | 5,782 | 59 | 18 | 37 | 55 | 2 | 0 | 2 | 2 | 4 |
| 55,815 | 33,320 | 89,135 | 6,260 | 505 | 455 | 960 | 187 | 147 | 39 | 186 | 25 |

On Her Majesty's Service


Archives
Jeremy Moore Avenue
Stanley



Falkland Islands
Government

21 SEP 2015

Department of Agriculture



Department of Agriculture

*Falkland Islands
Farming Statistics*

2014 – 2015

Prepared from information furnished in accordance with the Agricultural Returns Ordinance.

| EAST | OWNER | EAR MARK | HECTARES | | | FARM POPULATION | DOGS | HORSES | POULTRY |
|--------------------|-----------------------|-------------------------|----------------|--|---------------|-----------------|------------|------------|--------------|
| | | | TOTAL FARM | PERENNIAL PASTURE sown in last 12 months | ANNUAL FORAGE | | | | |
| Belonga-Us Station | N Goodwin | Fore Bayonet | 753 | 0 | 0 | 0 | 0 | 0 | 0 |
| Berkley Sound | J Cheek | End Clover | 21,937 | 0 | 6 | 5 | 3 | 0 | 13 |
| Blue Beach | H Grierson | End Double Swallow | 6,961 | 18 | 53 | 2 | 13 | 5 | 10 |
| Bluff Cove | K Kilmartin | Fore Bayonet & Back Nip | 13,784 | 0 | 0 | 3 | 0 | 0 | 0 |
| Brookfield | T McPhee | End Square | 4,067 | 0 | 0 | 3 | 15 | 5 | 61 |
| Cape Dolphin Ltd | Cape Dolphin Ltd | End Square | 4,705 | 0 | 0 | 2 | 0 | 0 | 6 |
| Corriedale | R & M Goodwin & Son | End Square | 3,228 | 0 | 0 | 0 | 0 | 0 | 0 |
| Elephant Beach | EBF Ltd | End Fork | 8,400 | 0 | 0 | 1 | 3 | 0 | 0 |
| Estancia | E Heathman | Fore Split | 5,271 | 0 | 0 | 2 | 2 | 0 | 13 |
| Evelyn Station | I Davis | Fore Bayonet | 11,204 | 0 | 0 | 2 | 5 | 0 | 24 |
| Fitzroy | Falkland Landholdings | End Double Swallow | 27,265 | 0 | 25 | 4 | 20 | 0 | 36 |
| Fitzroy River | N Rowlands | Double Fore Bit | 9,308 | 0 | 0 | 0 | 0 | 0 | 0 |
| Gibraltar Station | R M Pitaluga & Co Ltd | Fore Bayonet | 21,044 | 0 | 0 | 4 | 0 | 5 | 15 |
| Goose Green | Falkland Landholdings | End Double Swallow | 152,807 | 2 | 54 | 39 | 50 | 47 | 233 |
| Greenfield | J Henry | Fore Fork | 745 | 0 | 0 | 1 | 2 | 2 | 12 |
| Head of the Bay | M & S Jones | End Split | 3,309 | 0 | 0 | 2 | 6 | 2 | 22 |
| Home Farm | T Whitney | Double Forebit | 6,232 | 3 | 16 | 4 | 3 | 6 | 3 |
| Hope Cottage | P & S Phillips | End Split | 21,013 | 45 | 110 | 6 | 7 | 4 | 12 |
| Horseshoe Bay | P & M Goss | End Double Swallow | 5,314 | 0 | 0 | 6 | 5 | 13 | 44 |
| Kingsford Valley | M & A McMullen | Back Bayonet | 7,917 | 0 | 0 | 2 | 8 | 0 | 12 |
| Long Island | N Watson | Fore Square | 8,750 | 0 | 0 | 2 | 6 | 11 | 7 |
| Lorenzo Group | J & M Clarke | End Square | 17,287 | 0 | 22 | 5 | 5 | 0 | 9 |
| Moss Side | M & D Minnell | End Split | 9,542 | 0 | 12 | 2 | 7 | 13 | 19 |
| Mount Kent | D Whitney | Fore Bayonet | 8,530 | 0 | 0 | 2 | 4 | 0 | 18 |
| Murrell | A & L Lowe | End Fork | 4,047 | 0 | 0 | 3 | 4 | 6 | 42 |
| Newans Station | J Newell | Back Bayonet | 2,904 | 0 | 5 | 0 | 0 | 0 | 46 |
| North Arm | Falkland Landholdings | End Double Swallow | 115,338 | 0 | 72 | 32 | 40 | 17 | 214 |
| Port Louis | P & M Gilding | End Fork | 17,578 | 0 | 0 | 2 | 5 | 52 | 42 |
| Port Sussex | R & T Stevens | End Fork | 5,574 | 0 | 0 | 2 | 10 | 7 | 36 |
| Race Point | J & M Jones | Double Swallow | 21,689 | 0 | 0 | 3 | 7 | 14 | 20 |
| Rincon Grande | Estate H J Pitaluga | End Split | 10,016 | 0 | 80 | 5 | 5 | 49 | 14 |
| Riverside | K Dobbys | Fore Halfpenny | 4,108 | 0 | 0 | 0 | 0 | 0 | 0 |
| Riverview | D Bagley | End Square | 14,164 | 0 | 0 | 0 | 1 | 0 | 6 |
| Saladero | FIG | Plain | 2,023 | 6.6 | 9.4 | 1 | 4 | 1 | 11 |
| Sand Bay | FIMCo | - | 109 | 0 | 0 | 0 | 0 | 0 | 0 |
| Smylies | Cantray Ltd | Fore Bayonet | 11,938 | 0 | 0 | 0 | 0 | 0 | 0 |
| Swan Inlet | Swan Inlet Ltd | Fore Spilt | 273 | 0 | 2.0 | 1 | 1 | 0 | 3 |
| Wreck Point | G & D Dickson | Back Square | 4,654 | 12 | 0 | 2 | 6 | 5 | 13 |
| TOTALS | | | 600,772 | 87 | 466 | 150 | 247 | 264 | 1,016 |

| EAST | CATTLE | | | | | | | | Sales & Disposals (excluding culls) | Beef utilised % | CALF MARKING | | | | PIGS |
|--------------------|-----------|-------------|------------|---------------|------------|------------|--------------|-------------|-------------------------------------|-----------------|------------------------------------|-----------------|---------------|----------------|-----------|
| | FARM NAME | DAIRY BULLS | DAIRY COWS | DAIRY HEIFERS | BEEF BULLS | BEEF COWS | BEEF HEIFERS | BEEF STEERS | | | TOTAL CATTLE ON FARM AT 31.05.2015 | COWS MATED 2014 | CALVES MARKED | Calf Marking % | |
| Belonga-Us Station | 0 | 0 | 0 | 0 | 0 | 0 | 0 | 0 | N/A | N/A | 0 | 0 | N/A | N/A | 0 |
| Berkley Sound | 0 | 0 | 0 | 2 | 34 | 8 | 10 | 54 | 10 | 15.6 | 30 | 24 | 80.0 | 57.1 | 5 |
| Blue Beach | 0 | 0 | 0 | 2 | 54 | 36 | 26 | 118 | 42 | 26.3 | 69 | 47 | 68.1 | 52.2 | 0 |
| Bluff Cove | 0 | 0 | 0 | 1 | 30 | 12 | 14 | 57 | 8 | 12.3 | 30 | 13 | 43.3 | 31.0 | 0 |
| Brookfield | 1 | 36 | 6 | 0 | 0 | 0 | 7 | 50 | 11 | 18.0 | 9 | 6 | 66.7 | 14.3 | 31 |
| Cape Dolphin Ltd | 0 | 0 | 0 | 0 | 0 | 11 | 40 | 51 | 29 | 36.3 | 0 | 0 | N/A | N/A | 0 |
| Corriedale | 0 | 0 | 0 | 0 | 0 | 0 | 0 | 0 | N/A | N/A | 0 | 0 | N/A | N/A | 0 |
| Elephant Beach | 0 | 0 | 0 | 0 | 0 | 4 | 23 | 27 | 27 | 50.0 | 0 | 0 | N/A | N/A | 0 |
| Estancia | 0 | 21 | 5 | 1 | 0 | 0 | 15 | 42 | 2 | 4.5 | 0 | 0 | N/A | N/A | 0 |
| Evelyn Station | 0 | 9 | 0 | 0 | 0 | 0 | 2 | 11 | N/A | N/A | 0 | 0 | N/A | N/A | 0 |
| Fitzroy | 0 | 1 | 1 | 1 | 18 | 0 | 2 | 23 | 19 | 45.2 | 18 | 6 | 33.3 | 30.0 | 0 |
| Fitzroy River | 0 | 0 | 0 | 0 | 0 | 0 | 0 | 0 | N/A | N/A | 0 | 0 | N/A | N/A | 0 |
| Gibraltar Station | 0 | 0 | 0 | 0 | 4 | 0 | 3 | 7 | N/A | N/A | 0 | 0 | N/A | N/A | 0 |
| Goose Green | 0 | 0 | 0 | 3 | 86 | 74 | 36 | 199 | 98 | 33.0 | 62 | 13 | 21.0 | 8.1 | 0 |
| Greenfield | 0 | 0 | 0 | 0 | 2 | 0 | 0 | 2 | N/A | N/A | 0 | 0 | N/A | N/A | 0 |
| Head of the Bay | 0 | 0 | 0 | 0 | 17 | 20 | 4 | 41 | 11 | 21.2 | 17 | 14 | 82.4 | 37.8 | 0 |
| Home Farm | 0 | 0 | 0 | 1 | 30 | 9 | 1 | 41 | 15 | 26.8 | 28 | 24 | 85.7 | 61.5 | 0 |
| Hope Cottage | 0 | 0 | 0 | 0 | 75 | 55 | 26 | 156 | 54 | 25.7 | 84 | 74 | 88.1 | 56.9 | 1 |
| Horseshoe Bay | 0 | 21 | 10 | 2 | 0 | 0 | 3 | 36 | 3 | 7.7 | 14 | 10 | 71.4 | 32.3 | 0 |
| Kingsford Valley | 0 | 3 | 0 | 0 | 0 | 0 | 0 | 3 | N/A | N/A | 0 | 0 | N/A | N/A | 0 |
| Long Island | 0 | 0 | 0 | 1 | 20 | 2 | 5 | 28 | 4 | 12.5 | 7 | 4 | 57.1 | 18.2 | 0 |
| Lorenzo Group | 0 | 0 | 0 | 2 | 30 | 17 | 22 | 71 | 41 | 36.6 | 53 | 41 | 77.4 | | 0 |
| Moss Side | 0 | 0 | 0 | 7 | 68 | 30 | 5 | 110 | 13 | 10.6 | 16 | 10 | 62.5 | 10.2 | 0 |
| Mount Kent | 0 | 0 | 0 | 0 | 0 | 0 | 0 | 0 | N/A | N/A | 0 | 0 | N/A | N/A | 0 |
| Murrell | 1 | 17 | 13 | 0 | 0 | 0 | 14 | 45 | 7 | 13.5 | 12 | 12 | 100.0 | 40.0 | 0 |
| Newans Station | 0 | 0 | 0 | 2 | 38 | 34 | 10 | 84 | N/A | N/A | 45 | 27 | 60.0 | 37.5 | 0 |
| North Arm | 0 | 0 | 0 | 4 | 196 | 107 | 70 | 377 | 136 | 26.5 | 180 | 117 | 65.0 | 38.6 | 0 |
| Port Louis | 0 | 0 | 0 | 1 | 33 | 9 | 19 | 62 | 11 | 15.1 | 19 | 19 | 100.0 | 45.2 | 0 |
| Port Sussex | 0 | 0 | 0 | 0 | 32 | 10 | 18 | 60 | 4 | 6.3 | 0 | 0 | N/A | N/A | 0 |
| Race Point | 0 | 5 | 9 | 0 | 20 | 0 | 11 | 45 | 6 | 11.8 | 22 | 15 | 68.2 | 44.1 | 0 |
| Rincon Grande | 0 | 3 | 0 | 1 | 38 | 14 | 41 | 97 | 14 | 12.6 | 41 | 27 | 65.9 | 49.1 | 0 |
| Riverside | 0 | 0 | 0 | 0 | 0 | 0 | 0 | 0 | N/A | N/A | 0 | 0 | N/A | N/A | 0 |
| Riverview | 0 | 0 | 0 | 0 | 0 | 0 | 0 | 0 | N/A | N/A | 0 | 0 | N/A | N/A | 0 |
| Saladero | 0 | 0 | 0 | 14 | 15 | 7 | 1 | 37 | N/A | N/A | 15 | 12 | 80.0 | 80.0 | 0 |
| Sand Bay | 0 | 0 | 0 | 0 | 0 | 0 | 0 | 0 | N/A | N/A | 0 | 0 | N/A | N/A | 0 |
| Smylies | 0 | 0 | 0 | 1 | 7 | 0 | 4 | 12 | 29 | 70.7 | 0 | 0 | N/A | N/A | 0 |
| Swan Inlet | 0 | 0 | 0 | 0 | 9 | 0 | 1 | 10 | 9 | 47.4 | 8 | 7 | 87.5 | 77.8 | 23 |
| Wreck Point | 0 | 13 | 7 | 1 | 8 | 6 | 17 | 52 | 7 | 11.9 | 9 | 6 | 66.7 | 17.6 | 0 |
| TOTALS | 2 | 129 | 51 | 47 | 864 | 465 | 450 | 2008 | 610 | 23.3 | 788 | 528 | 67.0 | 35.0 | 60 |

Note: Total cattle on farm does not include calves marked

| EAST | RAMS | | MATURE EWES | | MATURE WETHERS | SHEARLINGS | | HOGGETS | | TOTAL SHEEP ON FARM AT 31.05.2015 | LAMB MARKING | | | Ewes over 18 months 2014 | Ewes over 18 months 2015 | Reproductive Efficiency % | Estimated Overall Sheep Death Rate % |
|--------------------|--------------|--------------|----------------|---------------|----------------|---------------|---------------|---------------|---------------|-----------------------------------|----------------|--------------------|--------------|--------------------------|--------------------------|---------------------------|--------------------------------------|
| | FARM NAME | MATURE | HOGGETS | BREEDING | | NOT BREEDING | EWES | WETHERS | EWES | | WETHERS | EWES MATED IN 2014 | LAMBS MARKED | | | | |
| Belonga-U5 Station | 10 | 3 | 351 | 0 | 5 | 0 | 3 | 23 | 20 | 415 | 351 | 164 | 46.7 | 480 | 351 | 34.2 | 27.2 |
| Berkley Sound | 88 | 18 | 3370 | 0 | 2588 | 880 | 687 | 878 | 837 | 9346 | 3263 | 2066 | 63.3 | 4,198 | 4,250 | 49.2 | 13.0 |
| Blue Beach | 52 | 32 | 2253 | 455 | 402 | 715 | 184 | 750 | 603 | 5446 | 2329 | 1404 | 60.3 | 3,435 | 3,423 | 40.9 | 7.5 |
| Bluff Cove | 23 | 5 | 836 | 250 | 1220 | 305 | 282 | 323 | 296 | 3540 | 846 | 681 | 80.5 | 1,423 | 1,391 | 47.9 | N/A |
| Brookfield | 27 | 5 | 474 | 50 | 558 | 205 | 187 | 222 | 223 | 1951 | 626 | 450 | 71.9 | 854 | 729 | 52.7 | 21.6 |
| Cape Dolphin Ltd | 25 | 25 | 1109 | 0 | 10 | 484 | 69 | 486 | 247 | 2455 | 1062 | 958 | 90.2 | 1,475 | 1,593 | 64.9 | 3.9 |
| Corriedale | 56 | 0 | 692 | 147 | 187 | 265 | 124 | 148 | 118 | 1737 | 790 | 446 | 56.5 | 1,040 | 1,104 | 42.9 | 17.5 |
| Elephant Beach | 40 | 6 | 1651 | 325 | 1 | 560 | 30 | 563 | 253 | 3429 | 1576 | 1131 | 71.8 | 2,065 | 2,536 | 54.8 | 6.6 |
| Estancia | 20 | 3 | 578 | 13 | 1708 | 142 | 143 | 185 | 168 | 2960 | 581 | 435 | 74.9 | 690 | 733 | 63.0 | 8.2 |
| Evelyn Station | 96 | 21 | 1580 | 78 | 1066 | 321 | 260 | 390 | 340 | 4152 | 1632 | 780 | 47.8 | 2,064 | 1,979 | 37.8 | 13.4 |
| Fitzroy | 304 | 0 | 7287 | 2710 | 0 | 387 | 0 | 2424 | 2174 | 15286 | 8484 | 5721 | 67.4 | 10,171 | 10,384 | 56.2 | 11.3 |
| Fitzroy River | 51 | 0 | 1400 | 0 | 102 | 758 | 40 | 150 | 116 | 2617 | 1600 | 373 | 23.3 | 1,990 | 2,158 | 18.7 | 24.0 |
| Gibraltar Station | 99 | 21 | 1022 | 2869 | 3421 | 660 | 575 | 456 | 420 | 9543 | 957 | 957 | 100.0 | 4,260 | 4,551 | 22.5 | 3.9 |
| Goose Green | 930 | 408 | 40237 | 685 | 9559 | 0 | 4392 | 11730 | 9653 | 77594 | 34571 | 24332 | 70.4 | 44,885 | 40,922 | 54.2 | 12.0 |
| Greenfield | 4 | 0 | 136 | 0 | 9 | 0 | 4 | 40 | 24 | 217 | 136 | 57 | 41.9 | N/A | 136 | N/A | N/A |
| Head of the Bay | 36 | 0 | 1426 | 222 | 702 | 370 | 370 | 530 | 500 | 4156 | 1467 | 1098 | 74.8 | 1,929 | 2,018 | 56.9 | 4.7 |
| Home Farm | 22 | 5 | 1001 | 120 | 11 | 288 | 13 | 331 | 256 | 2047 | 1257 | 641 | 51.0 | 1,658 | 1,409 | 38.7 | 13.8 |
| Hope Cottage | 100 | 33 | 4640 | 167 | 53 | 1083 | 132 | 1428 | 1425 | 9061 | 4845 | 3009 | 62.1 | 6,248 | 5,890 | 48.2 | 9.0 |
| Horseshoe Bay | 74 | 22 | 1523 | 265 | 1336 | 429 | 326 | 493 | 358 | 4826 | 1676 | 884 | 52.7 | 2,225 | 2,217 | 39.7 | 9.7 |
| Kingsford Valley | 80 | 2 | 2124 | 0 | 89 | 691 | 378 | 427 | 617 | 4408 | 2124 | 1286 | 60.5 | 2,424 | 2,815 | 53.1 | 14.7 |
| Long Island | 62 | 0 | 864 | 0 | 809 | 220 | 183 | 300 | 260 | 2698 | 789 | 373 | 47.3 | 1,090 | 1,084 | 34.2 | N/A |
| Lorenzo Group | 37 | 0 | 1216 | 112 | 721 | 418 | 293 | 486 | 417 | 3700 | 1534 | 903 | 58.9 | 2,020 | 1,746 | 44.7 | 23.8 |
| Moss Side | 44 | 0 | 1745 | 90 | 2053 | 587 | 515 | 693 | 625 | 6352 | 1856 | 1390 | 74.9 | 2,507 | 2,422 | 55.4 | 4.5 |
| Mount Kent | 29 | 6 | 365 | 170 | 428 | 119 | 85 | 84 | 47 | 1333 | 496 | 138 | 27.8 | 609 | 654 | 22.7 | 5.3 |
| Murrell | 27 | 8 | 850 | 100 | 900 | 274 | 278 | 345 | 317 | 3099 | 850 | 720 | 84.7 | 1,131 | 1,224 | 63.7 | 13.9 |
| Newans Station | 10 | 0 | 270 | 0 | 16 | 0 | 0 | 10 | 10 | 316 | 270 | 118 | 43.7 | 202 | 270 | 58.4 | 23.1 |
| North Arm | 508 | 294 | 20441 | 1200 | 4235 | 5041 | 3278 | 8166 | 7046 | 50209 | 23635 | 17294 | 73.2 | 29,362 | 26,682 | 58.9 | 9.5 |
| Port Louis | 129 | 20 | 2360 | 951 | 945 | 864 | 600 | 1160 | 1087 | 8116 | 3702 | 2668 | 72.1 | 4,979 | 4,175 | 53.6 | 16.6 |
| Port Sussex | 67 | 0 | 2635 | 534 | 575 | 0 | 576 | 832 | 919 | 6138 | 2330 | 1794 | 77.0 | 3,263 | 3,169 | 55.0 | 12.3 |
| Race Point | 59 | 0 | 2360 | 200 | 2127 | 673 | 660 | 750 | 650 | 7479 | 2193 | 1526 | 69.6 | 2,987 | 3,233 | 51.1 | 7.0 |
| Rincon Grande | 78 | 4 | 2541 | 272 | 1091 | 800 | 740 | 625 | 704 | 6855 | 2050 | 1547 | 75.5 | 3,018 | 3,613 | 51.3 | 5.6 |
| Riverside | 13 | 0 | 371 | 0 | 386 | 154 | 145 | 141 | 119 | 1329 | 439 | 268 | 61.0 | 634 | 525 | 42.3 | 19.8 |
| Riverview | 68 | 29 | 1153 | 0 | 1117 | 284 | 244 | 270 | 232 | 3397 | 1153 | 640 | 55.5 | 1636 | 1,437 | 39.1 | 5.0 |
| Saladero | 29 | 210 | 914 | 0 | 28 | 0 | 0 | 281 | 0 | 1462 | 952 | 556 | 58.4 | 950 | 914 | 58.5 | 8.6 |
| Sand Bay | 0 | 0 | 0 | 43 | 122 | 0 | 0 | 0 | 0 | 165 | 0 | 0 | N/A | N/A | N/A | N/A | 100 |
| Smylies | 97 | 0 | 3342 | 0 | 1404 | 446 | 162 | 1150 | 665 | 7266 | 2884 | 2308 | 80.0 | 3,514 | 3,788 | 65.7 | 7.0 |
| Swan Inlet | 7 | 38 | 167 | 12 | 3 | 0 | 0 | 54 | 0 | 281 | 213 | 230 | 108.0 | 219 | 179 | 105.0 | 7.9 |
| Wreck Point | 47 | 10 | 1096 | 105 | 1276 | 341 | 331 | 387 | 337 | 3930 | 1149 | 801 | 69.7 | 1,446 | 1,542 | 55.4 | 4.3 |
| TOTALS | 3,448 | 1,228 | 116,380 | 12,145 | 41,263 | 18,764 | 16,289 | 37,711 | 32,083 | 279,311 | 116,668 | 80,147 | 68.7 | 154,371 | 147,246 | 48.4 | 10.9 |

Note: 1 ~ Reproductive Efficiency % - lambs born as % of all ewes over 18 months of age at time of mating
2 ~ Estimated overall sheep death rate % = unexplained sheep population change 2014 to 2015 = assumed death rate

| EAST | WOOL CLIP (kg's) | SHEEP SHORN | | | Average Fleece Weight (kgs) | Average Greasy wool (kgs) per ha | STOCK MOVEMENTS (DISPOSAL AND ACQUISITION) | | | | | | | | | | | | |
|--------------------|---------------------|---------------|----------------|----------------|--------------------------------------|---|--|---------------|---------------|-------------------|------------------------------|------------|------------|--------------------|----------------------------|-----------|------------|------------------|----------|
| | | HOGGETS | OTHERS | TOTAL | | | SHEEP TO THE ABATTOIR | OTHERS | TOTAL | SHEEP ACQUIRED | CATTLE TO THE ABATTOIR | OTHERS | TOTAL | CATTLE ACQUIRED | PIGS TO THE ABATTOIR | OTHERS | TOTAL | PIGS ACQUIRED | |
| Belonga-Ur Station | N/A | 3 | 389 | 392 | N/A | N/A | 142 | 0 | 142 | 0 | 0 | 0 | 0 | 0 | 0 | 0 | 0 | 0 | 0 |
| Berkley Sound | 34,737 | 1741 | 7151 | 8892 | 3.91 | 1.58 | 975 | 17 | 992 | 60 | 9 | 1 | 10 | 1 | 4 | 12 | 16 | 1 | 1 |
| Blue Beach | 19,403 | 1442 | 4037 | 5479 | 3.54 | 2.79 | 1045 | 65 | 1110 | 0 | 32 | 10 | 42 | 0 | 0 | 0 | 0 | 0 | 0 |
| Bluff Cove | 12,000 | 642 | 2733 | 3375 | 3.56 | 0.87 | 0 | 380 | 380 | 0 | 0 | 8 | 8 | 0 | 0 | 0 | 0 | 0 | 0 |
| Brookfield | 11,224 | 395 | 1836 | 2231 | 5.03 | 2.76 | 0 | 300 | 300 | 0 | 0 | 11 | 11 | 0 | 0 | 30 | 30 | 0 | 0 |
| Cape Dolphin Ltd | 8,175 | 576 | 1497 | 2073 | 3.94 | 1.74 | 232 | 300 | 532 | 0 | 26 | 3 | 29 | 46 | 0 | 0 | 0 | 0 | 0 |
| Corriedale | 5,862 | 572 | 1103 | 1675 | 3.50 | 1.82 | 407 | 136 | 543 | 28 | 0 | 0 | 0 | 0 | 0 | 0 | 0 | 0 | 0 |
| Elephant Beach | 9,845 | 652 | 2088 | 2740 | 3.59 | 1.17 | 512 | 226 | 738 | 449 | 15 | 12 | 27 | 41 | 0 | 0 | 0 | 0 | 0 |
| Estancia | 12,152 | 308 | 2613 | 2921 | 4.16 | 2.31 | 403 | 57 | 460 | 398 | 0 | 2 | 2 | 0 | 0 | 0 | 0 | 0 | 0 |
| Evelyn Station | 12,063 | 652 | 3207 | 3859 | 3.13 | 1.08 | 0 | 201 | 201 | 39 | 0 | 0 | 0 | 0 | 0 | 0 | 0 | 0 | 0 |
| Fitzroy | 37,353 | 2272 | 9363 | 11635 | 3.21 | 1.37 | 4589 | 557 | 5146 | 3710 | 0 | 19 | 19 | 2 | 0 | 0 | 0 | 0 | 0 |
| Fitzroy River | 9,312 | 278 | 2155 | 2433 | 3.83 | 1.00 | 686 | 160 | 846 | 1142 | 0 | 0 | 0 | 0 | 0 | 0 | 0 | 0 | 0 |
| Gibraltar Station | 41,580 | 1267 | 8061 | 9328 | 4.46 | 1.98 | 0 | 642 | 642 | 0 | 0 | 0 | 0 | 0 | 0 | 0 | 0 | 0 | 0 |
| Goose Green | 279,213 | 19886 | 57571 | 77457 | 3.60 | 1.83 | 11143 | 7988 | 19131 | 251 | 42 | 56 | 98 | 9 | 3 | 0 | 3 | 0 | 0 |
| Greenfield | 2,511 | 65 | 170 | 235 | N/A | N/A | 0 | 30 | 30 | 0 | 0 | 0 | 0 | 0 | 0 | 0 | 0 | 0 | 0 |
| Head of the Bay | 12,149 | 770 | 2864 | 3634 | 3.34 | 3.67 | 374 | 216 | 590 | 12 | 10 | 1 | 11 | 10 | 0 | 0 | 0 | 0 | 0 |
| Home Farm | 6,392 | 661 | 1572 | 2233 | 2.86 | 1.03 | 527 | 93 | 620 | 58 | 2 | 13 | 15 | 0 | 0 | 0 | 0 | 0 | 0 |
| Hope Cottage | 28,396 | 2373 | 5908 | 8281 | 3.43 | 1.35 | 1624 | 392 | 2016 | 13 | 42 | 12 | 54 | 2 | 5 | 0 | 5 | 6 | 6 |
| Horseshoe Bay | 14,450 | 849 | 3426 | 4275 | 3.38 | 2.72 | 48 | 310 | 358 | 4 | 0 | 3 | 3 | 0 | 0 | 0 | 0 | 0 | 0 |
| Kingsford Valley | 13,810 | 1044 | 3143 | 4187 | 3.30 | 1.74 | 320 | 272 | 592 | 18 | 0 | 0 | 0 | 3 | 0 | 0 | 0 | 0 | 0 |
| Long Island | 10,092 | 497 | 2225 | 2722 | 3.71 | 1.15 | 0 | 253 | 253 | 100 | 0 | 4 | 4 | 0 | 0 | 0 | 0 | 0 | 0 |
| Lorenzo Group | 16,860 | 680 | 3238 | 3918 | 4.30 | 0.98 | 146 | 53 | 199 | 25 | 12 | 29 | 41 | 1 | 1 | 0 | 1 | 0 | 0 |
| Moss Side | 22,402 | 1148 | 4653 | 5801 | 3.86 | 2.35 | 147 | 747 | 894 | 27 | 6 | 7 | 13 | 0 | 0 | 0 | 0 | 0 | 0 |
| Mount Kent | 5,476 | 228 | 1053 | 1281 | 4.27 | 0.64 | 0 | 110 | 110 | 0 | 0 | 0 | 0 | 0 | 0 | 0 | 0 | 0 | 0 |
| Murrell | 10,775 | 552 | 2423 | 2975 | 3.62 | 2.66 | 0 | 180 | 180 | 0 | 0 | 7 | 7 | 0 | 0 | 0 | 0 | 0 | 0 |
| Newans Station | N/A | 0 | 230 | 230 | N/A | N/A | 108 | 18 | 126 | 146 | 0 | 0 | 0 | 0 | 0 | 0 | 0 | 0 | 0 |
| North Arm | 178,895 | 11559 | 35936 | 47495 | 3.77 | 1.55 | 8845 | 2623 | 11468 | 279 | 115 | 21 | 136 | 10 | 0 | 0 | 0 | 0 | 0 |
| Port Louis | 25,761 | 1551 | 5625 | 7176 | 3.59 | 1.47 | 162 | 981 | 1143 | 5 | 4 | 7 | 11 | 0 | 0 | 0 | 0 | 0 | 0 |
| Port Sussex | 15,971 | 1214 | 3869 | 5083 | 3.14 | 2.87 | 72 | 452 | 524 | 19 | 0 | 4 | 4 | 0 | 0 | 0 | 0 | 0 | 0 |
| Race Point | 29,828 | 1468 | 5131 | 6599 | 4.52 | 1.38 | 528 | 59 | 587 | 28 | 4 | 2 | 6 | 0 | 0 | 0 | 0 | 0 | 0 |
| Rincon Grande | 19,659 | 1733 | 4100 | 5833 | 3.37 | 1.96 | 0 | 254 | 254 | 22 | 0 | 14 | 14 | 0 | 0 | 0 | 0 | 0 | 0 |
| Riverside | 6,009 | 305 | 998 | 1303 | 4.61 | 1.46 | 0 | 123 | 123 | 0 | 0 | 0 | 0 | 0 | 0 | 0 | 0 | 0 | 0 |
| Riverview | 15,796 | 528 | 3477 | 4005 | 3.94 | 1.12 | 688 | 54 | 742 | 0 | 0 | 0 | 0 | 0 | 17 | 3 | 20 | 0 | 0 |
| Saladero | 6,569 | 424 | 948 | 1372 | 4.79 | 3.25 | 0 | 395 | 395 | 0 | 0 | 0 | 0 | 0 | 0 | 0 | 0 | 0 | 0 |
| Sand Bay | N/A | N/A | N/A | N/A | N/A | N/A | 0 | 0 | 0 | 50646 | 0 | 0 | 0 | 573 | 0 | 0 | 0 | 153 | 153 |
| Smylies | 27,948 | 1028 | 5717 | 6745 | 4.14 | 2.34 | 1463 | 51 | 1514 | 27 | 29 | 0 | 29 | 0 | 0 | 0 | 0 | 0 | 0 |
| Swan Inlet | 1,044 | 45 | 197 | 242 | 4.31 | 3.82 | 145 | 67 | 212 | 18 | 0 | 9 | 9 | 0 | 102 | 7 | 109 | 0 | 0 |
| Wreck Point | 11,816 | 687 | 2797 | 3484 | 3.39 | 2.54 | 0 | 209 | 209 | 0 | 0 | 7 | 7 | 0 | 0 | 0 | 0 | 0 | 0 |
| TOTALS | 975,528 | 60,095 | 203,504 | 263,599 | 3.70 | 1.62 | 35,331 | 18,971 | 54,302 | 6,878 | 348 | 262 | 610 | 125 | 132 | 52 | 184 | 7 | 7 |

Note: Wool Clip for Newans Station is included in Spring Point

Note: 'Others' column included animals sold for breeding, culls/dogs meat & farm kill

| WEST | OWNER | EAR MARK | HECTARES | | | FARM POPULATION | DOGS | HORSES | POULTRY |
|-------------------|-------------------------------|--------------------|----------------|--|---------------|-----------------|------------|------------|------------|
| | | | TOTAL FARM | PERENNIAL PASTURE sown in last 12 months | ANNUAL FORAGE | | | | |
| Albemarle Station | S May & T Ford | Fore Fork | 16,225 | 0 | 0 | 4 | 4 | 5 | 5 |
| Bold Cove | M & K Jones | End Square | 9,707 | 0 | 0 | 4 | 0 | 2 | 125 |
| Boundary | S Hansen | Back Bayonet | 488 | 0 | 0 | 1 | 0 | 0 | 2 |
| Coast Ridge | K & N Knight | End Square | 12,539 | 0 | 4.5 | 4 | 1 | 2 | 0 |
| Crooked Inlet | D Donnelly | End Halfpenny | 5,714 | 0 | 0 | 2 | 4 | 11 | 15 |
| Doyle | D Evans | End Square | 6,404.5 | 0 | 0 | 2 | 0 | 2 | 0 |
| Dunbar | H & M Delignieres | End Fork | 12,856 | 104 | 15 | 4 | 5 | 2 | 10 |
| Dunnose Head | A & D Gould | Back Bayonet | 5,645 | 0 | 0 | 1 | 1 | 2 | 0 |
| Fern Ridge | K Marsh | Fore Halfpenny | 4,516 | 0 | 21 | 0 | 0 | 0 | 0 |
| Green Hill | Chartres Sheep Farming Co Ltd | End Double Swallow | 40,134 | 0 | 0 | 5 | 0 | 0 | 12 |
| Harps | K Marsh & L Newman | End Square | 14,205 | 0 | 0 | 3 | 0 | 0 | 0 |
| Lake Sullivan | L & H Marsh | End Fork | 11,600 | 0 | 0 | 0 | 0 | 0 | 0 |
| Lakelands | R & P Marsh | Fore Square | 9,068 | 0 | 0 | 3 | 4 | 0 | 29 |
| Leicester Creek | J Knight | End Double Swallow | 15,761 | 0 | 25 | 0 | 4 | 0 | 0 |
| Main Point | I & S Hansen | Fore Halfpenny | 6,949 | 0 | 0 | 2 | 21 | 90 | 110 |
| Peaks | T & S Hirtle | End Fork | 8,687 | 0 | 0 | 2 | 8 | 2 | 56 |
| Philomel | G & D Marsh | Double Fore Bit | 14,574 | 0 | 0 | 3 | 0 | 0 | 34 |
| Pickthorne | S & S Bonner | End Double Swallow | 4,775 | 0 | 0 | 0 | 0 | 0 | 0 |
| Port Edgar | M Alazia & Daughters | Back Square | 15,948 | 0 | 0 | 2 | 5 | 2 | 7 |
| Port Howard | Lee Brothers | End Fork | 91,156 | 0 | 12 | 29 | 26 | 3 | 162 |
| Port North | R & J McGhie | Fore Bit | 6,510 | 0 | 0 | 5 | 0 | 3 | 40 |
| Port Stephens | R & A Robertson | End Double Swallow | 22,978 | 0 | 0 | 4 | 5 | 4 | 15 |
| Rincon Ridge | L Marsh & S Marsh | Fore Halfpenny | 13,125 | 7.5 | 0 | 4 | 11 | 0 | 20 |
| Rum Station | R Harwood | Back Bayonet | 3,000 | 0 | 0 | 0 | 0 | 0 | 0 |
| Shallow Bay | P & D Peck | Fore Bayonet | 5,020 | 0 | 0 | 1 | 11 | 8 | 14 |
| Shallow Harbour | A & M Marsh | End Fork | 8,057 | 0 | 42 | 3 | 0 | 0 | 31 |
| Sheffield | I Berntsen & D Hoy | End Square | 5,390 | 0 | 0 | 3 | 3 | 0 | 32 |
| South Harbour | M & D Evans | Fore Square | 7,541 | 0 | 0 | 0 | 0 | 0 | 0 |
| Spring Point | M & D Evans | Fore Square | 7,649 | 0 | 0 | 6 | 0 | 15 | 51 |
| Stoney Ridge | J Hill | Fore Bayonet | 19,000 | 0 | 0 | 3 | 0 | 1 | 0 |
| Teal River | F McKay | Front Square | 6,257 | 0 | 0 | 2 | 5 | 0 | 15 |
| West Lagoons | P & C Nightingale | End Double Swallow | 6,961 | 0 | 0 | 2 | 8 | 1 | 0 |
| Westley | T Hobman & P McKay | Front Fork | 6,657 | 0 | 0 | 3 | 8 | 2 | 11 |
| White Rock | R & C Lee | N/A | 2,000 | 0 | 0 | 0 | 0 | 0 | 0 |
| TOTALS | | | 427,097 | 112 | 120 | 107 | 134 | 157 | 796 |

| WEST | CATTLE | | | | | | | | Sales & Disposals (excluding culls) | Beef utilised % | CALF MARKING | | | PIGS | |
|-------------------|-----------|-------------|------------|---------------|------------|------------|--------------|-------------|-------------------------------------|-----------------|------------------------------------|--------------|---------------|-------------|-------------------|
| | FARM NAME | DAIRY BULLS | DAIRY COWS | DAIRY HEIFERS | BEEF BULLS | BEEF COWS | BEEF HEIFERS | BEEF STEERS | | | TOTAL CATTLE ON FARM AT 31.05.2015 | CATTLE MATED | CALVES MARKED | | Calving Marking % |
| Albemarle Station | 0 | 0 | 0 | 0 | 2 | 0 | 10 | 12 | 1 | 7.7 | 0 | 0 | N/A | N/A | 0 |
| Bold Cove | 0 | 5 | 2 | 1 | 21 | 17 | 12 | 58 | 4 | 6.5 | 25 | 22 | 88.0 | 48.9 | 0 |
| Boundary | 0 | 0 | 0 | 0 | 0 | 0 | 0 | 0 | N/A | N/A | 0 | 0 | N/A | N/A | 0 |
| Coast Ridge | 0 | 0 | 0 | 1 | 42 | 29 | 16 | 88 | 13 | 12.9 | 25 | 20 | 80.0 | 28.2 | 0 |
| Crooked Inlet | 0 | 0 | 0 | 1 | 12 | 6 | 9 | 28 | 33 | 54.1 | 8 | 8 | 100.0 | 44.4 | 0 |
| Doyle | 0 | 0 | 0 | 0 | 0 | 0 | 0 | 0 | N/A | N/A | 0 | 0 | N/A | N/A | 0 |
| Dunbar | 0 | 0 | 0 | 0 | 2 | 2 | 2 | 6 | N/A | N/A | 3 | 3 | 100.0 | 75.0 | 0 |
| Dunnose Head | 0 | 0 | 0 | 0 | 0 | 0 | 0 | 0 | N/A | N/A | 0 | 0 | N/A | N/A | 0 |
| Fern Ridge | 0 | 0 | 0 | 0 | 0 | 5 | 31 | 36 | 10 | 21.7 | 0 | 0 | N/A | N/A | 0 |
| Green Hill | 0 | 0 | 0 | 1 | 9 | 1 | 0 | 11 | 11 | 50.0 | 11 | 9 | 81.8 | 90.0 | 0 |
| Harps | 0 | 0 | 0 | 0 | 0 | 0 | 0 | 0 | N/A | N/A | 0 | 0 | N/A | N/A | 0 |
| Lake Sulivan | 0 | 0 | 0 | 0 | 0 | 0 | 0 | 0 | N/A | N/A | 0 | 0 | N/A | N/A | 0 |
| Lakelands | 0 | 12 | 0 | 0 | 0 | 0 | 7 | 19 | N/A | N/A | 0 | 0 | N/A | N/A | 0 |
| Leicester Creek | 0 | 0 | 0 | 2 | 42 | 33 | 5 | 82 | 9 | 9.9 | 21 | 15 | 71.4 | 20.0 | 0 |
| Main Point | 0 | 2 | 0 | 0 | 0 | 0 | 3 | 5 | N/A | N/A | 0 | 0 | N/A | N/A | 0 |
| Peaks | 0 | 0 | 0 | 3 | 32 | 31 | 23 | 89 | 34 | 27.6 | 29 | 28 | 96.6 | 44.4 | 0 |
| Philomel | 0 | 0 | 0 | 0 | 0 | 0 | 0 | 0 | N/A | N/A | 0 | 0 | N/A | N/A | 0 |
| Pickthorne | 0 | 0 | 0 | 0 | 0 | 0 | 0 | 0 | N/A | N/A | 0 | 0 | N/A | N/A | 0 |
| Port Edgar | 0 | 0 | 0 | 0 | 0 | 0 | 0 | 0 | N/A | N/A | 0 | 0 | N/A | N/A | 0 |
| Port Howard | 0 | 0 | 0 | 2 | 96 | 98 | 69 | 265 | 72 | 21.4 | 100 | 78 | 78.0 | 40.2 | 2 |
| Port North | 0 | 0 | 0 | 0 | 0 | 0 | 0 | 0 | N/A | N/A | 0 | 0 | N/A | N/A | 0 |
| Port Stephens | 1 | 16 | 3 | 0 | 11 | 7 | 5 | 43 | 24 | 35.8 | 57 | 14 | 24.6 | 37.8 | 0 |
| Rincon Ridge | 0 | 0 | 0 | 0 | 0 | 0 | 0 | 0 | N/A | N/A | 0 | 0 | N/A | N/A | 0 |
| Rum Station | 0 | 0 | 0 | 0 | 0 | 0 | 0 | 0 | N/A | N/A | 0 | 0 | N/A | N/A | 0 |
| Shallow Bay | 0 | 0 | 0 | 0 | 0 | 0 | 0 | 0 | N/A | N/A | 0 | 0 | N/A | N/A | 0 |
| Shallow Harbour | 0 | 0 | 0 | 3 | 31 | 37 | 8 | 79 | 17 | 17.7 | 38 | 29 | 76.3 | 42.6 | 2 |
| Sheffield | 0 | 10 | 1 | 0 | 1 | 0 | 2 | 14 | 2 | 12.5 | 0 | 0 | N/A | 0.0 | 0 |
| South Harbour | 0 | 0 | 0 | 0 | 0 | 0 | 0 | 0 | 29 | 100.0 | 0 | 0 | N/A | N/A | 0 |
| Spring Point | 0 | 0 | 0 | 1 | 16 | 1 | 1 | 19 | 15 | 44.1 | 0 | 0 | N/A | N/A | 0 |
| Stoney Ridge | 0 | 0 | 0 | 2 | 31 | 7 | 8 | 48 | 7 | 12.7 | 13 | 4 | 30.8 | 10.5 | 0 |
| Teal River | 1 | 12 | 0 | 0 | 0 | 0 | 9 | 22 | 2 | 8.3 | 5 | 0 | 0.0 | 0.0 | 1 |
| West Lagoons | 0 | 0 | 0 | 0 | 15 | 0 | 1 | 16 | N/A | N/A | 0 | 0 | N/A | N/A | 0 |
| Westley | 1 | 3 | 3 | 0 | 0 | 0 | 3 | 10 | N/A | N/A | 3 | 3 | 100.0 | 50.0 | 0 |
| White Rock | 0 | 0 | 0 | 2 | 36 | 17 | 16 | 71 | 27 | 27.6 | 36 | 31 | 86.1 | 58.5 | 0 |
| TOTALS | 3 | 60 | 9 | 19 | 399 | 291 | 240 | 1021 | 310 | 23.3 | 374 | 264 | 70.6 | 57.5 | 5 |

Note: Total cattle on farm does not include calves marked

| WEST | RAMS | | MATURE EWES | | MATURE WETHERS | SHEARLINGS | | HOGGETS | | TOTAL SHEEP ON FARM AT 31.05.2015 | LAMB MARKING | | | Ewes over 18 months 2014 | Ewes over 18 months 2015 | Reproductive Efficiency % | Estimated Overall Sheep Death Rate % |
|-------------------|--------------|------------|---------------|--------------|----------------|---------------|---------------|---------------|---------------|-----------------------------------|---------------|--------------------|--------------|--------------------------|--------------------------|---------------------------|--------------------------------------|
| | FARM NAME | MATURE | HOGGETS | BREEDING | | NOT BREEDING | EWES | WETHERS | EWES | | WETHERS | EWES MATED IN 2014 | LAMBS MARKED | | | | |
| Albemarle Station | 72 | 20 | 2069 | 0 | 1792 | 320 | 210 | 680 | 540 | 5703 | 2421 | 1418 | 58.6 | 2,775 | 2,389 | 51.1 | 23.3 |
| Bold Cove | 48 | 0 | 1779 | 396 | 372 | 590 | 105 | 630 | 182 | 4102 | 1839 | 1316 | 71.6 | 2,902 | 2,765 | 45.3 | 24.1 |
| Boundary | 9 | 6 | 400 | 0 | 29 | 0 | 0 | 41 | 15 | 500 | 332 | 260 | 78.3 | 332 | 400 | 78.3 | N/A |
| Coast Ridge | 33 | 45 | 1234 | 35 | 958 | 408 | 308 | 391 | 312 | 3724 | 1215 | 748 | 61.6 | 1,875 | 1,677 | 39.9 | 10.8 |
| Crooked Inlet | 52 | 12 | 915 | 0 | 868 | 296 | 262 | 324 | 286 | 3015 | 915 | 622 | 68.0 | 1,271 | 1,211 | 48.9 | 10.5 |
| Doyle | 0 | 0 | 489 | 75 | 909 | 159 | 150 | 233 | 197 | 2212 | 500 | 430 | 86.0 | 565 | 723 | 76.1 | 3.8 |
| Dunbar | 37 | 0 | 1583 | 301 | 1340 | 344 | 398 | 514 | 469 | 4986 | 1510 | 1254 | 83.0 | 2,312 | 2,228 | 54.2 | 3.6 |
| Dunnose Head | 38 | 10 | 921 | 0 | 296 | 234 | 175 | 252 | 198 | 2124 | 750 | 460 | 61.3 | 1,030 | 1,155 | 44.7 | 15.8 |
| Fern Ridge | 14 | 0 | 737 | 0 | 609 | 0 | 0 | 208 | 190 | 1758 | 756 | 412 | 54.5 | 1,016 | 737 | 40.6 | 29.4 |
| Green Hill | 95 | 14 | 4131 | 0 | 4150 | 896 | 728 | 965 | 904 | 11883 | 3776 | 2277 | 60.3 | 5,216 | 5,027 | 43.7 | 9.4 |
| Harps | 54 | 0 | 2380 | 72 | 953 | 818 | 454 | 567 | 279 | 5577 | 1911 | 1139 | 59.6 | 2,478 | 3,270 | 46.0 | N/A |
| Lake Sulivan | 65 | 5 | 2091 | 201 | 1954 | 550 | 510 | 724 | 582 | 6682 | 2110 | 1377 | 65.3 | 3,103 | 2,842 | 44.4 | 16.2 |
| Lakelands | 70 | 0 | 1580 | 160 | 1649 | 451 | 301 | 497 | 425 | 5133 | 1301 | 922 | 70.9 | 2,060 | 2,191 | 44.8 | 5.5 |
| Leicester Creek | 32 | 0 | 850 | 0 | 1170 | 200 | 181 | 240 | 200 | 2873 | 880 | 440 | 50.0 | 1,302 | 1,050 | 33.8 | 7.6 |
| Main Point | 49 | 0 | 1403 | 50 | 1628 | 331 | 331 | 372 | 342 | 4506 | 1579 | 766 | 48.5 | 1,956 | 1,784 | 39.2 | 15.1 |
| Peaks | 23 | 0 | 1052 | 732 | 2098 | 393 | 430 | 449 | 453 | 5630 | 1114 | 939 | 84.3 | 2,314 | 2,177 | 40.6 | 8.0 |
| Philomel | 63 | 8 | 2437 | 0 | 3095 | 722 | 690 | 650 | 581 | 8246 | 2999 | 1239 | 41.3 | 3,672 | 3,159 | 33.7 | 5.5 |
| Pickthorne | 6 | 6 | 413 | 0 | 348 | 66 | 64 | 141 | 139 | 1183 | 430 | 303 | 70.5 | 504 | 479 | 60.1 | 20.3 |
| Port Edgar | 68 | 18 | 1800 | 0 | 2480 | 617 | 520 | 619 | 579 | 6701 | 1800 | 1264 | 70.2 | 2,421 | 2,417 | 52.2 | 8.1 |
| Port Howard | 412 | 106 | 15679 | 730 | 7555 | 3710 | 2659 | 5044 | 4126 | 40021 | 15299 | 10130 | 66.2 | 19,621 | 20,119 | 51.6 | 9.4 |
| Port North | 55 | 0 | 1281 | 200 | 1300 | 458 | 406 | 434 | 461 | 4595 | 1680 | 1231 | 73.3 | 2,129 | 1,939 | 57.8 | 12.4 |
| Port Stephens | 89 | 96 | 3514 | 0 | 2485 | 949 | 662 | 815 | 555 | 9165 | 3434 | 1467 | 42.7 | 4,412 | 4,463 | 33.3 | 8.8 |
| Rincon Ridge | 90 | 33 | 2413 | 0 | 2019 | 768 | 605 | 847 | 675 | 7450 | 2290 | 1615 | 70.5 | 3,285 | 3,181 | 49.2 | 2.6 |
| Rum Station | 4 | 0 | 204 | 198 | 254 | 46 | 41 | 68 | 61 | 876 | 160 | 148 | 92.5 | 489 | 448 | 30.3 | 9.7 |
| Shallow Bay | 52 | 19 | 889 | 0 | 1180 | 200 | 180 | 336 | 245 | 3101 | 1109 | 600 | 54.1 | 1,306 | 1,089 | 45.9 | 5.6 |
| Shallow Harbour | 41 | 9 | 1196 | 0 | 591 | 342 | 24 | 460 | 360 | 3023 | 1088 | 848 | 77.9 | 1,487 | 1,538 | 57.0 | 4.1 |
| Sheffield | 36 | 20 | 1302 | 0 | 736 | 327 | 298 | 376 | 344 | 3439 | 1199 | 887 | 74.0 | 1,536 | 1,629 | 57.7 | 9.9 |
| South Harbour | 0 | 0 | 0 | 1195 | 1043 | 40 | 235 | 85 | 373 | 2971 | 250 | 152 | 60.8 | 1,360 | 1,235 | 11.2 | 5.6 |
| Spring Point | 17 | 0 | 1341 | 0 | 50 | 350 | 55 | 425 | 0 | 2238 | 1200 | 849 | 70.8 | 1,485 | 1,691 | 57.2 | N/A |
| Stoney Ridge | 38 | 25 | 967 | 0 | 923 | 273 | 217 | 310 | 230 | 2983 | 900 | 560 | 62.2 | 1,217 | 1,240 | 46.0 | 12.6 |
| Teal River | 29 | 0 | 904 | 0 | 1502 | 374 | 321 | 403 | 312 | 3845 | 865 | 719 | 83.1 | 1,229 | 1,278 | 58.5 | 3.1 |
| West Lagoons | 29 | 73 | 1355 | 205 | 903 | 200 | 140 | 455 | 325 | 3685 | 1300 | 878 | 67.5 | 1,641 | 1,760 | 53.5 | 8.8 |
| Westley | 18 | 8 | 850 | 0 | 560 | 335 | 235 | 312 | 249 | 2567 | 850 | 572 | 67.3 | 1,135 | 1,185 | 50.4 | 14.2 |
| White Rock | 0 | 0 | 0 | 0 | 0 | 0 | 0 | 0 | 0 | 0 | 0 | 0 | N/A | N/A | N/A | N/A | N/A |
| TOTALS | 1,738 | 533 | 60,159 | 4,550 | 47,799 | 15,767 | 11,895 | 18,867 | 15,189 | 176,497 | 59,762 | 38,242 | 64.0 | 81,436 | 80,476 | 47.8 | 9.7 |

Note: 1 ~ Reproductive Efficiency % - lambs born as % of all ewes over 18 months of age at time of mating
2 ~ Estimated overall sheep death rate % = unexplained sheep population change 2014 to 2015 = assumed death rate
3 ~ Total sheep on farm does not include lambs marked

| WEST | WOOL CLIP (kg's) | SHEEP SHORN | | | Average Fleece Weight (kgs) | Average Greasy wool (kgs) per ha |
|-------------------|------------------|---------------|----------------|----------------|-----------------------------|----------------------------------|
| | | HOGGETS | OTHERS | TOTAL | | |
| FARM NAME | | | | | | |
| Albemarle Station | 19,478 | 594 | 4703 | 5297 | 3.68 | 1.20 |
| Bold Cove | 16,340 | 812 | 3777 | 4589 | 3.56 | 1.68 |
| Boundary | 1,300 | 10 | 344 | 354 | 3.67 | 2.66 |
| Coast Ridge | 14,072 | 742 | 2833 | 3575 | 3.94 | 1.12 |
| Crooked Inlet | 10,476 | 564 | 2454 | 3018 | 3.47 | 1.83 |
| Doyle | 7,891 | 309 | 1655 | 1964 | 4.02 | 1.23 |
| Dunbar | 15,833 | 804 | 3745 | 4549 | 3.48 | 1.23 |
| Dunnose Head | 7,075 | 409 | 1547 | 1956 | 3.62 | 1.25 |
| Fern Ridge | 7,933 | 509 | 1809 | 2318 | 3.42 | 1.76 |
| Green Hill | 40,290 | 1648 | 9230 | 10878 | 3.70 | 1.00 |
| Harps | 17,476 | 756 | 3600 | 4356 | 4.01 | 1.23 |
| Lake Sullivan | 25,418 | 1071 | 5341 | 6412 | 3.96 | 2.19 |
| Lakelands | 20,000 | 637 | 4258 | 4895 | 4.09 | 2.21 |
| Leicester Creek | 9,137 | 381 | 2417 | 2798 | 3.27 | 0.58 |
| Main Point | 17,921 | 693 | 3584 | 4277 | 4.19 | 2.58 |
| Peaks | 22,243 | 678 | 4639 | 5317 | 4.18 | 2.56 |
| Philomel | 31,126 | 1412 | 6689 | 8101 | 3.84 | 2.14 |
| Pickthorne | 4,560 | 134 | 866 | 1000 | 4.56 | 0.95 |
| Port Edgar | 22,581 | 1155 | 4679 | 5834 | 3.87 | 1.42 |
| Port Howard | 136,635 | 6997 | 28849 | 35846 | 3.81 | 1.50 |
| Port North | 17,760 | 864 | 3495 | 4359 | 4.07 | 2.73 |
| Port Stephens | 29,927 | 1695 | 6883 | 8578 | 3.49 | 1.30 |
| Rincon Ridge | 28,073 | 1398 | 5694 | 7092 | 3.96 | 2.14 |
| Rum Station | 3,089 | 91 | 571 | 662 | 4.67 | 1.03 |
| Shallow Bay | 11,500 | 421 | 2579 | 3000 | 3.83 | 2.29 |
| Shallow Harbour | 11,721 | 709 | 2229 | 2938 | 3.99 | 1.45 |
| Sheffield | 11,578 | 685 | 2632 | 3317 | 3.49 | 2.15 |
| South Harbour | 11,590 | 275 | 2602 | 2877 | 4.03 | 1.65 |
| Spring Point | 8,364 | 409 | 1575 | 1984 | 4.22 | 1.09 |
| Stoney Ridge | 9,696 | 493 | 1987 | 2480 | 3.91 | 0.51 |
| Teal River | 14,186 | 705 | 2791 | 3496 | 4.06 | 2.27 |
| West Lagoons | 9,708 | 313 | 2789 | 3102 | 3.13 | 1.39 |
| Westley | 10,069 | 608 | 1815 | 2423 | 4.16 | 1.51 |
| White Rock | N/A | N/A | N/A | N/A | N/A | N/A |
| TOTALS | 625,046 | 28,981 | 134,661 | 163,642 | 3.82 | 1.46 |

Note: Wool Clip for Spring Point included Newans Station

| STOCK MOVEMENTS (DISPOSAL AND ACQUISITION) | | | | | | | | | | | | |
|--|---------------|---------------|----------------|------------------------|------------|------------|-----------------|----------------------|----------|----------|---------------|--|
| SHEEP TO THE ABATTOIR | OTHERS | TOTAL | SHEEP ACQUIRED | CATTLE TO THE ABATTOIR | OTHERS | TOTAL | CATTLE ACQUIRED | PIGS TO THE ABATTOIR | OTHERS | TOTAL | PIGS ACQUIRED | |
| 0 | 267 | 267 | 112 | 0 | 1 | 1 | 14 | 0 | 0 | 0 | 0 | |
| 345 | 147 | 492 | 0 | 3 | 1 | 4 | 0 | 0 | 0 | 0 | 0 | |
| 0 | 190 | 190 | 0 | 0 | 0 | 0 | 0 | 0 | 0 | 0 | 0 | |
| 299 | 300 | 599 | 0 | 12 | 1 | 13 | 0 | 0 | 2 | 2 | 0 | |
| 260 | 60 | 320 | 0 | 16 | 17 | 33 | 0 | 0 | 0 | 0 | 0 | |
| 106 | 59 | 165 | 0 | 0 | 0 | 0 | 0 | 0 | 0 | 0 | 0 | |
| 578 | 273 | 851 | 18 | 0 | 0 | 0 | 0 | 0 | 0 | 0 | 0 | |
| 180 | 0 | 180 | 0 | 0 | 0 | 0 | 0 | 0 | 0 | 0 | 0 | |
| 186 | 213 | 399 | 0 | 10 | 0 | 10 | 16 | 0 | 0 | 0 | 0 | |
| 455 | 835 | 1290 | 18 | 0 | 11 | 11 | 0 | 0 | 0 | 0 | 0 | |
| 786 | 83 | 869 | 486 | 0 | 0 | 0 | 0 | 0 | 0 | 0 | 0 | |
| 230 | 948 | 1178 | 666 | 0 | 0 | 0 | 0 | 0 | 0 | 0 | 0 | |
| 0 | 211 | 211 | 0 | 0 | 0 | 0 | 0 | 0 | 0 | 0 | 0 | |
| 35 | 360 | 395 | 0 | 3 | 9 | 12 | 0 | 0 | 0 | 0 | 0 | |
| 0 | 130 | 130 | 0 | 0 | 0 | 0 | 0 | 0 | 0 | 0 | 0 | |
| 331 | 262 | 593 | 278 | 24 | 9 | 33 | 0 | 0 | 0 | 0 | 0 | |
| 0 | 625 | 625 | 0 | 0 | 0 | 0 | 0 | 0 | 0 | 0 | 0 | |
| 0 | 20 | 20 | 0 | 0 | 0 | 0 | 0 | 0 | 0 | 0 | 0 | |
| 246 | 262 | 508 | 166 | 0 | 0 | 0 | 0 | 0 | 0 | 0 | 0 | |
| 3617 | 1977 | 5594 | 228 | 40 | 39 | 79 | 3 | 0 | 0 | 0 | 2 | |
| 893 | 0 | 893 | 0 | 0 | 6 | 6 | 0 | 0 | 1 | 1 | 0 | |
| 460 | 372 | 832 | 3 | 12 | 12 | 24 | 0 | 0 | 0 | 0 | 0 | |
| 159 | 966 | 1125 | 15 | 0 | 0 | 0 | 0 | 0 | 0 | 0 | 0 | |
| 0 | 64 | 64 | 0 | 0 | 0 | 0 | 0 | 0 | 0 | 0 | 0 | |
| 0 | 352 | 352 | 0 | 0 | 0 | 0 | 0 | 0 | 0 | 0 | 0 | |
| 513 | 335 | 848 | 0 | 16 | 1 | 17 | 0 | 0 | 2 | 2 | 2 | |
| 292 | 248 | 540 | 5 | 0 | 2 | 2 | 0 | 0 | 0 | 0 | 0 | |
| 244 | 171 | 415 | 357 | 0 | 29 | 29 | 0 | 0 | 0 | 0 | 0 | |
| 253 | 494 | 747 | 178 | 0 | 15 | 15 | 17 | 0 | 0 | 0 | 0 | |
| 0 | 67 | 67 | 10 | 0 | 7 | 7 | 0 | 0 | 0 | 0 | 0 | |
| 136 | 296 | 432 | 0 | 0 | 2 | 2 | 0 | 0 | 0 | 0 | 0 | |
| 0 | 91 | 91 | 33 | 0 | 0 | 0 | 0 | 0 | 0 | 0 | 0 | |
| 34 | 231 | 265 | 0 | 0 | 0 | 0 | 0 | 0 | 0 | 0 | 0 | |
| 0 | 0 | 0 | 0 | 26 | 1 | 27 | 0 | 0 | 0 | 0 | 0 | |
| 10,638 | 10,909 | 21,547 | 2,573 | 162 | 163 | 325 | 50 | 0 | 5 | 5 | 4 | |

Note: 'Others' column included animals sold for breeding, culls/dogs meat and farm kill

| ISLANDS | FARM NAME | OWNER | EAR MARK | HECTARES | | | FARM POPULATION | DOGS | HORSES | POULTRY |
|---------|----------------------|--------------------|--------------------|---------------|--|---------------|-----------------|-----------|-----------|------------|
| | | | | TOTAL FARM | PERENNIAL PASTURE sown in last 12 months | ANNUAL FORAGE | | | | |
| | Beaver | S Poncet | Plain | 3,907 | 0 | 0 | 4 | 0 | 0 | 0 |
| | Bleaker | M & P Rendell | Plain | 2,195 | 0 | 0 | 4 | 0 | 0 | 16 |
| | Carcass | R McGill | Fore Bayonet | 1,720 | 0 | 0 | 2 | 0 | 0 | 0 |
| | George Islands Group | C & L May | Plain | 9,126 | 0 | 0 | 4 | 4 | 8 | 15 |
| | Golding | L Hirtle | End Fork | 3,445 | 0 | 0 | 0 | 0 | 0 | 0 |
| | Great & Swan | R & N Poole | End Double Swallow | 10,000 | 0 | 0 | 0 | 0 | 0 | 0 |
| | Lively | S & C Poole | Fore Halfpenny | 7,689 | 0 | 0 | 2 | 0 | 0 | 0 |
| | Pebble | Dean Brothers | Back Bayonet | 10,490 | 0 | 0 | 4 | 5 | 14 | 23 |
| | Saunders | D Pole-Evans | Fore Fork | 12,500 | 0 | 8 | 4 | 22 | 26 | 233 |
| | Weddell | Weddell Island Ltd | End Fork | 25,589 | 0 | 0 | 0 | 0 | 4 | 0 |
| | West Point | R Napier | Back Square | 1,400 | 0 | 0 | 2 | 0 | 0 | 0 |
| | | | TOTALS | 88,061 | 0 | 8 | 26 | 31 | 52 | 287 |

| SUMMARY | FLEECE WEIGHT RANGE | TOTAL HECTARES | TOTAL PERENNIAL PASTURE sown in last 12 months | TOTAL ANNUAL FORAGE | TOTAL FARM POPULATION | TOTAL DOGS | TOTAL HORSES | TOTAL POULTRY |
|---------------|---------------------|------------------|--|---------------------|-----------------------|------------|--------------|---------------|
| EAST FALKLAND | 1.74 - 6.04 | 600,772 | 86.6 | 466 | 150 | 247 | 264 | 1,016 |
| WEST FALKLAND | 2.48 - 4.56 | 427,097 | 111.5 | 120 | 107 | 134 | 157 | 796 |
| ISLANDS | 3.91 - 5.84 | 88,061 | 0.0 | 8 | 26 | 31 | 52 | 287 |
| TOTALS | 2.71 - 5.48 | 1,115,930 | 198.1 | 594 | 283 | 412 | 473 | 2,099 |

| ISLANDS | CATTLE | | | | | | | | Sales & Disposals (excluding culls) | Beef utilised % | CALF MARKING | | | | PIGS | |
|---------|----------------------|-------------|------------|---------------|------------|------------|--------------|-------------|-------------------------------------|-----------------|------------------------------------|------------|---------------|----------------|-------------|---------------------------|
| | FARM NAME | DAIRY BULLS | DAIRY COWS | DAIRY HEIFERS | BEEF BULLS | BEEF COWS | BEEF HEIFERS | BEEF STEERS | | | TOTAL CATTLE ON FARM AT 31.05.2015 | COWS MATED | CALVES MARKED | Calf Marking % | | Reproductive Efficiency % |
| | Beaver | 0 | 0 | 0 | 0 | 0 | 0 | 0 | 0 | N/A | N/A | 0 | 0 | N/A | N/A | 0 |
| | Bleaker | 0 | 0 | 0 | 0 | 20 | 17 | 1 | 38 | 16 | 29.6 | 28 | 17 | 60.7 | 45.9 | 0 |
| | Carcass | 2 | 8 | 3 | 0 | 0 | 0 | 10 | 36 | 9 | 20.0 | 8 | 6 | 75.0 | 54.5 | 0 |
| | George Islands Group | 0 | 0 | 0 | 1 | 27 | 0 | 13 | 41 | 8 | 16.3 | 27 | 21 | 77.8 | 77.8 | 0 |
| | Golding | 0 | 0 | 0 | 0 | 0 | 0 | 0 | 0 | N/A | N/A | 0 | 0 | N/A | N/A | 0 |
| | Great & Swan | 0 | 0 | 0 | 0 | 0 | 0 | 0 | 0 | N/A | N/A | 0 | 0 | N/A | N/A | 0 |
| | Lively | 0 | 0 | 0 | 0 | 0 | 0 | 0 | 0 | N/A | N/A | 0 | 0 | N/A | N/A | 0 |
| | Pebble | 0 | 0 | 0 | 1 | 22 | 25 | 10 | 58 | 1 | 1.7 | 31 | 25 | 80.6 | 53.2 | 0 |
| | Saunders | 1 | 0 | 0 | 10 | 97 | 74 | 11 | 194 | 45 | 18.8 | 86 | 57 | 66.3 | 33.3 | 2 |
| | Weddell | 0 | 0 | 0 | 0 | 15 | 3 | 1 | 19 | 1 | 5.0 | 5 | 5 | 100.0 | 27.8 | 0 |
| | West Point | 1 | 6 | 0 | 0 | 0 | 0 | 14 | 28 | 4 | 12.5 | 6 | 6 | 100.0 | 100.0 | 0 |
| | TOTALS | 4 | 14 | 3 | 12 | 181 | 119 | 60 | 393 | 84 | 17.6 | 191 | 137 | 71.7 | 70.3 | 2 |

Note: Total cattle on farm does not include calves marked

| SUMMARY | TOTAL DAIRY BULLS | TOTAL DAIRY COWS | DAIRY HEIFERS | TOTAL BEEF BULLS | TOTAL BEEF COWS | BEEF HEIFERS | BEEF STEERS | TOTAL CATTLE ON FARMS AT 31.05.2015 | Sales & Disposals (excluding culls) | Beef utilised % | TOTAL COWS MATED | TOTAL CALVES MARKED | Average Calf Marking % | Average Reproductive Efficiency % | TOTAL PIGS ON FARMS AT 31.05.2015 |
|---------------|-------------------|------------------|---------------|------------------|-----------------|--------------|-------------|-------------------------------------|-------------------------------------|-----------------|------------------|---------------------|------------------------|-----------------------------------|-----------------------------------|
| EAST FALKLAND | 2 | 129 | 51 | 47 | 864 | 465 | 450 | 2,008 | 610 | 23.3 | 788 | 528 | 67.0 | 35.0 | 60 |
| WEST FALKLAND | 3 | 60 | 9 | 19 | 399 | 291 | 240 | 1,021 | 310 | 23.3 | 374 | 264 | 70.6 | 57.5 | 5 |
| ISLANDS | 4 | 14 | 3 | 12 | 181 | 119 | 60 | 393 | 84 | 17.6 | 191 | 137 | 71.7 | 70.3 | 2 |
| TOTALS | 9 | 203 | 63 | 78 | 1,444 | 875 | 750 | 3,422 | 1,004 | 22.7 | 1,353 | 929 | 68.7 | 42.9 | 67 |

| ISLANDS | RAMS | | MATURE EWES | | MATURE WETHERS | SHEARLINGS | | HOGGETS | | TOTAL SHEEP ON FARM AT 31.05.2015 | LAMB MARKING | | | Ewes over 18 months 2014 | Ewes over 18 months 2015 | Reproductive Efficiency % | Estimated Overall Sheep Death Rate % |
|----------------------|------------|-----------|---------------|--------------|----------------|--------------|--------------|--------------|--------------|-----------------------------------|--------------------|--------------|----------------|--------------------------|--------------------------|---------------------------|--------------------------------------|
| | MATURE | HOGGETS | BREEDING | NOT BREEDING | | EWES | WETHERS | EWES | WETHERS | | EWES MATED IN 2014 | LAMBS MARKED | Lamb Marking % | | | | |
| Beaver | 5 | 0 | 94 | 0 | 5 | 36 | 32 | 30 | 30 | 232 | 100 | 106 | 106.0 | 100 | 130 | 106.0 | 23.2 |
| Bleaker | 16 | 0 | 522 | 7 | 4 | 35 | 0 | 215 | 209 | 1008 | 563 | 424 | 75.3 | 643 | 564 | 65.9 | 2.8 |
| Carcass | 6 | 0 | 72 | 140 | 63 | 0 | 0 | 0 | 0 | 281 | 85 | 82 | 96.5 | 207 | 212 | 39.6 | 15.4 |
| George Islands Group | 83 | 0 | 2860 | 0 | 0 | 613 | 0 | 1140 | 678 | 5374 | 3280 | 2617 | 79.8 | 3,726 | 3,473 | 70.2 | 8.9 |
| Golding | 11 | 21 | 363 | 28 | 0 | 30 | 0 | 189 | 157 | 799 | 392 | 376 | 95.9 | 425 | 421 | 88.5 | 11.3 |
| Great & Swan | 8 | 0 | 530 | 0 | 14 | 0 | 112 | 17 | 12 | 693 | 0 | 29 | N/A | 472 | 530 | 6.1 | 8.6 |
| Lively | 43 | 0 | 1118 | 0 | 702 | 366 | 234 | 471 | 415 | 3349 | 1118 | 886 | 79.2 | 1,396 | 1,484 | 63.5 | 8.2 |
| Pebble | 86 | 12 | 2497 | 269 | 1350 | 802 | 740 | 960 | 800 | 7516 | 2995 | 1772 | 59.2 | 4,081 | 3,568 | 43.4 | 10.8 |
| Saunders | 110 | 12 | 2352 | 0 | 1013 | 514 | 397 | 664 | 589 | 5651 | 2262 | 1561 | 69.0 | 2,806 | 2,866 | 55.6 | 9.8 |
| Weddell | 4 | 3 | 342 | 0 | 146 | 0 | 7 | 37 | 6 | 545 | 342 | 46 | 13.5 | 313 | 342 | 14.7 | N/A |
| West Point | 0 | 0 | 375 | 0 | 400 | 0 | 0 | 0 | 0 | 775 | 0 | 0 | N/A | 556 | 375 | N/A | 3.1 |
| TOTALS | 372 | 48 | 11,125 | 444 | 3,697 | 2,396 | 1,522 | 3,723 | 2,896 | 26,223 | 11,137 | 7,899 | 70.9 | 14,725 | 13,965 | 53.6 | 9.2 |

Note: 1 ~ Reproductive Efficiency % - lambs born as % of all ewes over 18 months of age at time of mating
2 ~ Estimated overall sheep death rate % = unexplained sheep population change 2014 to 2015 = assumed death rate
3 ~ Total sheep on farm does not include lambs marked

| SUMMARY | TOTAL MATURE RAMS | TOTAL RAM HOGGETS | TOTAL BREEDING EWES | TOTAL EWES (NOT BREEDING) | TOTAL MATURE WETHERS | TOTAL SHEARLING EWES | TOTAL SHEARLING WETHERS | TOTAL EWE HOGGETS | TOTAL WETHER HOGGETS | TOTAL SHEEP ON FARMS AT 31.05.2015 | TOTAL EWES MATED IN 2014 | TOTAL LAMBS MARKED | Average Lamb Marking % | Ewes over 18 months 2014 | Ewes over 18 months 2015 | Average Reproductive Efficiency % | Average Overall Sheep Death Rate % |
|---------------|-------------------|-------------------|---------------------|---------------------------|----------------------|----------------------|-------------------------|-------------------|----------------------|------------------------------------|--------------------------|--------------------|------------------------|--------------------------|--------------------------|-----------------------------------|------------------------------------|
| EAST FALKLAND | 3,448 | 1,228 | 116,380 | 12,145 | 41,263 | 18,764 | 16,289 | 37,711 | 32,083 | 279,311 | 116,668 | 80,147 | 68.7 | 154,371 | 147,246 | 48.4 | 10.9 |
| WEST FALKLAND | 1,738 | 533 | 60,159 | 4,550 | 47,799 | 15,767 | 11,895 | 18,867 | 15,189 | 176,497 | 59,762 | 38,242 | 64.0 | 81,436 | 80,476 | 47.8 | 9.7 |
| ISLANDS | 372 | 48 | 11,125 | 444 | 3,697 | 2,396 | 1,522 | 3,723 | 2,896 | 26,223 | 11,137 | 7,899 | 70.9 | 14,725 | 13,965 | 53.6 | 9.2 |
| TOTALS | 5,558 | 1,809 | 187,664 | 17,139 | 92,759 | 36,927 | 29,706 | 60,301 | 50,168 | 482,031 | 187,567 | 126,288 | 67.3 | 250,532 | 241,687 | 50.4 | 10.4 |

| ISLANDS | | SHEEP SHORN | | | Average Fleece Weight (kgs) | Average Greasy wool (kgs) per ha |
|----------------------|------------------|--------------|---------------|---------------|-----------------------------|----------------------------------|
| FARM NAME | WOOL CLIP (kg's) | HOGGETS | OTHERS | TOTAL | | |
| Beaver | 1,300 | 60 | 180 | 240 | 5.42 | 0.33 |
| Bleaker | 3,671 | 265 | 618 | 883 | 4.16 | 1.67 |
| Carcass | 2,135 | 0 | 277 | 277 | 7.71 | 1.24 |
| George Islands Group | 22,576 | 1429 | 3514 | 4943 | 4.57 | 2.47 |
| Golding | 2,521 | 365 | 400 | 765 | 3.30 | 0.73 |
| Great & Swan | 3,050 | 220 | 457 | 677 | 4.51 | 0.31 |
| Lively | 11,514 | 580 | 2267 | 2847 | 4.04 | 1.50 |
| Pebble | 28,822 | 1542 | 5352 | 6894 | 4.18 | 2.75 |
| Saunders | 20,505 | 919 | 4265 | 5184 | 3.96 | 1.64 |
| Weddell | 2,297 | 37 | 471 | 508 | 4.52 | 0.09 |
| West Point | 4,524 | 0 | 775 | 775 | 5.84 | 3.23 |
| TOTALS | 102,915 | 5,417 | 18,576 | 23,993 | 4.29 | 1.17 |

| STOCK MOVEMENTS (DISPOSAL AND ACQUISITION) | | | | | | | | | | | | |
|--|--------------|--------------|----------------|------------------------|-----------|-----------|-----------------|----------------------|----------|----------|---------------|--|
| SHEEP TO THE ABATTOIR | OTHERS | TOTAL | SHEEP ACQUIRED | CATTLE TO THE ABATTOIR | OTHERS | TOTAL | CATTLE ACQUIRED | PIGS TO THE ABATTOIR | OTHERS | TOTAL | PIGS ACQUIRED | |
| 0 | 33 | 33 | 0 | 0 | 0 | 0 | 0 | 0 | 0 | 0 | 0 | |
| 301 | 38 | 339 | 0 | 12 | 4 | 16 | 0 | 0 | 0 | 0 | 0 | |
| 0 | 46 | 46 | 4 | 0 | 9 | 9 | 2 | 0 | 0 | 0 | 0 | |
| 1903 | 190 | 2093 | 9 | 0 | 8 | 8 | 0 | 0 | 0 | 0 | 0 | |
| 0 | 278 | 278 | 0 | 0 | 0 | 0 | 0 | 0 | 0 | 0 | 0 | |
| 0 | 15 | 15 | 2 | 0 | 0 | 0 | 0 | 0 | 0 | 0 | 0 | |
| 0 | 404 | 404 | 0 | 0 | 0 | 0 | 0 | 0 | 0 | 0 | 0 | |
| 1178 | 679 | 1857 | 0 | 0 | 4 | 4 | 1 | 0 | 0 | 0 | 0 | |
| 464 | 364 | 828 | 0 | 7 | 38 | 45 | 0 | 0 | 3 | 3 | 2 | |
| 0 | 79 | 79 | 0 | 0 | 1 | 1 | 0 | 0 | 0 | 0 | 0 | |
| 0 | 0 | 0 | 0 | 0 | 4 | 4 | 0 | 0 | 0 | 0 | 0 | |
| 3,846 | 2,126 | 5,972 | 15 | 19 | 68 | 87 | 3 | 0 | 3 | 3 | 2 | |

Note: 'Others' column includes animals sold for breeding, culls/dogsmeat and farm kills

| SUMMARY | TOTAL WOOL CLIP (kg's) | TOTAL HOGGETS SHORN | TOTAL OTHERS SHORN | TOTAL SHEEP SHORN | Average Fleece Weight (kgs) | Average Greasy wool (kgs) per ha |
|---------------|------------------------|---------------------|--------------------|-------------------|-----------------------------|----------------------------------|
| EAST FALKLAND | 975,528 | 60,095 | 203,504 | 263,599 | 3.70 | 1.62 |
| WEST FALKLAND | 625,046 | 28,981 | 134,661 | 163,642 | 3.82 | 1.46 |
| ISLANDS | 102,915 | 5,417 | 18,576 | 23,993 | 4.29 | 1.17 |
| TOTALS | 1,703,489 | 94,493 | 356,741 | 451,234 | 3.78 | 1.53 |

| TOTAL SHEEP TO THE ABATTOIR | TOTAL OTHERS | TOTAL SHEEP DISPOSED OF | TOTAL SHEEP ACQUIRED | TOTAL CATTLE TO THE ABATTOIR | TOTAL OTHERS | TOTAL CATTLE DISPOSED OF | TOTAL CATTLE ACQUIRED | TOTAL PIGS TO THE ABATTOIR | TOTAL OTHERS | TOTAL PIGS DISPOSED OF | TOTAL PIGS ACQUIRED |
|-----------------------------|---------------|-------------------------|----------------------|------------------------------|--------------|--------------------------|-----------------------|----------------------------|--------------|------------------------|---------------------|
| 35,331 | 18,971 | 54,302 | 6,878 | 348 | 262 | 610 | 125 | 132 | 52 | 184 | 7 |
| 10,638 | 10,909 | 21,547 | 2,573 | 162 | 163 | 325 | 50 | 0 | 5 | 5 | 4 |
| 3,846 | 2,126 | 5,972 | 15 | 19 | 68 | 87 | 3 | 0 | 3 | 3 | 2 |
| 49,815 | 32,006 | 81,821 | 9,466 | 529 | 493 | 1,022 | 178 | 132 | 60 | 192 | 13 |